# 50 Years Ago HURRICANE DONNA

Rusty Pfost (former Meteorologist-in-Charge at WFO Miami)

September 2010

#### 1960

- Dwight D. Eisenhower is President
- Cold War
- LeRoy Collins is Governor
- US sends 3500 soldiers to Vietnam
- Soviet missile shoots down U2
- Castro nationalizes US interests in Cuba
- "The Flintstones" premiers
- Tiros I weather satellite
- Kennedy/Johnson elected

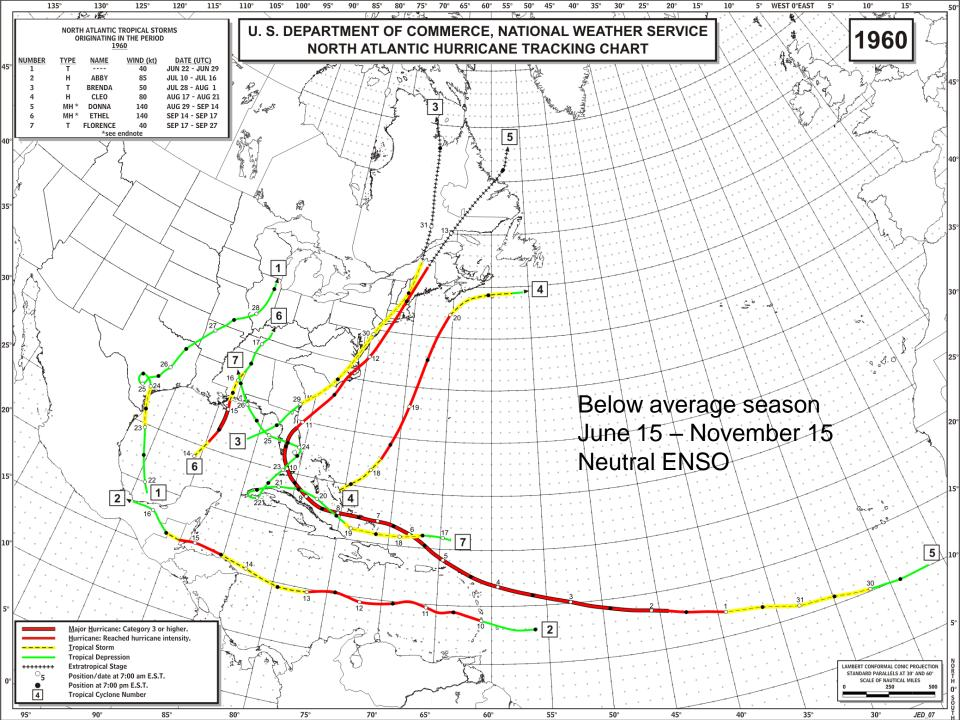


#### Weather Bureau in 1960

- WBAS at the airport
  - W.L. "Tommy" Thompson is CAM
- WBO/NHC at the Aviation Bldg
  - Gordon Dunn is MIC
- WSR-57 installed in 1959







#### Hurricane Donna

- August 29 September 17
- Record for maintaining major hurricane (Cat 3) status
  - 9 days, September 2-11
- Briefly category 5 on September 4 over Atlantic Ocean
- Direct hits
  - Florida Keys, FL (Marathon, Vaca Key) category 4
  - Fort Myers/Naples, FL category 4
  - Cape Hatteras, NC
  - Long Island, NY and New England

## Tropical disturbance Aug 28-29

French airliner crashed in a "blinding rainstorm" on Aug. 29 attempting to land at Dakar, Senegal

55 passengers and crew of 8 all killed

On Aug. 30, an Air Force plane reported a tropical disturbance near the Cape Verde Islands

No satellite pictures because Tiros I ceased operations in mid June 1960, electrical failure

#### 63 Killed In Crash Of French Airliner

DAKAR, Senegal (UPI) - An Air France Super Constellation circling for a third attempt to land at Dakar Airport in a blinding rainstorm crashed into the Atlantic today, apparently killing all 63 persons aboard.

The plane had 55 passengers and eight crew members aboard on a scheduled flight from Paris to Dakar, Monrovia, Liberia, and Abidjan, Ivory Coast.

Three helicopters two French Navy seaplanes, a dispatch boot and several freighters took part in the search for survivors or

#### BOATS EMPTY

Dinghies spotted near the place where the plane lay on a sandy bottom in 60 feet of water turned out to be empty. They apparently were released automatically when the plane hit the water as it was turning to make the third attempt to land.

Rescue officials said the condition of the bodies made it appear that the plane exploded when it hit the water.

The Singer Sewing Machine Co. said one of the passengers was James McKinnon, a Singer sales executive. A Canadian, McKinnon | Wallands and American had offices in New York City, and resided at Riverside, Conn.

#### OTHER YANKS

An American official at Dakar said earlier that, so far as information then available was concerned, no Americans were aboard.

The plane's pilot was Lucien Boirre, a veteran of 20,000 flying

It was the third accident in four years on the Paris-Abidian route. On Sept. 25, 1949, a DC-7 belonging to the French TAI Line



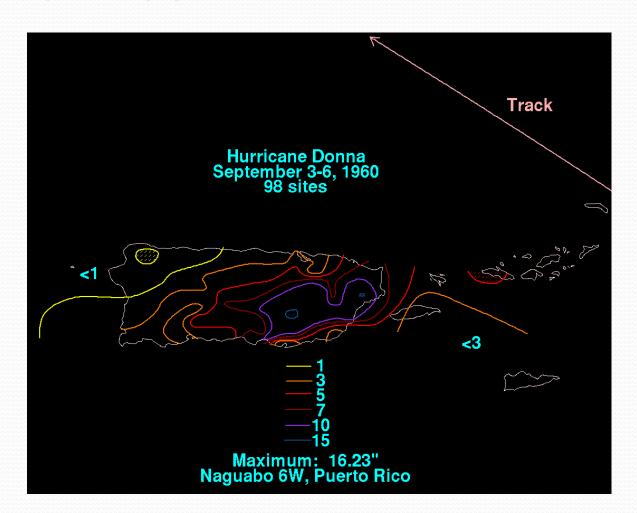
The S

LONDON (AP) - Lovely Veronica Wise Iay in her strange dark world for the 828th day today, unaware that her romance had come to a tragic end.

#### First advisory – Sep 2

- Located by Navy reconnaissance invest flight
- First advisory 6 PM AST Sep 2 by Hurricane Warning Center, San Juan, PR
- 12 noon AST Sep 3 Hurricane Watch for Leeward Islands
- 6 PM AST Sep 3 Hurricane Warning for Leeward Islands, Hurricane Watch for Puerto Rico
- 6 AM AST Sep 4 Hurricane Warning for Puerto Rico and Virgin Islands
- 9 AM and 12 Noon AST Sep 5 Hurricane Warnings changed to Gale Warnings for PR and VI

#### Torrential rains, floods in Puerto Rico



#### Donna's effect on the islands

- Category 5 storm for a short time on Sep 4
- St. Maarten reported 120 mph sustained wind
- St. Maarten 7 dead, extensive damage, 25% homeless
- Anguilla 1 dead
- Virgin Islands 7 dead
- Puerto Rico over 10 inches of rain produced flash floods, killing 107 people
- By noon on Sep 5, apparent that the center of Donna will miss Puerto Rico to the north

#### Watches and warnings

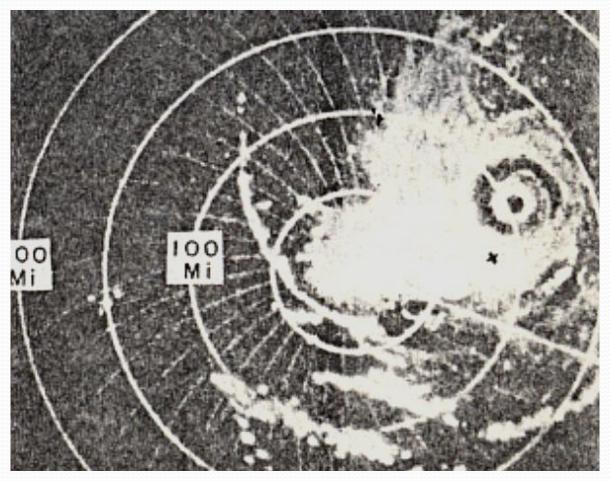
- 5 AM EST, Sep 7 (70 mi north of Grand Turc)
   Interests on Turks and Caicos Islands and Mayaguana
   Island advised to prepare for hurricane force winds immediately
- 130 PM EST, Sep 7 (short distance south of Mayaguana Isl) HURRICANE WATCH issued for Florida from Melbourne to Key West
- 8 PM EST, Sep 7 (midway between Mayaguana and Crooked Islands, Bahamas)

#### Donna moves through Bahamas

- 20 inches of rainfall at North Caicos
- Hurricane force for 13 hours at Mayaguana
- Eye passed across Crooked Island
- 150 mph wind gust at Ragged Island, anemometer blew away



# Double eyewall structure, SE Bahamas



400 PM EST Sep 6 1960, aircraft radar 10 mi S Turks Isl.

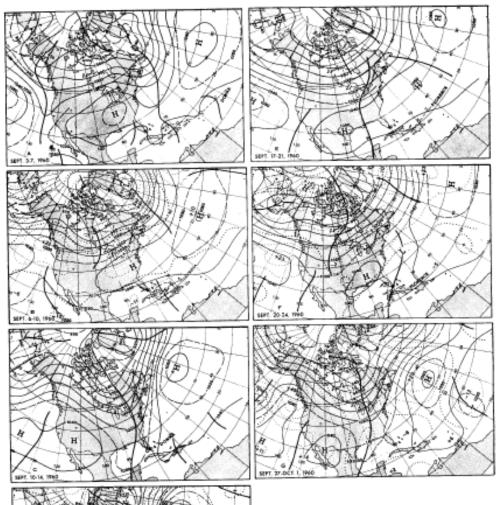
#### Mayaguana devastation




TOWN CRUSHED—This aerial view of Abraham's Bay, Mayaguana, in the Bahamas, shows how the small town was laid waste by the 150-

mile-an-hour winds of Hurricane Donna.

(AP Wirephoto)

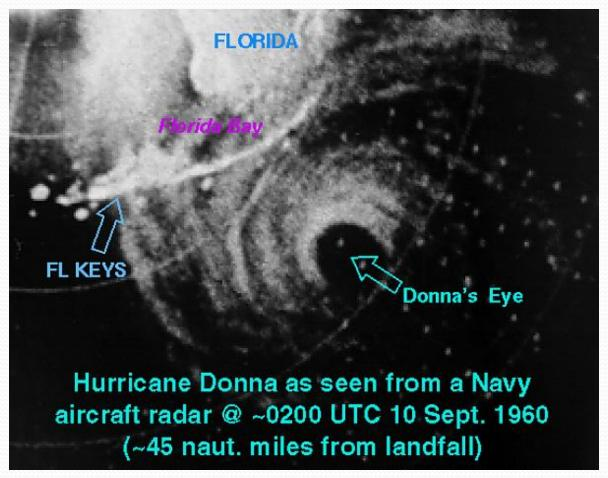




#### Hurricane Warning for Florida

- 11 AM EST, Sep 8 (20 mi W of Ragged Island)
   Hurricane Warning for Florida Keys from Key Largo to
   Dry Tortugas, Hurricane Watch Melbourne to Fort
   Myers
- 8 AM EST, Sep 9 term EMERGENCY inserted
- 11 AM EST, Sep 9 (154 mi SSE of Miami) Hurricane Warning extended, Fort Lauderdale to Punta Gorda, Hurricane Watch Melbourne to Cedar Keys
- 5 PM EST, Sep 9 Carysfort Reef Light 90 mph, Miami 55 mph
- 11 PM EST, Sep 9 (35 mi E of middle keys) Hurricane Warning extended, Melbourne to Clearwater including Lake Okeechobee

#### Donna approaching Fla Keys




900 PM EST Sep 10 1960, aircraft radar

#### Devastation in the Keys

- 1 AM EST, Sep 10 135 mph wind at Tavernier
- 3 AM EST, Sep 10 eye moving onto Long Key
- 5 AM EST, Sep 10 eye over Cape Sable, Hurricane Warning extended Daytona Beach to Cedar Keys
- 7 AM EST, Sep 10 about 25 mi south of Everglades City
- 9 AM EST, Sep 10 97 mph gust at MIA
- 1 PM EST, Sep 10 near Naples
- 3 PM EST, Sep 10 near Fort Myers
- 7 PM EST, Sep 10 30 mi east of Sarasota

#### Donna in extreme SE Gulf



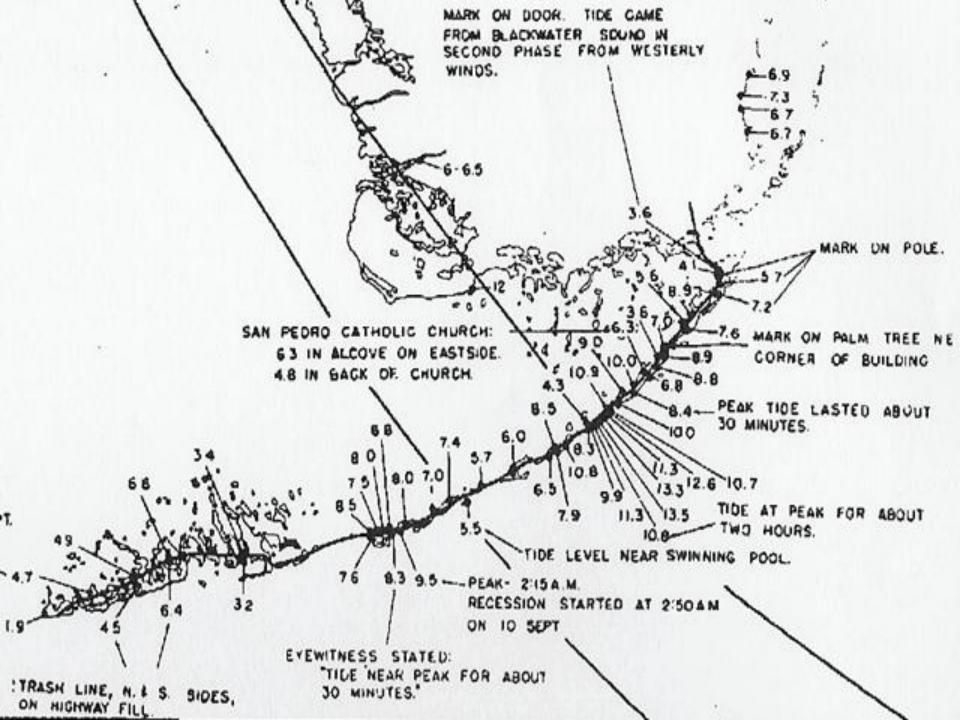
730 AM EST Sep 10 1960, Miami radar

#### Islamorada, Sep 10, 1960



#### Marathon



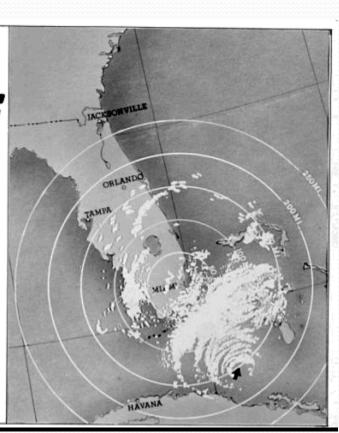


#### Donna radar animation

EYE (→) OF

#### HURRICANE "DONNA"

10am EST SEPT. 9th



### Donna track

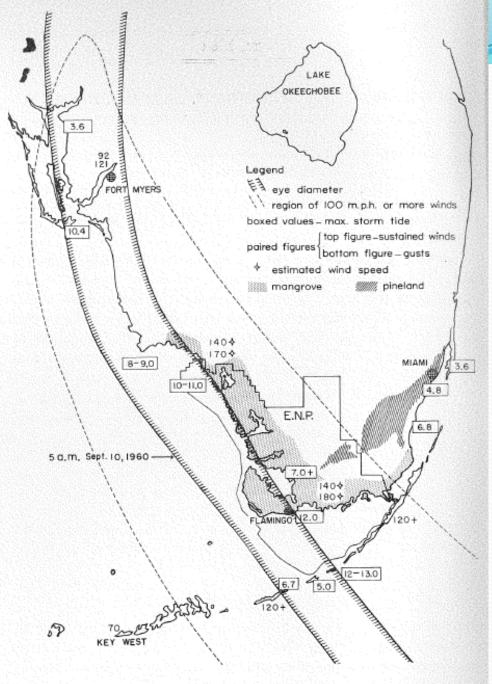
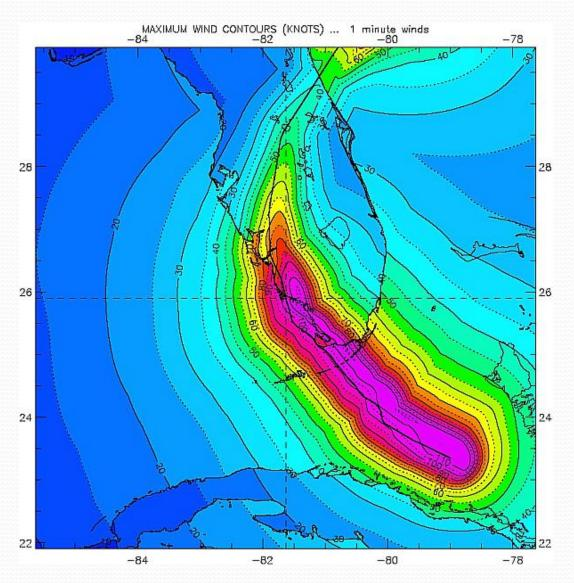


Figure 1. Track of Hurricane Donna in Southern Florida.

#### Wind swath of Donna



#### Everglades damage

- Pineland and mangrove forests sustained extensive damage
  - Labor Day Hurricane 1935
  - Hurricane Donna 1960
  - [Hurricane Andrew 1992]



Figure 2. Remnants of the "Black Forest" trees that survived the 1935 storm and second growth understory, 20-25 years of age, recently destroyed by Donna. Flamingo, Monroe County.



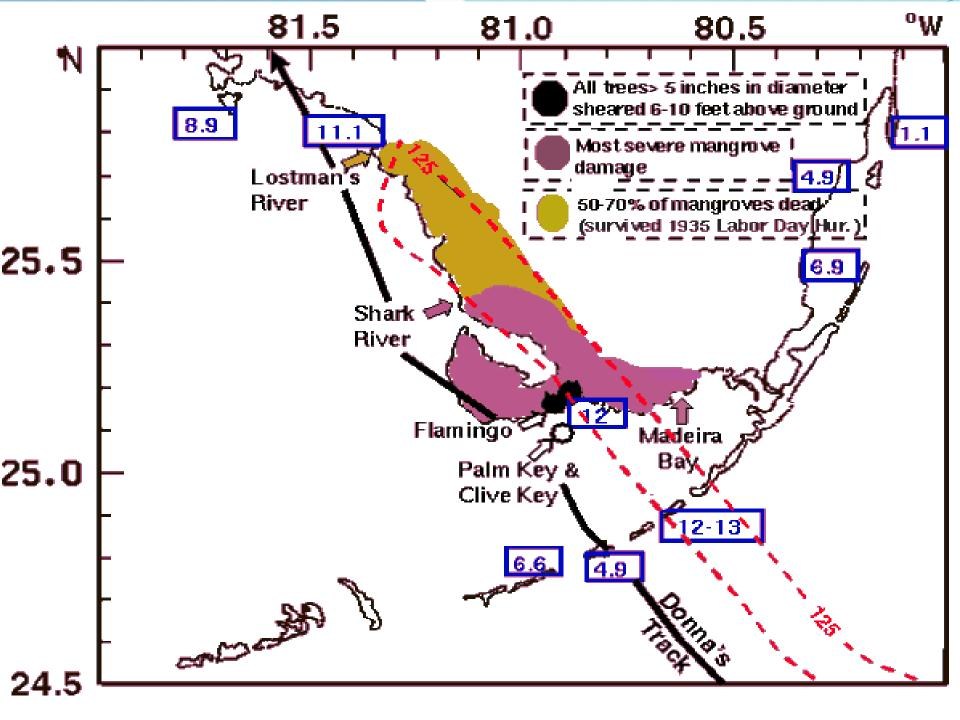
Figure 7. Mahogany Hammock before Donna.



Figure 8. Mahogany Hammock a month after Donna.

#### Everglades damage

- Slow movement (approx 14 mph) subjected Everglades areas to damaging winds for 36 hours
- Flamingo est'd 140 mph gusting to 180 mph
- Max storm tide at Flamingo 12 ft above msl
- Most severe mangrove damage from Madeira Bay to Shark River including Whitewater Bay
- Many trees 2 inches or more in diameter sheared off 6 to 10 ft above ground
- Shark River north to Lostmans River 50-75% killed
- Lostmans River to Everglades City 10-25% killed



#### **Everglades National Park**

- 50-90% of foliage torn off
- Winterlike appearance for 1-2 weeks after Donna
- By Sept. 24, springlike appearance, new leaves coming out, pastel shades of green
- Some plants flowered
- 1-5 inches of silt deposited across much of the flooded area

## **Everglades City**

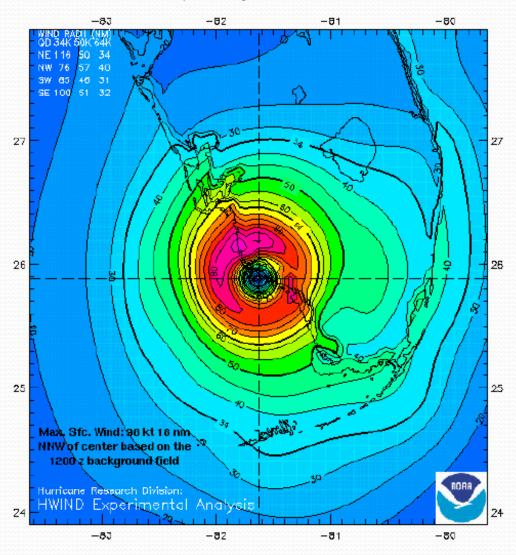


### Southwest Gulf coast

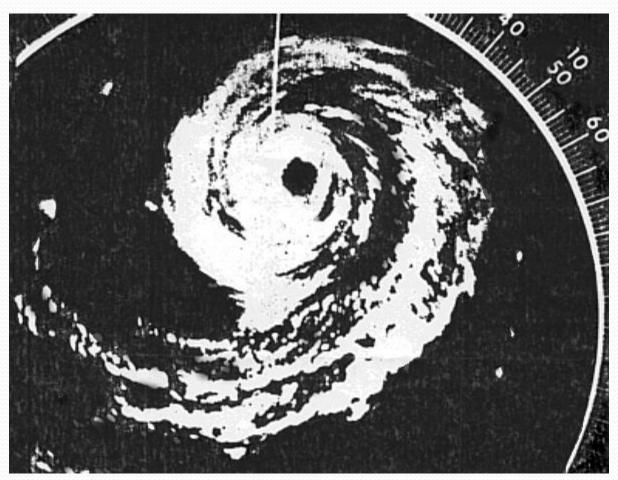
#### Hurricane Donna 1600 UTC 10 September 1960

Max. 1-min sustained surface winds (kt)

Analysis based on background field from the previous 1200 z analysis;
Navy data adj. to the surface from 700 mb: 1930 z;
Ship, lighthouse, and METAR reports: 1200 - 1800 z;
1600 z centered analysis utilizing a +/- 4 hour storm relative time window



#### Donna near Fort Myers



200 PM EST Sep 10 1960, Key West radar

#### Naples and Fort Myers

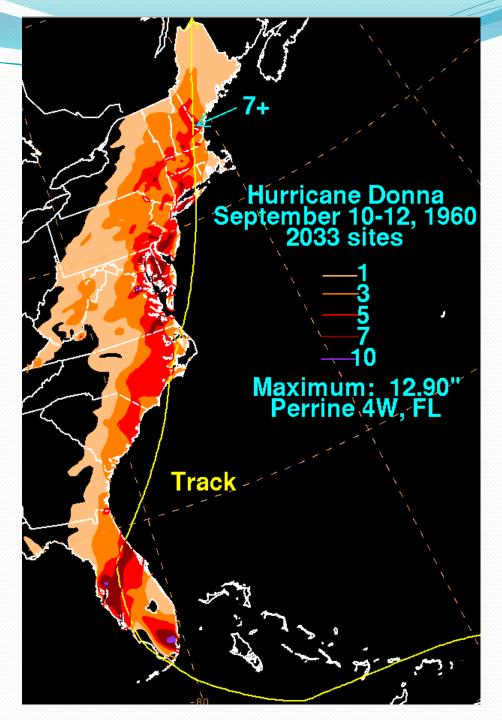
- Storm tide 4 to 7 feet above msl
- Storm tide pushed to center of Naples
- Fort Myers max wind 92
   mph gusts to 121 mph
- Gusts to 100 mph as far north as Sarasota



## Fort Myers



# Torrential Rainfall!

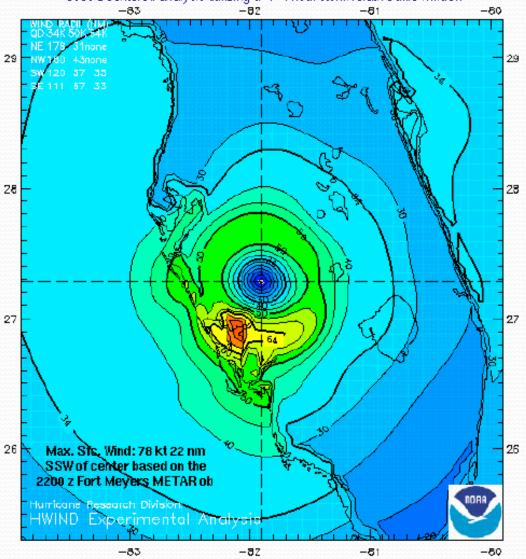


# Weakening over central Florida

#### Hurricane Donna 0000 UTC 11 September 1960

Max. 1-min sustained surface winds (kt)

Analysis based on background field from the previous 1600 z analysis using the Kaplan-DeMaria Inland Decay Model;
Navy data adj. to the surface from 700 mb: 2130 z;
Ship,lighthouse, and METAR reports: 2000 - 0359 z;
0000 z centered analysis utilizing a +/- 4 hour storm relative time window



#### Donna races north

- 11 PM EST, Sep 10 20 mi south of Lakeland, Hurricane Warning extended north to Savannah, GA
- 3 AM EST, Sep 11 near Orlando
- 5 AM EST, Sep 11 just northwest of DeLand, Hurricane Warning Vero Beach to Myrtle Beach SC
- 7 AM EST, Sep 11 Flagler Beach into the Atlantic
- 11 AM EST, Sep 11 90 mi northeast of Jacksonville, Hurricane Warning Fernandina Beach to Cape Hatteras
- 8 PM EST, Sep 11 Cape Fear, NC moving NE 35 mph

#### North Carolina to New England

- 9 PM EST, Sep 11 40 mi east of Wilmington, NC Hurricane Warning Beaufort SC to Portsmouth, NH
- 7 AM EST, Sep 12 60 mi southeast of Ocean City, MD, Hurricane Warning to Eastport, ME
  - Expected to come ashore on Long Island NY
- 11 AM EST, Sep 12 80 mi east of Atlantic City, NJ
- 2 PM EST, Sep 12 center of Donna passes over Long Island NY
- 5 PM EST, Sep 12 40 mi northwest of Boston
- 11 PM EST, Sep 12 40 mi northwest of Bangor ME





# Effects - Middle Atlantic to New England Sept. 13, 1960

- North Carolina gusts to 103 mph at New Bern NC, rainfall 6.26 inches at Wilmington, NC, Sep 12
- Virginia gusts to 75 mph at Norfolk
   Sep 12, tides 7 feet above normal
- Delaware/New Jersey gusts to 100 mph at Wildwood, 83 mph at Atlantic City, Sep 12, rainfall 3-5 inches
- New York gust to 82 mph at the WBO
   Sep 12, tides 6 feet above normal
- Rhode Island gust to 130 mph at Block Island Sep 12, tides 8-9 feet above normal in Providence
- Massachusetts gust to 79 at Boston, tides 7-9 feet above normal Sep 12



#### Summary

- Hurricane Donna 9<sup>th</sup> costliest storm, damages estimated 6.6 billion (in 2010 dollars)
- 364 direct deaths (over 100 in Puerto Rico, 50 in the United States, 63 in the jet crash)
- Category 5 over the Atlantic, category 4 at landfall
- 35 percent of Florida grapefruit crop lost, 10-15% of the orange crop lost