
Natural Hazards Assessment

Juneau County, WI

Prepared by: NOAA / National Weather Service La Crosse, WI



Natural Hazards Assessment for Juneau County, WI

Prepared by NOAA / National Weather Service – La Crosse Last Update: November 2015

Table of Contents:

Overview 3
Tornadoes4
Severe Thunderstorms / Lightning5
Flooding and Hydrologic Concerns6
Winter Storms and Extreme Cold7
Heat, Drought, and Wildfires8
Local Climatology9
National Weather Service & Weather Monitoring 10
Resources 11

Natural Hazards Assessment Juneau County, WI

Prepared by National Weather Service - La Crosse

Overview

Juneau County is in the Upper Mississippi River Valley of the Midwest with terrain ranging from flat, Cranberry bogs in the north to relatively steep hills and valleys in the south. It is bordered by the Wisconsin River to the east.

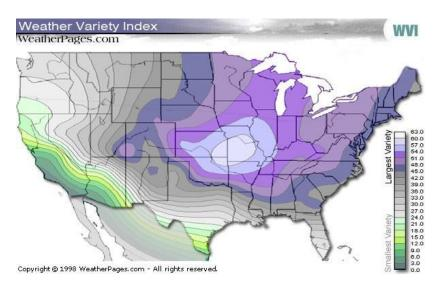
The area experiences a temperate climate with both warm and cold season extremes. The lower areas, including Cranberry bogs, can reach unusually cold temperatures even in summer.

Winter months can bring occasional heavy snows, intermittent freezing precipitation or ice, and prolonged periods of cloudiness. While true blizzards are rare, winter storms impact the area on average about 3 to 4 times per season. Occasional arctic outbreaks bring extreme cold and dangerous wind chills.

Thunderstorms occur on average 30 to 50 times a year, mainly in the spring and summer months. The strongest storms can produce associated severe weather like tornadoes, large hail, or damaging wind. Both river flooding and flash flooding can occur. Heat and high humidity is occasionally observed in June, July, or August.

The autumn season usually has the quietest weather. River valley fog can occur. High wind events can also occur occasionally, usually in the spring or fall.

The variability in weather can be seen in the following graphic, created by a private company (weatherpages.com) that rated each city on variations in temperature, precipitation, and other factors. Madison, WI ranked 8th and La Crosse, WI ranked 27th highest in variability out of 277 cities.



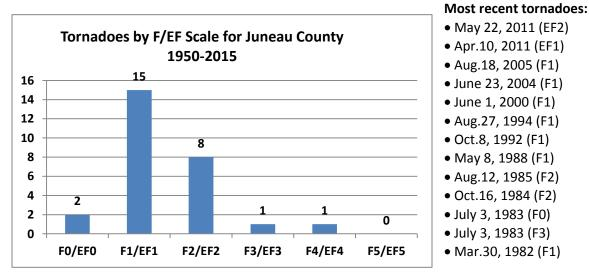
Since 1998, Juneau County has been included in a FEMA Federal Disaster Declaration 5 times:

2000 – Severe storms / flooding 2001 – Flooding 2004 – Severe storms / flooding

- 2008 Severe storms / flooding
- 2010 Severe storms / flooding

Tornadoes

Juneau County has had 27 tornadoes since 1950, averaging about one tornado every 2-3 years. Wisconsin averages 23 tornadoes per year. Most tornadoes are short-lived and small. May and June are the peak months and most occur between 3 and 9 p.m., but they can occur nearly any time of year and at all times of the day.



Juneau County has a history of tornadoes, especially given the relatively flat terrain in parts of the county. In August 1985, a tornado tracked through much of the county hitting parts of New Lisbon. A couple was killed and 22 others were injured when 35 mobile homes were destroyed. In May 2011, an EF2 tornado tracked across northern parts of the county, heavily damaging homes and businesses near Finley, between Tomah and Nekoosa.

Strongest tornadoes: (1850-2015)

- July 3, 1907 (F4) 40 inj, 11 dead
- Apr.19, 1957 (F4) 0 inj, 1 dead
- Aug.12, 1985 (F2) 22 inj, 2 dead
- July 3, 1983 (F3) 8 inj, 0 dead
- June 7, 1908 (F3) 3 inj, 2 dead

Tornado	Watches	Tornado V	Warnings
Year		Year	
2015	1	2015	0
2014	0	2014	0
2013	3	2013	1
2012	1	2012	0
2011	4	2011	5
2010	4	2010	0
2009	2	2009	0
2008	6	2008	2
2007	8	2007	1
2006	2	2006	0
2005	8	2005	1

Juneau County Tornado Facts:

- No F5 or EF5* tornadoes
- Two F4 and three F3 tornadoes
- 16 deaths and 91 injuries since 1850
- Tornadoes have occurred March October
- Most have occurred in August (7)

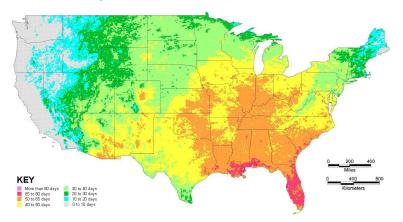
Enhanced Fujita (EF*) Scale		
65-85 mph		
86-110 mph		
111-135 mph		
136-165 mph		
166-200 mph		
>200 mph		

* Started February 1, 2007

Severe Thunderstorms / Lightning

Juneau County averages 39 thunderstorm days per year. The National Weather Service (NWS) considers a thunderstorm <u>severe</u> when it produces wind gusts of 58 mph (50 knots) or higher, 1 inch diameter hail or larger, or a tornado.

Downdraft winds from a severe thunderstorm can produce local or widespread damage, even tornado-like damage if strong enough. Most severe thunderstorm winds occur in June or July and between the hours of 4 and 8 p.m., but can occur at other times. Most damage involves blown down trees, power lines, and damage to weaker structures (i.e. barns, outbuildings, garages) with



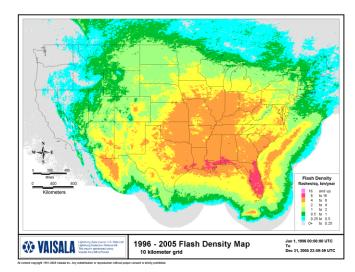
Average Number of Thunderstorm Days per Year

occasional related injuries. In June 2000, strong thunderstorms produced nearby tornadoes and large hail, but also extensive wind damage near Interstates 90/94 from Camp Douglas to near Mauston. Wind gusts were in excess of 90 mph. In August 2007, wind gusts reached 70 mph in the Necedah area knocking down trees and power lines. There have been 100 damaging wind reports since 1982 in the county.

Large hail can also occur in a severe thunderstorm. June is the peak month with the most common time between 1 and 9 p.m., but it can occur in other warm season months and at any time of day. Hail is typically a crop damaging hazard but can damage roofs, windows, and vehicles if large enough (> 1"). Expenses can be high. Injuries or fatalities are rare for hail. Golf ball size or larger hail hit the county hard in Sept.1994, along with June 2000, Aug.2006, and May 2011. There have been 99 large hail (\geq 3/4") reports in the county since 1982.

Non-severe thunderstorms still pose a lightning risk. According to the Vaisala Group, an average of just over 300,000 cloud-to-ground strikes hit Wisconsin each year based on data from 1997 to 2010. There were lightning fatalities in Wisconsin in 2007, 2008, and 2011. In Juneau County, there has not been any lightning related fatalities since 1982, but 10

known injuries.



Severe Thunderstorm Watches		Sev Thunde Warr	rstorm
Year		Year	
2015	5	2015	4
2014	4	2014	11
2013	6	2013	5
2012	9	2012	3
2011	11	2011	17
2010	11	2010	6
2009	3	2009	4
2008	9	2008	9
2007	16	2007	3
2006	28	2006	13

Flooding and Hydrologic Concerns

On occasion intense, heavy rain producing thunderstorms or consecutive thunderstorms ("training") can bring excessive rainfall leading to flash flooding in Juneau County. Given the relatively flat terrain, ponding of water is more likely, but true flash flooding and erosion problems can develop if rainfall is excessive enough. This is especially true in southern parts of the county where hills and valleys can enhance the flash flood threat.

Flash Flood Warnings			
Year			
2015	0		
2014	1		
2013	0		
2012	0		
2011	0		
2010	1		
2009	0		
2008	4		
2007	0		
2006	0		
2005	0		

June is the most common month for flash floods, but they can occur from May through September. They are most common in the evening hours, between 8-10 p.m., but can occur at other times and typically last from 3-6 hours. Since 1982, there have been 9 deaths from flooding in Wisconsin.

In early June 2008, a weekend of repeat thunderstorm activity led to record flooding on area rivers and tremendous flash flooding. Sand bagging was widespread with several communities damaged and roads closed. The Elroy and Wonewoc areas were hit hard, and there was concern about high water in Mauston as well. Evacuations were commonplace for several days.

Juneau County is bordered by one major river - The Wisconsin River. There are two hydro-electric dams (Castle Rock and Petenwell) that maintain pool or lake levels and control flow. Water levels are typically high in the spring from

snowmelt, but can also develop during the summer or fall from heavy rain patterns. Failure at either dam would lead to flash flooding and inundation near the river, including some campgrounds, resorts, and residences. (Photo below: Petenwell Dam)

The county is also bisected by 3 smaller rivers – The Yellow, Lemonweir, and Baraboo Rivers. They can also run high during spring snowmelt, but more typically are highest after heavy rain events and can rise and fall very quickly. The Baraboo River set an all-time record crest in June 2008. (Picture below: Lemonweir River meeting the Wisconsin River)





Winter Storms and Extreme Cold

Hazardous winter weather can bring a variety of conditions to Juneau County. Since 1982, there have been 82 winter storms to hit the county with an average of 3 each season. Heavy snow, blowing snow, ice, and sleet all occur, although blizzards are more rare (only 6 since 1982). There have been a total of 6 documented deaths and 51 injuries as a direct result from winter storms in Wisconsin since 1982.

The 30-year average seasonal snowfall at Mauston, WI is 47.5 inches. The all-time record one-day snowfall is 14.3 inches that occurred at Mauston on March 8, 1946. The bulk of snow falls between December and March. The largest winter storms tend to form over the central or southern Plains, then move northeast towards the western Great Lakes.

The winter of 2007-2008 was one of the worst on records with six winter storms that dropped at least 6" of more of snow on Juneau County. On December 22-23, 2007 about 16" of snow fell in the Mauston area, with over 20" of snow both in January and February 2008. This led to the largest seasonal snowfall on record.

frequent, heavy wet snow can form from large spring storms. In 1997, a large winter storm dropped nearly 22 inches of wet snow in Juneau County on March 13-14th. In March 1959, about 26 inches fell in the Necedah, WI area

March can often be a snowy month. Even though snowfall may be less

Top 5 Seasonal		
. op o ocusonar		
Snowfalls at the		
Mauston, WI		
Years Snowfal	I	
2007-08 89.5"		
1961-62 84.3 "		
1958-59 79.7 "		
1996-97 77.1 "		
1970-71 73.6 "		



mornings.

Ice storms (1/4") of ice or more) can occur but are relatively rare with only 6 occurrences since 1982. On January 4-5, 1998 glaze ice was nearly ³/₄ inch thick and led to many injuries across central Wisconsin.

Arctic cold outbreaks can occur in the upper Midwest as well. Snow depth can modify these cold temperatures leading to subzero readings on average 19 times a winter, although in Cranberry

Bog areas the average of sub-zero readings is closer to 35 times a winter. Occasionally strong northwest winds will combine with arctic outbreaks to create dangerous wind chill conditions as well. The coldest temperatures are usually in January and February with average lows in the single digits and record lows colder than -25°F most days. The all-time record low at Mather. WI is -43°F set in 1951

15° F most dave the all-time record low at Wather Witte -13° F cet in 1951		
25°F most days. The all-time record low at Mather, WHS -43°F set in 1951.	-38°F	
n late January and early February 1996, the Juneau County area went 6	-37°F	
consecutive days with temperatures below zero degrees (F) following a blizzard about a week earlier. Low temperatures during that stretch at		
mornings		

Coldest Lows at Mauston, WI		
Date		
2/1/1918		
1/13/1912		
1/12/1912		
1/15/1963		
1/20/1994		

Since 1982 there have been 38 fatalities in Wisconsin from cold weather and 54 direct injuries.

The La Crosse National Weather Service issues Wind Chill Advisories when wind chill readings of -20°F to -34°F are expected. Wind Chill Warnings are issued when wind chill values at or below -35°F are expected or occurring. The wind chill hit -41°F on January 30, 2008 at Volk Field/Camp Douglas.

Heat, Drought, and Wildfires

On occasion the weather pattern across the upper Midwest favors prolonged heat and humidity, leading to heat waves. June through August are the warmest months with average high temperatures in the 80s and record highs above 100°F most days. The warmest temperature on record at Mather, WI is 107°F set on August 24, 1948.

Since 1982, there have been 121 fatalities directly related to heat waves and another 95 indirectly, in Wisconsin. In Juneau County, there have been 16 heat waves since 1982 with three documented fatalities.

Warmest Highs at Mauston, WI		
High	Date	
103°F	7/14/1995	
102°F	7/7/2012	
102°F	7/5/2012	
102°F	8/17/1988	
102°F	8/2/1988	

One of the longest heat waves on record occurred in July 1936 when the Juneau County area hit 90°F or higher for 14 consecutive days, including 8 days at or above 100°F. In July 1964, Mauston hit 90°F eleven times while in

July and August of 1988 the temperature hit 102°F three times. And from July 17th through July 20th in 2011, the heat index at Volk Field (Camp Douglas) hit 111, 114, 108, and 107.



Prolonged dry spells can also lead to drought causing extreme damage to crops. Droughts vary in length and intensity but abnormally dry to moderate drought conditions can occur quite frequently. Severe to extreme droughts occur far less frequently.

Droughts have occurred in Wisconsin as recently as 2005, 2010, 2011, and 2012.

Dry weather can also lead to a wildfire threat, especially in the spring before foliage has emerged (i.e. before green up) or in the fall after vegetation has started to die off. Warm, dry (i.e. lower relative humidities), and windy conditions all favor higher fire danger and can lead to sporadic grass or woodland fires in Juneau County. April is typically the busiest fire weather month. Thick, wooded areas, especially in areas thick with Jack Pines or pine plantations, also pose a threat for wildfires under extremely dry conditions but occur far less frequently.



The Necedah Wildlife Area is the biggest threat for wildfires and conducts routine prescribed burns from spring to fall depending on conditions.

Local Climatology

Here are some basic climatology figures for the Juneau County area. Data is valid for Mauston, WI based on normals from a 30-year period (1981-2010).

Month	Normal Maximum Temperature	Normal Minimum Temperature	Average Temperature	Precipitation	Snowfall
JAN	26.7	7.8	17.3	1.10"	11.9″
FEB	31.9	11.7	21.8	1.00"	9.7″
MAR	43.1	22.9	32.9	1.78″	7.7″
APR	57.9	35.3	46.6	3.51"	2.2″
MAY	69.0	45.9	57.4	3.72″	0.0″
JUN	78.2	55.4	66.8	4.69"	0.0″
JUL	81.8	60.1	70.9	4.23"	0.0″
AUG	79.7	57.7	68.7	4.05"	0.0"
SEP	71.6	48.5	60.1	3.64"	0.0″
ОСТ	59.6	37.0	48.3	2.28"	0.3″
NOV	44.1	26.2	35.2	2.25"	4.2"
DEC	30.3	13.3	21.8	1.39"	11.4″
Year	56.0	35.1	45.6	33.46"	47.5″

Miscellaneous Climate Facts for Mauston, WI (Data begins in 1905):

- Warmest year on record 2012 (49.9°F)
- Warmest month on record July 2012 (77.5°F)
- Warmest day on record July 14, 1995 (103°F)
- Greatest number of days with 90°F or warmer 1955 (37 times)
- Coldest year on record 1912 (41.5°F)
- Coldest month on record January 1912 (-1.7°F)
- Coldest day on record February 1, 1918 (-38°F)
- Greatest number of days at 0°F or colder 1978 (57 times)
- Wettest year on record 1965 (52.72")
- Wettest month on record August 2007 (11.91")
- Wettest day on record July 15, 2010 (5.22")
- Driest year on record 1958 (17.24")
- Driest month on record Numerous dry months (0.00")
- Highest seasonal snowfall on record 2007/08 (89.5")
- Highest monthly snowfall on record December 2008 (43.2")
- Highest one-day snowfall on record March 8, 1946 (14.3")
- Least seasonal snowfall on record Incomplete



NOAA/National Weather Service Support and Weather Monitoring



NOAA's National Weather Service (NWS) forecast office at La Crosse, WI serves Juneau County with weather information and support on a

continuous basis. Operating 24 hours a day, a staff of 23 issues routine and non-routine informational products for the area, including all watches, warnings, and advisories related to natural hazards. Doppler radar (WSR-88D) is co-located with the La Crosse NWS office and covers the region.



NWS La Crosse has a web site at: www.weather.gov/lacrosse

Normal communication during hazardous weather scenarios is via telephone and amateur radio.

NOAA Weather Radio coverage in Juneau County includes:

- KE2XKP (Tomah/Ridgeville) on 162.525 MHz.
- WWF40 (Coloma) on 162.400 MHz.

Storm spotter groups consist of mainly amateur radio operators, the general public, with some involvement from law enforcement and fire departments. Spotter training is typically held every other year with an average attendance in the past 5 years of 53.

There are a variety of weather monitoring sources in Juneau County, including:

Automated weather station(s):

• Camp Douglas/Volk Field (VOK)

River Gauge(s):

- Wisconsin River @ Petenwell Dam
- Wisconsin River @ Castle Rock Dam
- South Branch Baraboo River @ Hillsboro, WI

Cooperative Observer Locations:

- Mather, WI
- Mauston, WI
- Necedah, WI

In addition, numerous volunteer reports from around the county are received at the La Crosse NWS office including rainfall, snowfall, and temperatures, on a routine basis.



Resources

National Weather Service – La Crosse	www.weather.gov/arx
NWS La Crosse Tornado Database	www.weather.gov/arx/tornadomain
NWS La Crosse River Monitoring	http://water.weather.gov/ahps2/index.php?wfo=ARX
NWS La Crosse Climate	http://w2.weather.gov/climate/index.php?wfo=arx
NWS La Crosse Drought information	www.weather.gov/arx/drought
NWS La Crosse Storm Summaries	www.weather.gov/arx/events
NWS La Crosse NOAA Weather Radio page	www.weather.gov/arx/nwr
NWS Storm Prediction Center	http://www.spc.noaa.gov/

SPC Online Severe Weather Climatology

http://www.spc.nssl.noaa.gov/climo/online/grids/ http://www.spc.noaa.gov/climo/online/rda/ARX.html

Contact information:

Todd Shea Warning Coordination Meteorologist NWS La Crosse todd.shea@noaa.gov

Last Updated:

November 2015