

# Severe Weather Today June 22, 2016







### **National Weather Service**

Chicago/Romeoville, IL http://www.weather.gov/chicago facebook.com/NWSChicago @NWSChicago



Created: 6/22/2016 4:55 AM Central



# **Weather Hazards**




What	Where	Timing	Impacts	Confidence
Severe Thunderstorms	This morning: West of Interstate 39  Daytime Weds: Area-Wide	Scattered Heavy Rain/Hail – AM Numerous/Widespread 4 PM – 12 AM	AM: Heavy Rain/Hail  All Severe Threats  Afternoon/Evening	Medium-High
Flooding	Northern IL & Northwest IN	At times in the morning and again in the afternoon	Minor flooding on area rivers & streams, urban flooding.  Localized flash flooding	Medium



## **Today's Threat Timeline**





Showers with

Embedded

Thunderstorms
Isolated Severe Threat

Scattered
Thunderstorms
Isolated Severe
Threat

Highest Severe Storm Potential

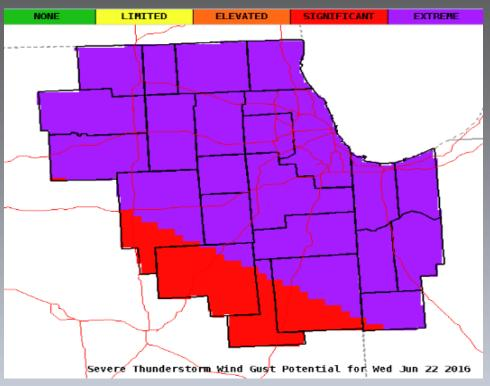
Main Hazards:

Torrential Rain and Isolated Flash Flooding Isolated Large Hail Frequent Cloud to Ground Lightning All Hazards Possible: Significant severe possible Flash Flooding



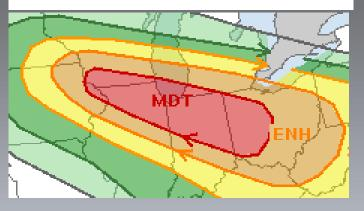
## **Thunderstorm Wind Damage Risk**





		Definition	
Ris	k Level		
	None	No thunderstorm wind risk.	
	Limited	Risk for sub-severe wind gusts (less than 58 mph)	
		or	
		Probability of severe wind gusts (58 mph or greater) within 25 miles of a point:	
		Less than 15%	
	Elevated	Probability of severe wind gusts (58 mph or greater) within 25 miles of a point:	
		Equal to or greater than 15%	
	Significant	Probability of severe wind gusts (58 mph or greater) within 25 miles of a point:	
		Equal to or greater than 30%	
	Extreme	Probability of severe wind gusts (58 mph or greater) within 25 miles of a	
		Equal to or greater than 45%	

# **Enhanced/ Moderate Risk** for Severe Thunderstorms



3 - ENHANCED	4 - MODERATE
(ENH)	(MDT)
Numerous	Widespread
severe storms	severe storms
possible	likely
More persistent and/or widespread, a few intense	Long-lived, widespread and intense
<ul> <li>A few tornadoes</li> <li>Several reports of</li></ul>	<ul> <li>Strong tornadoes</li> <li>Widespread wind</li></ul>
wind damage <li>Damaging hail, 1 - 2"</li>	damage <li>Destructive hail, 2" +</li>

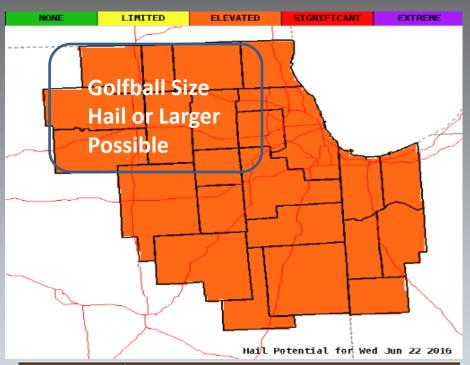


### **Hail and Tornado Risk**

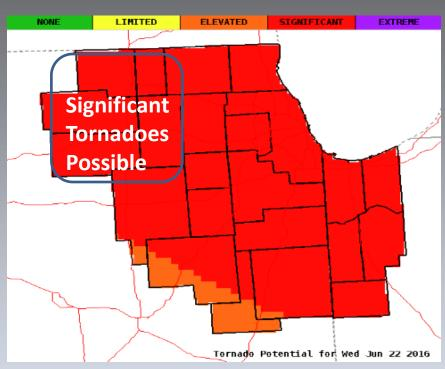


## HAIL

## **TORNADO**



		Definition
Risk Level		
	None	No risk of hail.
	Limited	Risk of sub-severe hail (less than 1") or
		Probability of severe hail (1" or greater) within 25 miles of a point: less than 15%
	Elevated	Probability of severe hail (1" or greater) within 25 miles of a point: Equal to or greater than 15%
	Significant	Probability of severe hail (1" or greater) within 25 miles of a point: Equal to or greater than 30%
	Extreme	Probability of severe hail (1" or greater) within 25 miles of a point: Equal to or greater than 45%



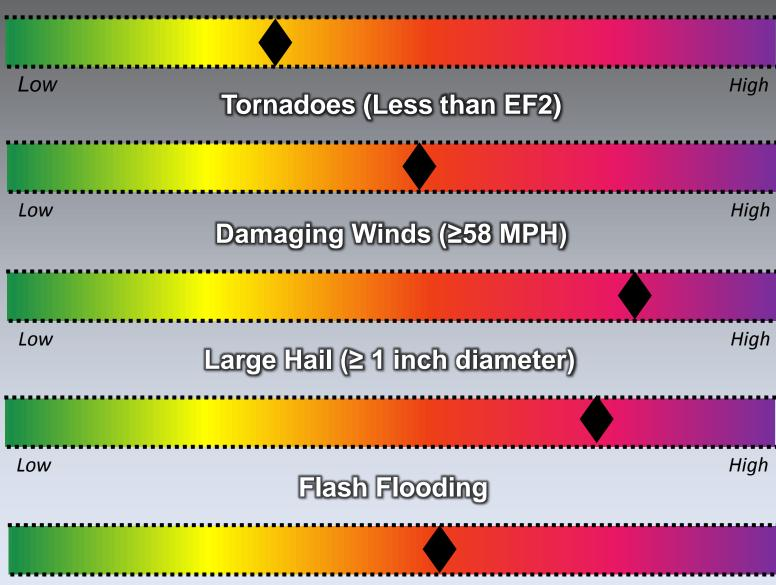
Risk Level		Definition	
	None	No tornado risk.	
	Limited	Probability of a tornado within 25 miles of a point: less than 5 percent.	
	Elevated	Probability of a tornado within 25 miles of a point: greater than or equal to 5 percent.	
	Significant	Probability of a tornado within 25 miles of a point: greater than or equal to 10 percent.	
	Extreme	Probability of a tomado within 25 miles of a point: greater than or equal to 30 percent.	



### **Threat Level**







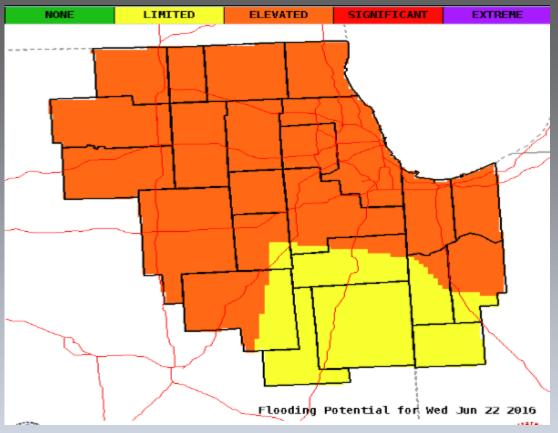
Low

High



# Wednesday's Flooding Risk





		Definition
Ris	k Level	
	None	No Flooding risk.
	Limited	Risk of <u>localized</u> flash flooding of small streams, and <u>minor</u> flooding of poor drainage or urban areas.
	Elevated	Risk of flash flooding of several roads and small streams.
	Significant	Risk of flash flooding of <u>numerous</u> roads and small streams.
	Extreme	Risk of <u>widespread</u> flash flooding of roads and small streams.



# Chicago

# FLASH FLOOD WATCH

In Effect Early Wednesday AM Through Wednesday Night



### A Flash Flood Watch Means...

- BE PREPARED. Flash flooding is possible in the watch area.
- Check for forecast updates.
- Know which roads are most likely to flood. Identify alternate routes.
- Know where to go if you need to head to higher ground.
- Have multiple ways to receive flood alerts if any are issued for your area.

#### Flash Flood Watch Forecast Points

 Multiple rounds of t-storms capable of producing torrential rainfall possible Wed. AM thru Wed. night

#### Flash Flood Watch Potential Impacts

Roads may become impassable & cars may get stuck. Fast moving water may knock you off your feet & sweep cars away.



Watch







# **Important Notes**



 Uncertainty: Impact of this morning's thunderstorms and potential for greatest severe threat to be shifted south some. These details will become clearer early this afternoon.

#### • Storm Mode:

- Initial discrete supercell development appears probable in the mid-late afternoon across north central Illinois.
- This is where highest potential for a few tornadoes, possibly strong, will likely be, unless storm mode remains discrete longer than expected.
- As storms track east-southeast, they are expected to grow upscale into a MCS (linear complex of storms).
- Again uncertainty on how soon this will occur. High end damaging winds and embedded tornadoes will remain possible with MCS.



# **Key Message**

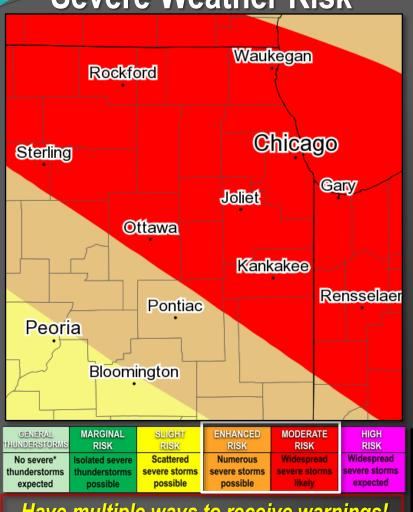


- Urge your family and friends to have their severe weather safety plan in place and know where to take shelter if necessary. Have multiple ways to receive warnings.
- Raise awareness, not panic.



# **ALERT: Severe Weather Likely Today**

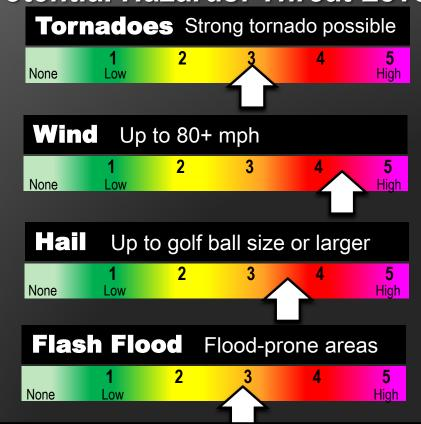
### Severe Weather Risk



Have multiple ways to receive warnings! Have a plan. Be ready to shelter if needed.



### **Potential Hazards: Threat Level**



**Important Note:** Ingredients \*could\* come together for significant severe weather event. Small scale details will alter magnitude & area of greatest impacts.

Round 1: mainly hail, heavy rain threat in morning When: Round 2: late afternoon & evening, significant damaging winds, tornadoes, hail all possible



## **Additional Information**



#### **Storm Prediction Center**

http://www.spc.noaa.gov/

#### **Local Text Hazardous Weather Outlook**

http://forecast.weather.gov/product.php?site=NWS&issuedby=LOT&product=HWO

### **Graphical Hazardous Weather Outlook**

http://www.weather.gov/lot/ehwo

**NWS Severe Weather Safety Tips** 

http://www.weather.gov/lot/severeprepare



# Severe Weather Today June 22, 2016







### **National Weather Service**

Chicago/Romeoville, IL
http://www.weather.gov/chicago
f facebook.com/NWSChicago
@NWSChicago



Created: 6/22/2016 4:55 AM Central