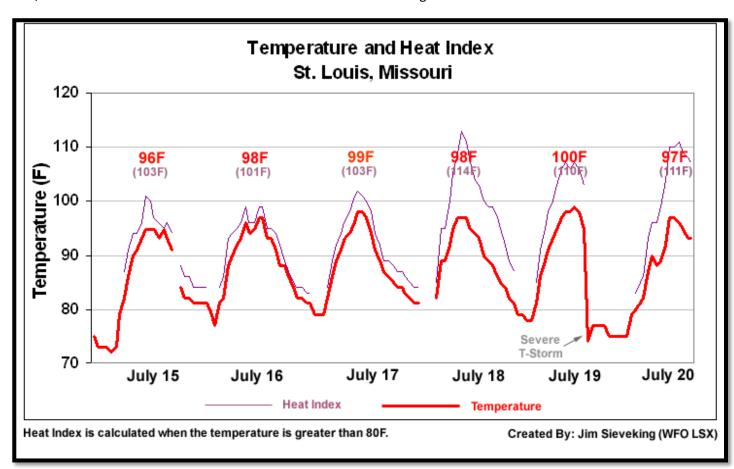


Heat Wave and Severe WeatherJuly 2006

Overview

The Heat Wave

A deadly heat wave built across the United States during the third week of July 2006. Temperatures each afternoon topped out near or above the century mark with heat indices reaching above 115 F in some locations. In all, 22 deaths in 10 states were blamed on the excessive heat during that week.

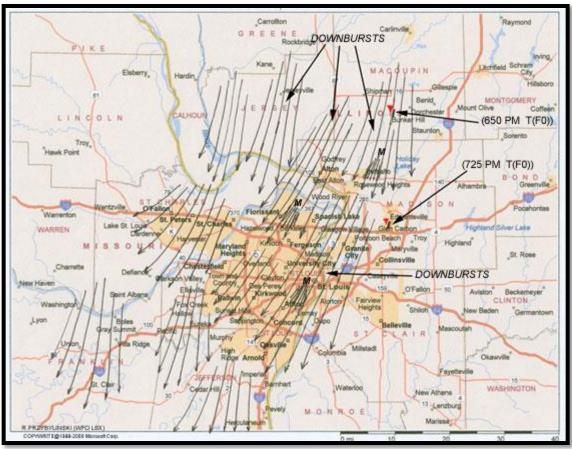


19 July 2006: Round One of Severe Weather

Overview:

On July 19th, after reaching a high temperature of 100 degrees, a cluster of thunderstorms, also known as a mesoscale convective system, formed across northern Illinois and propagated southwest across west-central Illinois and eastern Missouri. The outflow boundary and the thunderstorm complex produced straight line winds or downbursts that created widespread wind damage from central Illinois across the St. Louis metropolitan Area and into the eastern Ozarks. The damage sustained in the St. Louis area was consistent with wind speeds between 70 and 80 mph. Areas of damage across Illinois suggested that wind speeds could have approached 90 mph. Two tornado tracks were also uncovered across southwest Illinois near the towns of Bunker Hill and Edwardsville. Over 500,000 customers were left without power, and thus no air conditioning.

A State of Emergency was declared for the St. Louis area, and Governor Matt Blunt called in the National Guard to help with heat evacuations and clean-up efforts from the severe thunderstorms. The temperature rose near 100 degrees once again on Thursday and heat index values were as high as 115 degrees in the affected region.



Wednesday July 19th, 2006. M represents locations of microbursts and T signifies locations of tornado touchdowns.

Environment

Sampling of wind gusts of 70 mph or greater on July 19th, 2006

TIME (CDT): LOCATION (COUNTY): GUST: SOURCE:

6:35 pm Macoupin, II 92 mph Trained spotter 6:45 pm Macoupin, II 89 mph Trained spotter 7:08 pm Madison, II 70 mph NWS observation

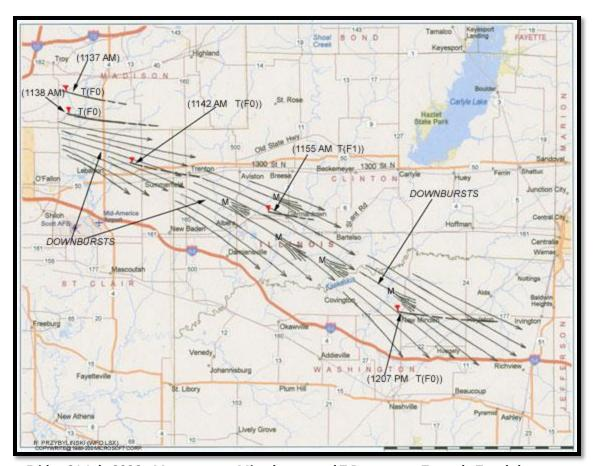






21 July 2006: Round Two of Severe Weather

Another complex of severe thunderstorms formed across central Missouri during the morning of July 21st on the trailing end of an outflow boundary from overnight convection across southern lowa and northern Missouri. This cluster of thunderstorms formed into a bow echo as they pushed across the St. Louis metropolitan area producing another swath of wind damage from central Missouri to central Illinois. To the north of the apex of the bow a strong circulation produced several tornadoes. This led to many additional power outages and complicated clean up efforts from the July 19th storm damage. Some people who had just gotten their power back from the previous storm suddenly found themselves in the dark once again. Power outages once again rose above 500,000.



Friday 21 July 2006. M represents Microbursts and T Represents Tornado Touchdown.

Damage Surveys

Storm Damage Photos From July 21st, 2006













Please note that while the severe weather data presented in this event synopsis has been quality controlled, it is still considered unofficial. Official reports & statistics for severe weather events can be found in the *Storm Data* publication (http://www.ncdc.noaa.gov/IPS/sd/sd.html) or *Storm Events Database* http://www.ncdc.noaa.gov/stormevents/), available from the National Centers for Environmental Information (NCEI) web page [formerly the National Climate Data Center (NCDC)].

More detailed tornado track information can be accessed using the National Weather Service Damage Assessment Toolkit for all tornadoes beginning in 2012. https://apps.dat.noaa.gov/StormDamage/DamageViewer/

Any questions regarding this event review should be address to w-lsx.webmaster@noaa.gov