

"To provide weather and flood warnings, public forecasts and advisories for all of the United States...and it territories...for the protection of life and property.

# National Weather Service

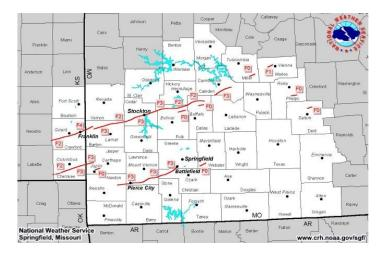
5808 W Hwy EE Springfield, Mo. 65802

Phone: 417-864-8535

Email: Steve.Runnels@noaa.gov Gene.Hatch@noaa.gov

# National Weather Service

# Natural Hazard Risk Assessment Information For: Douglas County Missouri



Information Provided By WFO Springfield, Mo

## 2009 Update

Includes data and information through December 2008

# **Table of Contents**

Overview of Weather Hazards in Southwest Missouri	2
Historical information for Douglas County Missouri	3
Tornado Information	4
Severe Hail, Lightning, Wind and Winter Weather	5
Flooding	6
Heat , Drought and Wildfires	7
Dam Failure	8
Historic Weather in Southwest Missouri	9
Local Climatology	10

NOTE: The climatological data in this document is for Springfield, Missouri. No continuous climate information was available for locations within Douglas County. Climate data is normally obtained by a cooperative observer in each county. Due to the inconsistent nature of the observations in Douglas County a climatological mean could not be established.



This document is intended to provide general information on severe weather that has affected Douglas County and the communities with in the county.

By Gene Hatch Meteorologist Intern WFO Springfield. Mo.

## National Weather Service

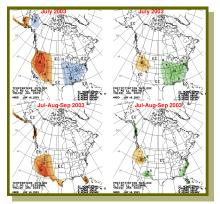
# Local Climatology

## Averages and records for Springfield, Missouri in Greene County

42	22	6.6	76	-19	23.1
48	26	4.4	84	-29	24.1
58	35	2.9	92	-8	23.9
68	44	0.4	93	16	7.1
76	53	0	95	29	6.1
85	62	0	101	42	0
90	67	0	113	44	0
90	66	0	106	44	0
81	57	0	104	30	0
71	46	T	93	18	3.7
56	35	1.7	81	4	19.5
46	26	4.0	77	-16	20.5

#### Links for Climate information

- www.crh.noaa.gov/sgf/
- www.cpc.ncep.noaa.gov/
- www4.ncdc.noaa.gov
- web.missouri.edu/~moclimat/
- mrcc.sws.uiuc.edu/
- agebb.missouri.edu/weather/index.htm



## National Weather Service

# Historic Weather in Southwest Missouri

Jan. 2nd-1996...A winter storm produced heavy snow across much of Southwest and Central Missouri during the evening of the first into the early morning of the second. 12 inches of snow fell from Ava to Houston, while greater than 8 inches fell form Branson to West Plains northward to Rolla.

Mar. 12th-1961...A tornado touched down at 745 am in southern Greene County and moved northeast from near Plainview road towards the KWTO towers. The tornado blew down 2 of KWTO's towers, damaged the roof on the Disney school and damage 3 other homes.

Apr. 23rd-1967...A severe thunderstorm formed over the northwest portion of the city of Springfield, MO spawning a tornado. The weather service office measured a wind gust of 63 mph as the tornado moved through the center of the city. Nearly 1000 homes and businesses were destroyed with one fatality and 9 injuries reported.

May 4th– 2003...Three tornadic supercell thunderstorms formed over southeast Kansas and moved across the Missouri Ozarks, spawning 13 tornadoes. This was a very rare event for this part of Missouri since many of the tornadoes experienced across this area are short lived small tornadoes. This event surpassed the December 17-18, 2002





tornado event in both loss of lives and property damage, and exceeded tornado events that occurred over the past 100 Years for this part of Missouri. The hardest hit locations included Battlefield, Stockton and Pierce City. 14 tornadoes resulted in extensive damage and 24 deaths. Several of the tornadoes tracked long distances ranging from 15 to 80 miles.

<u>Jun. 9th-1975</u>...Thunderstorms that developed over the Springfield area dropped 3.62 inches of rainfall in one hour. This was the greatest hourly rainfall rate recorded for Springfield.

Nov. 11th-1911...A high of 80 and low of 13 were recorded on the same day in Springfield. A cold front, ahead of a very cold airmass, moved through the Ozarks making temperatures fall rapidly.

Nov. 29th-1991...An F4 tornado that developed 3 miles north of Nixa tracked southeast for 10 miles to Springfield and lifted over east Springfield. Extensive damage to homes and businesses was reported. 2 deaths and 64 injuries were directly re-

Dec. 17-18th-2002...At approximately 1118 pm a tornado struck near Chesapeake Mo. The F2 tornado hit the Lucky Lady trailer park in addition to 1 home northeast and 3 homes southwest of the trailer park. The tornado resulted in 1 fatality and 15 injuries.

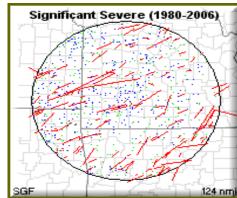
lated to the tornado.

## National Weather Service

# Overview of Weather Hazards in Southwest Missouri & Extreme Southeast Kansas

From 1961 to 2008, 522 tornadoes were reported in the 37 counties that WFO Springfield is responsible for, with an average of 11 occurring each year. There were 71 fatalities from these tornadoes, or near one and a half each year. Tornadoes occurred during every month of the year and at every hour of the day. The majority of these tornadoes are weak, but the occurrence of strong and violent storms is always a possibility and cannot be discounted.

The Ozarks experiences between 50 and 70 thunderstorm days a year. During any given storm, large hail, damaging winds and microbursts are possible. The Ozarks go through three severe thunderstorm seasons during the course of the year. The spring season is the period that supercell thunderstorms are most common, next comes summer as large clusters of storms move across the region, mainly



Weather in the Ozarks

during the overnight hours. Finally fall sees the return of supercells and tornadoes, squall lines and training storms (thunderstorms that form and move over the same area).

The region is affected during the course of any year by flooding, drought, heat and cold extremes and winter storms. Heat extremes and flooding have caused the greatest number of fatalities in the area. Winter storms affect the region in many forms. Ice storms, heavy snow and extreme cold have occurred across the area. Freezing rain is the typical form ice storms in the Ozarks take. Ice storms have deposited 2 to 3 inches of ice during their duration causing power outages, tree damage, and traffic problems.

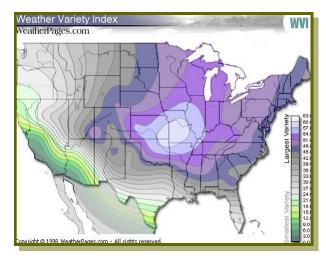
#### Tornadoes by county for the Springfield County Warning Area from 1950 to 2008

County	F0/1	F2	F3	F4	F5	County	F0/1	F2	F3	F4	F5	County	F0/1	F2	F3	F4	F5
BARRY	20	7	1	0	0	DOUGLAS	8	6	1	0	0	OREGON	9	4	2	1	0
BARTON	23	1	3	1	0	GREENE	19	10	3	1	0	OZARK	21	2	2	1	0
BENTON	18	2	4	0	0	HICKORY	8	1	1	0	0	PHELPS	15	4	2	0	0
BOURBON,KS	10	5	0	0	0	HOWELL	20	11	3	1	0	POLK	16	3	0	0	0
CAMDEN	15	6	1	0	0	JASPER	30	5	4	1	0	PULASKI	9	4	1	0	0
CEDAR	10	2	3	0	0	LACLEDE	9	6	1	0	0	SHANNON	11	1	1	0	0
CHEROKEE,KS	28	5	2	1	0	LAWRENCE	11	2	3	0	0	ST.CLAIR	13	2	2	0	0
CHRISTIAN	19	2	1	1	0	MARIES	4	3	0	0	0	STONE	10	3	0	0	0
CRAWFORD,KS	19	11	3	1	0	McDONALD	11	5	0	0	0	TANEY	6	1	0	0	0
DADE	11	2	2	0	0	MILLER	22	3	0	0	0	TEXAS	14	8	1	2	0
DALLAS	7	1	1	0	0	MORGAN	11	7	0	0	0	VERNON	20	1	6	0	0
DENT	8	1	1	0	0	NEWTON	30	5	1	2	0	WEBTSER	19	7	2	0	0
												WRIGHT	10	4	0	1	0

# Historical information for Douglas County, Missouri

#### Severe Weather in Douglas County

In 2000, a private company looked at 277 cities across the United States. They rated each city on variations in temperature, precipitation and other factors. Of all the cities in their study Springfield, Missouri rated number one as the city with the most variable weather in the U.S.

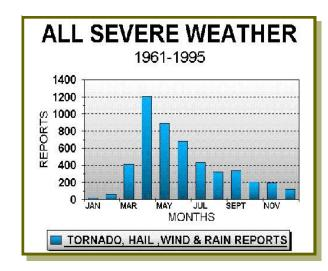


### From www.weatherpages.com

Douglas County Missouri is located on the Ozark Plateau along the eastern edge of tornado ally. Because of its location Douglas County is subjected to severe thunderstorms, heavy rainfall, winter storms, flooding, ice storms, droughts, tornadoes and other wind storms.

#### When does severe weather occur?

Severe weather in the Ozarks can occur in any month of the year. While the months of April through June are the peak severe weather season, there is a secondary peak from September to November.



Severe thunder storms in Douglas County have dropped hail up to 4 1/2" in diameter, created winds in excess of 81 miles an hour and rainfall rates greater than 2" in an hour. While southwest Missouri receives nearly 11 tornadoes a year, Douglas County averages an event every 4 years.

Number of Tornadoes in Douglas Co. (1950 to 2008)								
<u>F0/F1</u>	<u>F2</u>	<u>F3</u>	<u>F4</u>	<u>F5</u>				
8	6	1	0	0				
22%	67%	11%	0%	0%				

During the winter season Greene County averages 20 inches of snow. With the most snow in one season at 54.4 inches, falling during the 1911 to 1912 winter season. Ice storms also affect the county during the winter season causing significant damage to homes, trees and utilities.

# Dam Failure

#### **Dams in Douglas County**

Douglas County contains 5 dams. While the majority of theses dams are small and used primarily for storm water management, irrigation and recreation, some are a part of local reservoirs. All of the dams in Douglas County are of earthen construction and there have been no recorded failures.

### Where are they Located

- Noblett Dam: Noblett Creek, Dora
- <u>Letsinger lake Dam</u>: Casto Creek, Mount Zion
- Hailey Dam: Prairie Creek, Ava
- <u>Jackson Lake Dam</u>: Bryant Creek, Gentryville
- McIntosh Lake Dam: Clever Creek



Spillway gates open to relieve lake levels after heavy rains.

Most of the dams in Douglas County are less than 100 feet high. Many are located on private land and fall under private ownership.

Other dams may be located in Douglas county but are not large enough to be considered significant.



## National Weather Service

## National Weather Service

# Heat, Drought and Wildfires



Excessive heat is the leading cause of weather fatalities in the nation. With the variability of the weather in southwest Missouri, it is not surprising that excessive heat impacts Douglas county on almost a yearly basis.

Greene County averages 10 days a year with temperatures at or above 95 degrees. July and August are the two warmest months, which average 4 days at or above 95 degrees.

Year	Days 95*	Days 100*	Days in a row
1913	23	0	0
1934	49	22	16
1936	54	21	17
1954	54	21	10
1980	46	21	15
1983	36	9	9
Normal # of Days	10	2	Above 95*

Years with above average summer heat

Drought and wildfires can, and often do accompany excessive heat. Douglas County has gone through dry periods and drought. The latest droughts occurred in 1999 and 2000 when well below normal rainfall and high temperatures combined to produce drought conditions.

# Longest periods without rainfall in **Douglas County**

• 33 days: 18 Dec 1901~19 Jan 02

• 32 days: 5 Dec 1912~ 5 Jan 13

• 28 days: 3 Nov 1936 ~ 30 Nov 36

• 28 days: 1 Sept 1939 ~ 28 Sept 39

• 28 days: 21 Dec 1985 ~ 17 Jan 85

• 25 days: 7 July 1999 ~ 31 July 99

While no major wildfires have affected Douglas County, small grass fires do pose a hazard.

A twenty year study by the Missouri Department of Conservation, from 1970 to 1989 determined that over 8700 fires occurred during that time in the West Plains Fire district which includes Wright, Texas, Douglas, Ozark and Howell counties. This represented nearly 15% of the wildfires in the state with over 114,000 acres burned.

There are numerous ways wildfires can be started, but when dealing with weather related phenomenon, namely lightning, only 0.8% of the wildfires in the West Plains fire district were the result of lightning.

# Tornado Information

Douglas County lies at the eastern edge of tornado ally and receives on average a tornado every four years. From 1950 to 2008 Douglas county recorded 15 tornadoes from F0 to F3 in strength. The strongest tornado, an F3, passed across the county on the evening of April 11th, 1979. Along its track it caused considerable damage.

## Historical Tornadoes of Douglas County

- Mar 28, 1920 (F2) 5 inj, 0 dead
- May 8, 1927 (F2) 30 inj, 2 dead
- Feb 20, 1937 (F2) 0 inj, 0 dead
- Mar 5, 1938 (F2) 4 inj, 0 dead
- Apr 12, 1945 (F3) 10 inj, 0 dead
- May 21, 1957 (F3) 0 inj, 0 dead
- Mar 13, 1973 (F2) 0 inj, 0 dead

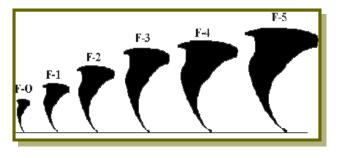
# For the Record Douglas County

- Has experienced two F3 tornadoes.
- No F4 or F5 tornadoes
- Most recent Tornado April 10, 2008 (F0)
- 2 deaths and 56 injuries since 1880.



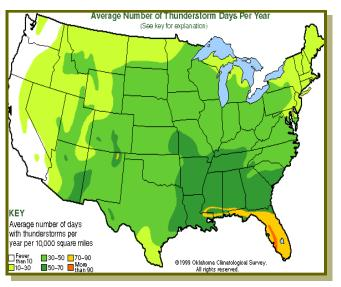


The tornado outbreak of May 4, 2003 was the one of the worst that southwest Missouri has had since the late 1800's. Fourteen tornadoes touched down across the Ozarks during the evening of May 4th one of which was an F3 that struck the town of Battlefield. This F3 is the latest killer tornado to strike near Douglas county since an F2 that struck in May of 1927.



- **F-0:** 40-72 mph, chimney damage, tree branches broken
- **F-1**: 73-112 mph, mobile homes pushed off foundation or overturned
- **F-2**: 113-157 mph, considerable damage, mobile homes demolished, trees uprooted
- **F-3**: 158-205 mph, roofs and walls torn down, trains overturned, cars thrown
- F-4: 207-260 mph, well-constructed walls leveled
- **F-5**: 261-318 mph, homes lifted off foundation and carried considerable distances, autos thrown as far as 100 meters.

# Severe Hail, Lightning, Wind and Winter Weather




#### Average number of thunderstorm days per year.

Thunderstorms occur in the Ozarks on the average of 50 days per year.

April and May are the two most active hail months in the Ozarks. There is also evidence of a minor secondary peak in September. The greatest number of hail reports over 2 inches occur in the months of April, May and June with the largest report being 4.50 inches in diameter in Douglas county on April 3, 2001. Hail can cause considerable damage to homes, vehicles, and crops.

Severe thunderstorm winds are defined by the NWS as convective wind gusts that reach or exceed 50 knots (58 mph). June is the most active month with April a close second. In general, the most active period for damaging wind events occurs from April to August. This is due in part to the shift from supercell thunderstorms to large clusters of storms and squall lines. The highest wind gust recorded in Douglas county reached 81 mph and occurred in 2000 on the 12th of September. Since 1975 high winds have caused around \$55,000.00 in damages.

With any thunderstorm, lightning will be present and the safest place to be is indoors. In August of 2002, four people were killed near Willard in Greene County during a funeral. As a thunderstorm moved into the area, the victims sought shelter under a tree.



ties in Missouri was 165. This is nearly five casualties per year in the state.

Winter weather across the Ozarks comes in many forms. Freezing rain or drizzle, sleet and snow are common occurrences during the winter season. In the past the Ozarks have had up to 54 inches of snow, Sleet storms that produced inches of sleet and ice storms that laid a covering of one to two inches of ice on most surfaces. While the immediate impact of theses storms is to travel, winter storms cause hundreds of thousands of dollars in damages across the region on a near yearly basis.

21 Feb 2001: Sleet, freezing rain and embedded thunderstorms caused ice accumulations from one quarter, up to two inches in places across southwest, central and south central Missouri. The heaviest ice accumulations occurred along and north of Highway 60, and along the I-44 corridor. Howell-Oregon electric cooperative reported numerous power outages due to the ice around the communities of Willow Springs, Birch Tree, Mountain View, Winona, Eminence and Dora.

# Flooding

From 1993 to 2002 Flooding has occurred in Douglas County in every year. While usually nuisance flooding such as water on city streets, significant flooding has caused numerous problems in the county. During the previous decade, only one injury and no deaths have been attributed to flooding in Douglas County. Douglas County contains numerous low water crossings.

Typically, flooding in the county is caused by heavy rainfall associated with high rain producing thunderstorms which move very slowly. In towns, rainfall of one to two inches will cause streets and ditches to flood and make some low water crossings impassable. When rainfall rates reach 3 to 4



inches, major
flooding can occur, and amounts
over four inches
creates significant flooding
that affects most
of the county.

## Floods in Douglas County

over a portion of southwest and south central Missouri. The heaviest rain fell in eastern Douglas and Texas Counties. Numerous roads were closed due to high water. Three cars were swept off of low water crossings in Texas County. In one incident, three people were treated for hypothermia after their car was swept off of the road along the Big Piney River about 3 miles north of Houston in Texas County. They waited in cold water for about an hour before being rescued. Several roads and bridges in Texas and Douglas Counties were dam aged or destroyed.



**National Weather Fatality Statistics** 

19 Mar 2002: A heavy rainfall event developed the morning of March 19th, and continued through the overnight hours of March 20th. Bands of rainfall produced between two and four inches over portions of south central Missouri during an 18 to 24 hour period. The ground was already wet due to recent heavy rainfall, and with the addition of another two to four inches, widespread flooding developed. Numerous low water crossings were impassable, and major roadways were closed due to the high water. Even though the rainfall ended before sunrise on Wednesday, runoff continued which led to the roadways remaining closed through the afternoon of March 20th. The worst areas were in Howell, Oregon, Douglas, and Shannon counties where some bridges were water covered during the height of the event. Some corrugated pipes were washed out and some basement flooding was reported. In addition to the low water crossings, bridges, and county roads flooded, river flooding developed which included the Big Pinev River rising above flood stage Tuesday evening.