

# **Drought Information Statement for** Northeast IA, Southeast MN, & Western, WI **Valid April 10, 2025**

Issued By: WFO La Crosse, WI

Contact Information: w-arx.webmaster@noaa.gov

- This product will be updated Thursday, April 17, 2024.
- Please see all currently available products at <a href="https://drought.gov/drought-information-statements">https://drought.gov/drought-information-statements</a>.
- Please visit https://www.weather.gov/ARX/DroughtInformationStatement for previous statements.
- Please visit https://www.drought.gov/drought-status-updates/ for regional drought status updates.
- Small Improvements in the Dryness & Drought in Parts of the Area



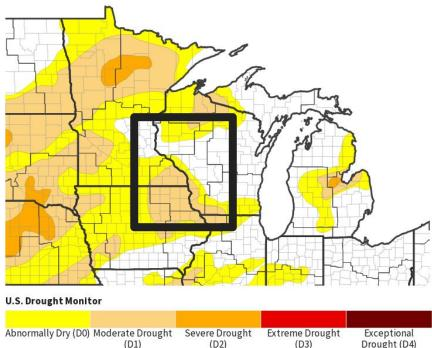




Link to the latest U.S. Drought Monitor for Upper Midwest

- Drought intensity and extent
  - Moderate drought (D1) conditions continue in northeast lowa.
  - Abnormally Dry (D0) and moderate drought (D1) conditions continue in southeast Minnesota, and along the Mississippi River in western Wisconsin.
  - **Abnormally dry (D0)** conditions continue in northern & western Taylor County in north-central Wisconsin.

#### **U.S. Drought Monitor**





(D3)

Data Valid: 04/08/25

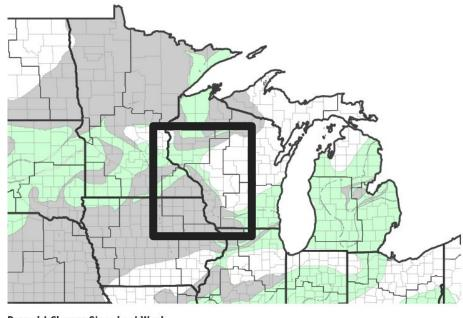
Source(s): NDMC, NOAA, USDA; image courtesy of Drought.gov

### Recent Change in Drought Intensity


Link to the latest 4-week change map for Northeast IA, southeast MN, & Western IA

- 1-Week Drought Monitor Class Change.
  - During the past week, there has been a
    1-category improvement in the
    abnormally dry (D0) and moderate
    drought (D1) areas in southeast
    Minnesota (from Dodge County northeast
    into Wabasha County) and the
    abnormally dry (D0) areas in parts of
    west-central & central Wisconsin (from
    Buffalo County east into Jackson &
    Monroe counties).

#### U.S. Drought Monitor 1-Week Change Map





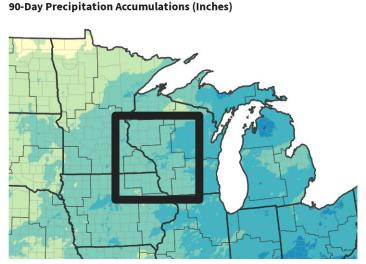


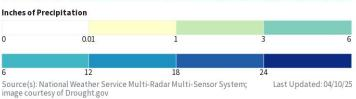
Source(s): NDMC, NOAA, USDA; image courtesy of Drought.gov

Data Valid: 04/08/25

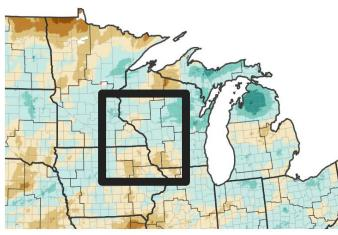


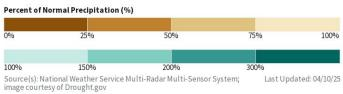
- The dryness from meteorological autumn continued into meteorological winter.
- This resulted in 2 to 7" deficits along and west of the Mississippi River.
- Meteorological spring (began on March 1) has been on the wetter side with precipitation





#### 90-Day Percent of Normal Precipitation

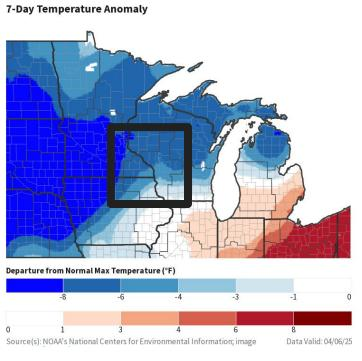




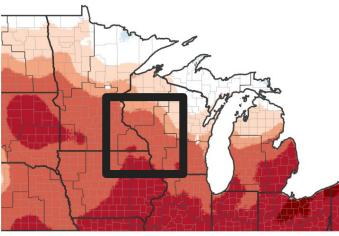
surpluses up to 3.5". This has resulted in some improvements in the abnormally dry (D0) conditions in central Wisconsin & the abnormally dry (D0) & moderate drought (D1) in parts of southeast Minnesota.

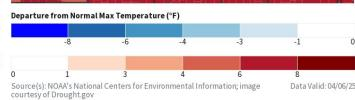


- During the first week of April, temperatures ranged from near normal to 8°F colder than normal.
- During the past 30 days, temperature departures ranged from 1°F to 8°F warmer than normal.









Links: See/submit Condition Monitoring Observer Reports (CMOR) and view the Drought Impacts Reporter

#### **Hydrologic Impacts**

• There are no known impacts at this time.

#### **Agricultural Impacts**

• There are no known impacts at this time.

#### **Fire Hazard Impacts**

• As of the morning of April 8, fire danger was high (fires start easily and spread at a fast rate) across western and southern Wisconsin, moderate (fires start easily and spread at a moderate rate) to high fire danger across northeast lowa, and moderate fire danger in southeast Minnesota.

#### **Other Impacts**

There are no known impacts at this time.

#### **Mitigation Actions**

• No known actions are taking place in northeast Iowa, southeast Minnesota, and western Wisconsin.





## Hydrologic Conditions and Impacts

- The dryness from meteorological autumn continued into meteorological winter. This resulted in 2 to 7" deficits along and west of the Mississippi River.
- Meteorological spring (began on March 1) has been on the wetter side with precipitation surpluses up to 3". This has resulted in some improvements in the dryness across central Wisconsin.
- This has resulted in some improvements in the abnormally dry (D0) and moderate (D1) drought areas in parts of southeast Minnesota and the abnormally dry (D0) conditions in west-central & central Wisconsin.
- Elsewhere, there are abnormally (D0) dry and moderate (D1) drought conditions.

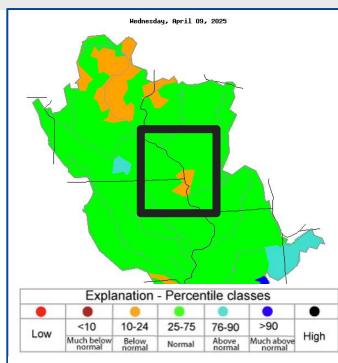


Image Caption: <u>USGS 7 day average streamflow</u> HUC map valid April 11, 2025.

**■USGS** 





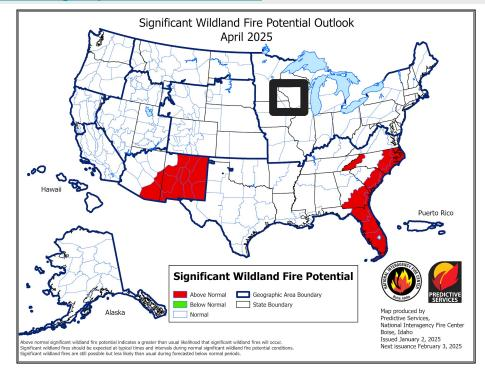
Link to Wildfire Potential Outlooks from the National Interagency Coordination Center.

#### As of the morning of April 8...

 fire danger was high (fires start easily and spread at a fast rate) across western and southern Wisconsin, moderate (fires start easily and spread at a moderate rate) to high fire danger across northeast lowa, and moderate fire danger in southeast Minnesota.

For updated DNR Fire Conditions consult the following Web Sites:

- lowa
- Minnesota
- Wisconsin

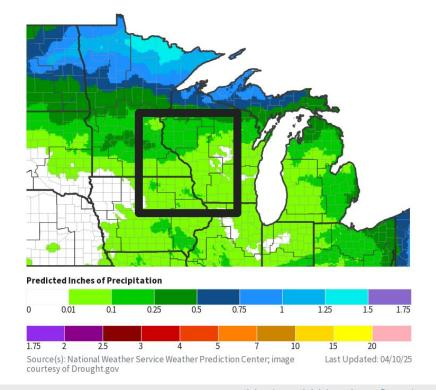




## **Seven Day Precipitation Forecast**

- From April 10 through April 17, the Weather Prediction Center (WPC) is forecasting up to a half-inch of precipitation. The highest totals are expected from Dodge County (MN) to Taylor (WI) County, and from Clayton (IA) County into Grant (WI) County.
- Normal precipitation is around 1" for this time period.

### 7-Day Quantitative Precipitation Forecast for April 10, 2025-April 17, 2025

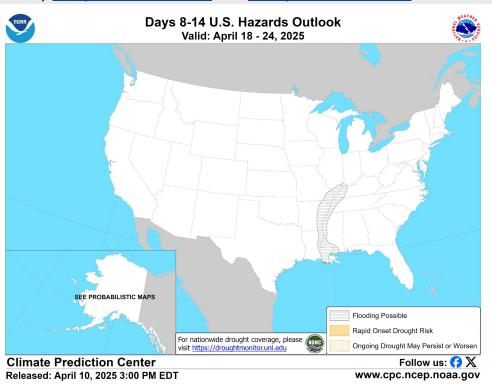




### Rapid Onset Drought Outlook

Links to the latest Climate Prediction Center 8 to 14 day Temperature Outlook and Precipitation Outlook.

 From April 18 through April 24, rapid onset drought (at least a 2-category degradation) is not expected in northeast lowa, southeast Minnesota, and from southwest into central Wisconsin.

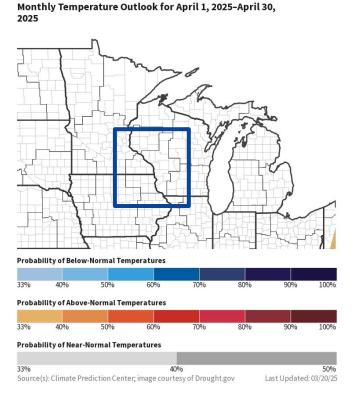




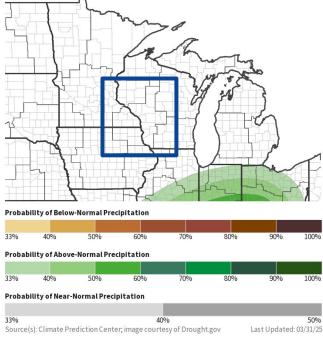
### **Long-Range Outlooks**

The latest monthly and seasonal outlooks can be found on the CPC homepage

 During April, the Climate Prediction Center (CPC) has equal chances of above-, near-, and below-normal temperatures and precipitation for the Upper Mississippi River Valley.







## Drought Outlook

The latest monthly and seasonal drought outlooks can be found on the CPC homepage

 The drought is expected to improve across parts of southeast Minnesota, much of northeast lowa, and along the Mississippi River in Wisconsin. Seasonal (3-Month) Drought Outlook for March 20, 2025–June 30, 2025

