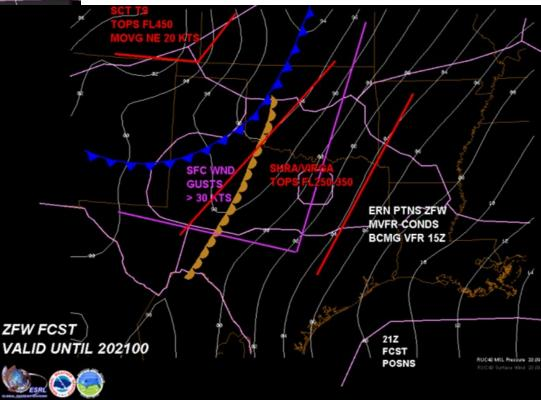


Overview of a Benign Weather Regime that Produced Weather Impacts to ZFW ARTCC June 20, 2011

Morning operations brief of airspace conditions indicated strong low level wind impacting diagonal runways to DFW reducing acceptance rates to 90 vs 126 rate. Mention of Virga / showers to the West of D10 TRACON between 1100 and 2100z that could produce moderate turbulence as well as departure and arrival impacts to ZFW flows.



ZCZC FTWALGDFW TTAA00 KFTW 201101

WEATHER BRIEFING 1100Z MON JUN 20 2011

DFW TRACON FCST VALID UNTIL 20Z 18022G30KT P6SM SCT025 SCT150 FM201500 18025G35KT P6SM SCT150

OCNL MOD TURB SFC-100. CROSSWINDS ON 13L/R 20-25 KTS. OCNL MVFR CIGS THRU 14Z.

WX

NNNN

Updated D10 forecast added ceilings and SHRA/TS West of D10 as impacts to operations. Initial D10 forecast indicating Virga induced turbulence and crosswind impacts.

ZCZC FTWALGDFW TTAA00 KFTW 201239


WEATHER BRIEFING 1238Z MON JUN 20 2011 >>>>AMENDED<<<<< DFW TRACON FCST VALID UNTIL 20Z 18022G30KT P6SM SCT025 SCT150 TEMPO 2012/2014 BKN025 FM201500 18025G35KT P6SM VCTS SCT150CB

OCNL MOD TURB SFC-150. CROSSWINDS ON 13L/R 20-25 KTS. OCNL MVFR CIGS THRU 14Z. SCT SHRA/ TS DVLPG W OF AREA MOVG NEWD. TOPS FL250-400. PCPN HI BASED WITH MOD TURB EXPCD BLW. EXPECT IMPACTS WITH W DEPS AND JEN AND UKW ARRIVALS THRU 15Z.

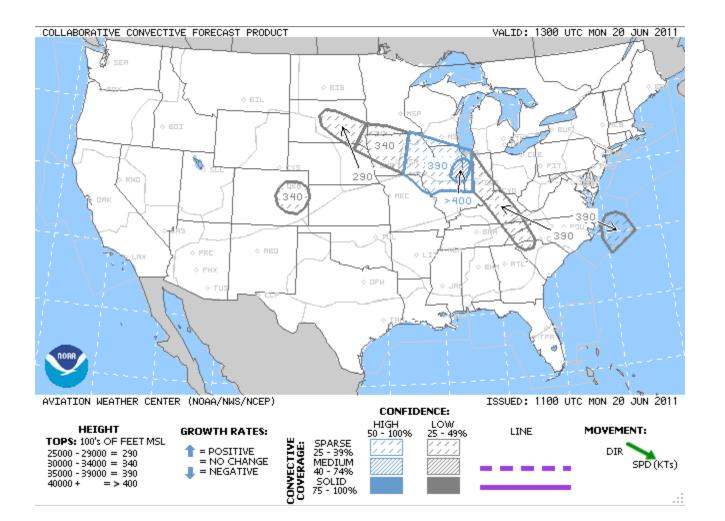
WX

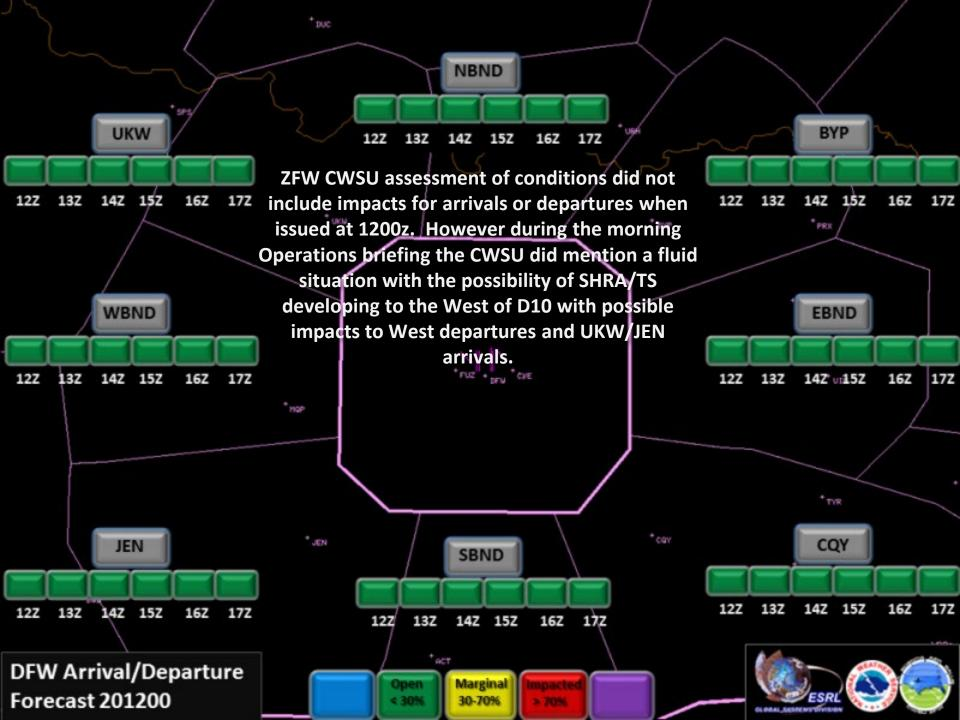
NNNN

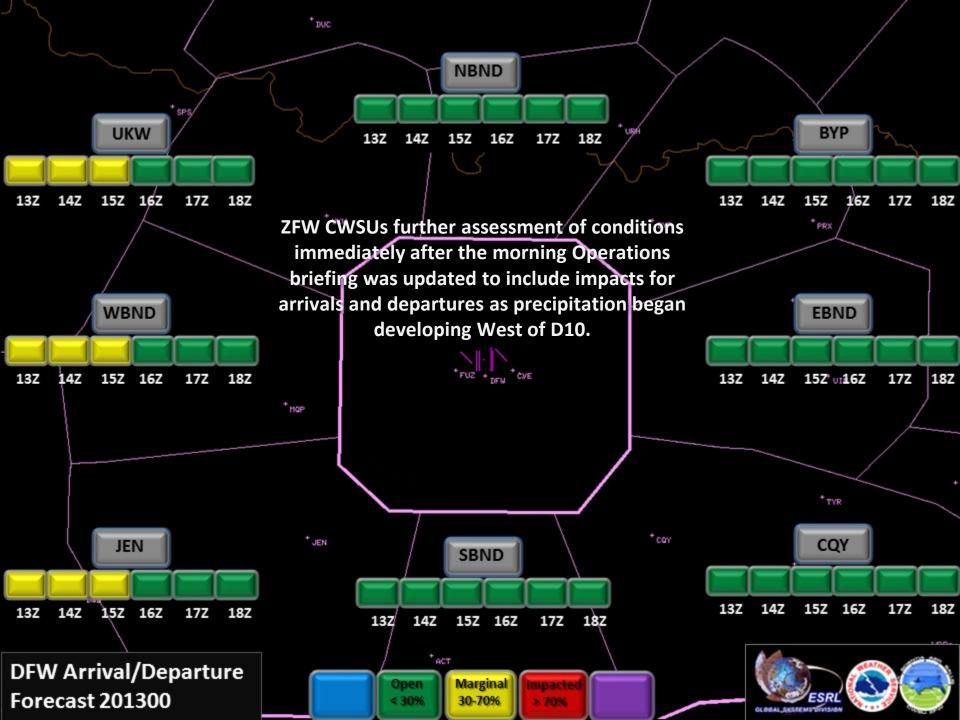
Impact based graphical D10 forecast added ceiling impacts/crosswind/TS West of D10 as impacts to operations.



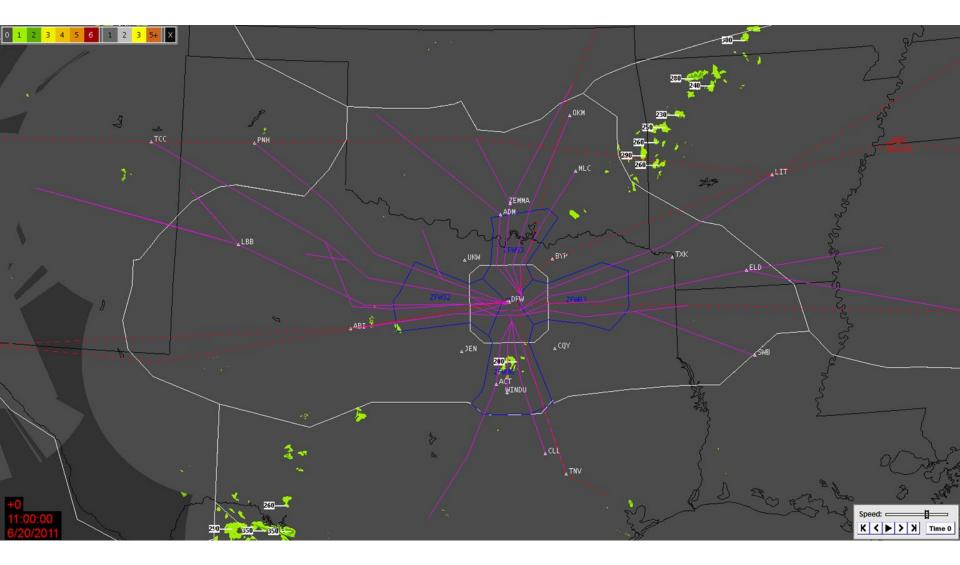
The 1100z issuance of the CCFP did not contain any impacts to local D10 or ZFW Operations.



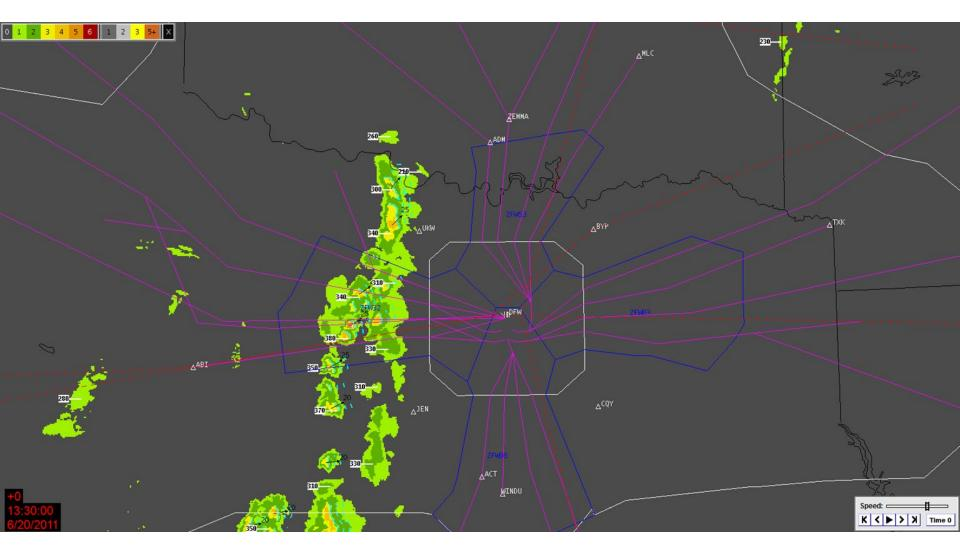




CIWS imagery at 11:00z 6/20/11 indicated only an isolated SHRA West of D10.



CIWS imagery at 13:30z 6/20/11 indicated fairly rapid development of elevated SHRA/TS West of D10



NEXRAD GR Analyst imagery at 12:52z 6/20/11 indicated narrow broken line of mainly elevated SHRA/TS West of D10. Virga bases were around 090-150 as noted in circled area of 3D rendering with most convective elements at or below 40 dBZ.

DUC

LZZ

14.9°/ 127.49 nm ND

LLC

50 kft

40 kft

30 kft

20 kft

10 kft

९+7@ द्दद ८ **= H ⊽**र्!

CDS

GTH

SJT KSJT

i0 kft

0 kft

0 kft

0 kft

) kft

18011 ft 34.589546, -98.592422 Next Update: 0:13

- U ×

Site: KDYX VST: 06/20/2011 12:52:44.Z

Prod: 06/20/2011 12:52:42 Z VCP: 21

Tilt 0.533* Select Produc BB
BB
BB
C
C
C
C
C
C
C
C
C
C
C
C
C
C
C
C
C
C
C
C
C
C
C
C
C
C
C
C
C
C
C
C
C
C
C
C
C
C
C
C
C
C
C
C
C
C
C
C
C
C
C
C
C
C
C
C
C
C
C
C
C
C
C
C
C
C
C
C
C
C
C
C
C
C
C
C
C
C
C
C
C
C
C
C
C
C
C
C
C
C
C
C
C
C
C
C
C
C
C
C
C
C
C
C
C
C
C
C
C
C
C
C
C
C
C
C
C
C
C
C
C
C
C
C
C
C
C
C
C
C
C
C
C
C
C
C
C
C
C
C
C
C
C
C
C
C
C
C
C
C
C
C
C
C
C
C
C
C
C
C
C
C
C
C
C
C
C
C
C
C
C
C
C
C
C
C
C
C
C
C
C
C
C
C
C
C
C
C
C
C
C
C
C
C
C
C
C
C
C
C
C
C
C
C
C
C
C
C
C
C
C
C
C
C
C
C
C
C
C
C
C
C
C
C
C
C
C
C
C
C
C
C
C
C
C
C
C
C
C
C
C
C
C
C
C
C
C
C
C
C
C
C
C
C
C
C
C
C
C
C
C
C
C
C
C
C
C
C
C
C
C
C
C
C
C
C
C
C
C
C
C
C
C
C
C
C
C
C
C
C
C
C
C
C
C
C
C
C
C
C
C
C
C
C
C
C
C
C
C
C
C
C
C
C
C
C
C
C
C
C
C
C
C
C
C
C
C
C
C
C
C
C
C
C
C
C
C C VILD BV SRV C EOSH S₩ C MEHS O KD

> ET. C NROI O HO

Select Tilt 0.5*

<u>1</u>9.5*

Warnings

🔽 Flash Flood - 5 Thunderstorm - 6 ▼ Tornado · 0

Product Details:

Max: 63.0 dbz Az: 256.8* Ran: 10.5 nm

KCM AEW

CPT

Π

GKY

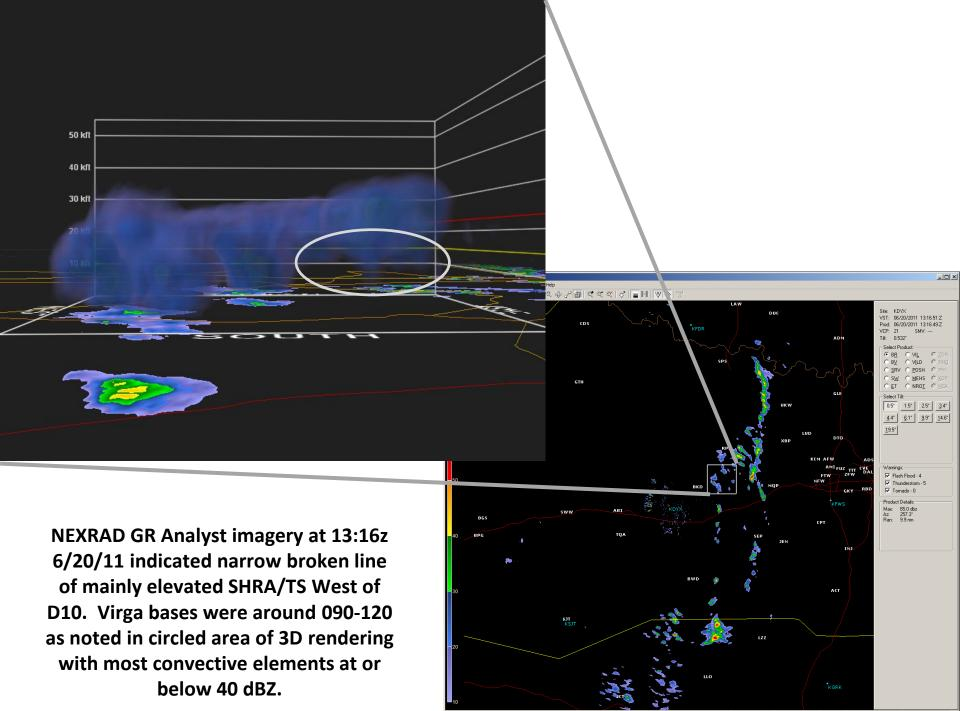
INJ

KEWS

KGRK

SMV: ----

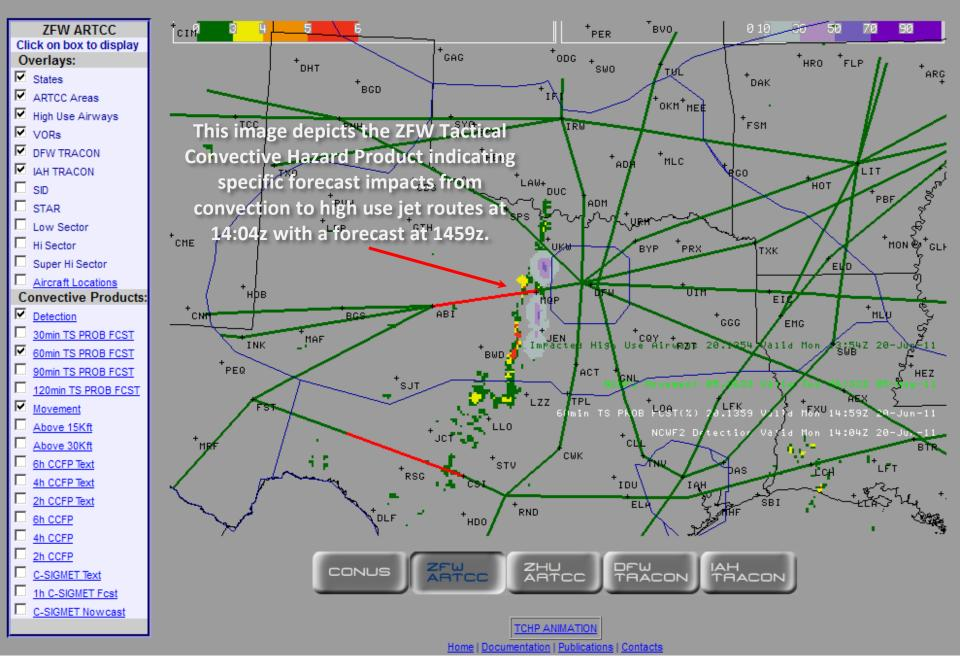
1.5° 2.5° 3.4° <u>4.4</u>° <u>6.1</u>° <u>9.9</u>° <u>14.6</u>°

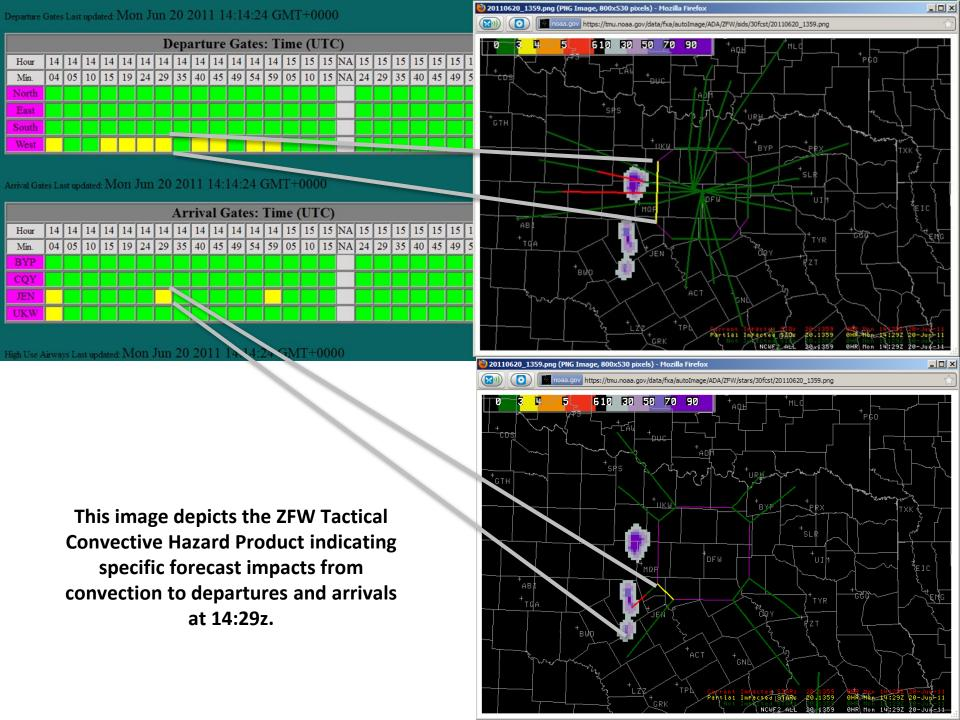


328.1º/ 146.06 nm ND 22411

22411 ft 34.594231, -100.816460 Next Update: 0:30

Tactical Convective Hazards Product Viewer





	E	SIS Display - Connected TPCOPS a	s: [ZFW_TMU] - 20 Ju	n 2011 1349	_ = ×
Rate	Duals	Programs			
DFW S4 VFR 090 📃		GDP: ORD MDW			
DAL S2 VFK 030					
Providing					
		LNK FOD DBQ JVL BULLZ1-	D1600-ADV048		
	NE 1210-1530 ZKC:Z				
	101 STL BDF BAE POL				
	BOS/PHL/TEB- VUZ PI	YBK-ADVY039			
RERTE DEN-ZFW-TBE	GO QUAIL6/1500				
DEN 15MIT JETS PER	OUTE 1330-1500 Z	DV:ZFW,ZHU,ZAB			
		IM, HSV, TYS AOB FL330 JET:	S RSTN CANCELL	ED ZME:ZFW	
IAH TORNN 10MIT 133	30-1415 ZHU:ZFW				
CLT VUZ 30MIT 120	00-1400 ZME:ZFW				
Receiving				D10	
				1 W OTG 10 MIT	
				DAL-JEN-X KNEAD@090 XCPT SWA	
	ations included red			CFK-ORD	
DIUrestri	ctions included red	uced rate due			
to crosswi	nds on the diagona	I runways and			
convect	tion West of the TR	ACON as of			
13:49z,	both are highlighte	d by the red			
	ovals.				
	014131				

