



The Blizzard of '78... Revisited



NOAA's National Weather Service



Historic Nor'easters of the 20th Century

- Christmas Night Storm 1909
 - Severe coastal flooding
- Valentine's Day Storm 1940
- March 1956 Blizzard
 - *Etrusco* freighter washed ashore at Scituate
- February 1969
 - Record snowfall
- Blizzard of '78
- October 1991
- December 1992
- October 1996
 - Stream flooding
- April 1997







Two-Foot Snowfall Predicted For Area

Too Much! Even For New England

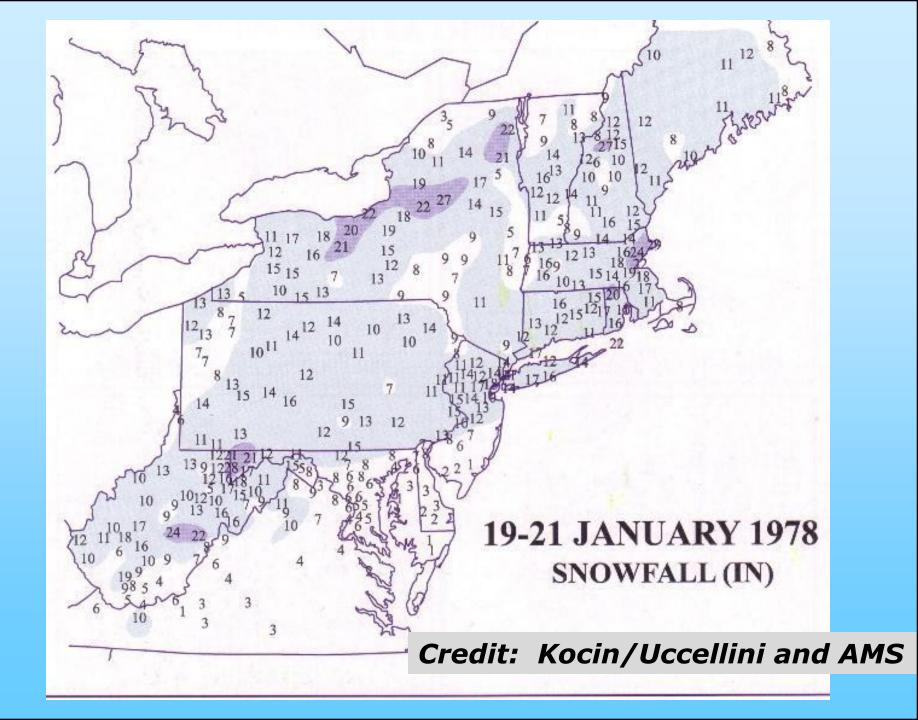
'T' Clogs, Closes; Captures 1000s

Saga Of The Snowbound 'T'

Are these headlines about the **Blizzard of '78**??



Friday, January 20, 1978



SNOWBOUND!

Front page of the Boston Globe Saturday, January 21, 1973...

> ...this poorly forecast storm set the stage for the ensuing disaster that followed two weeks later...



ROUTE 128, DEDHAM – FEBRUARY 1978



Credit: Boston Globe

Ingredients "in the mix" to create the Blizzard of '78

- Unusually strong high pressure over central Canada with very cold air, and nearly stationary high pressure over Greenland
- Astronomical high tides in early February 1978
 New moon, moon in "perigee", NE "fetch"
- Low pressure at the surface and aloft moved out of the Great Lakes to the mid Atlantic coast
- Cold Canadian air to the north, low pressure to the south and relatively warm ocean air mixed together to form "*The Blizzard*", which stalled off southern New England for nearly 36 hours



People line up for a bus ride in Providence, as the Blizzard of '78 starts to paralyze traffic




STOPPED IN THEIR TRACKS: Cars, trucks and rescue vehicles are stopped dead in their tracks on Route 195 East along the Washington Bridge in Providence





Stranded cars on Route 128



Route 128 near Great Blue Hill in Canton

Credit: Kocin/Uccellini & American Meteorological Society

NO EXIT: The scene on Route 95 near RI exits 21 and 22 shows the total obstruction of the interstate



Credit: Providence Journal

11/5

FOOTPRINTS WITH A MESSAGE: A street in Cranston, RI needs plowing The Boston Globe



Metro Region Credit: Boston Globe

Blizzard of '78 | STORM OF THE CENTURY

"I'll never forget

it. I was sitting in my living room when the waves and the wind were rocking the house. Then, this one wave hit. It was a sound like no other. It roared and whined like a siren. The house groaned and I knew it was time to get out.



- Ginny Deveau, whose home in the Beachmont section of Revere was destroyed by the storm. Homes in Scituate (above) took a similar beating.


Sea-ravaged houses along Peggoty Beach in Scituate

Sea-ravaged houses along Peggoty Beach in Scituate.

Credit: Boston Globe

(Globe aerial photo by Bill Brett)






= The Evening Bulletin Snow Edition Worst snow storm in R.I. history halts transit, strands thousands



Recard death rount in H.I. is eight Governor is told U.S. will send storm aid

Megalopolis staggers





Credit: Providence Journal

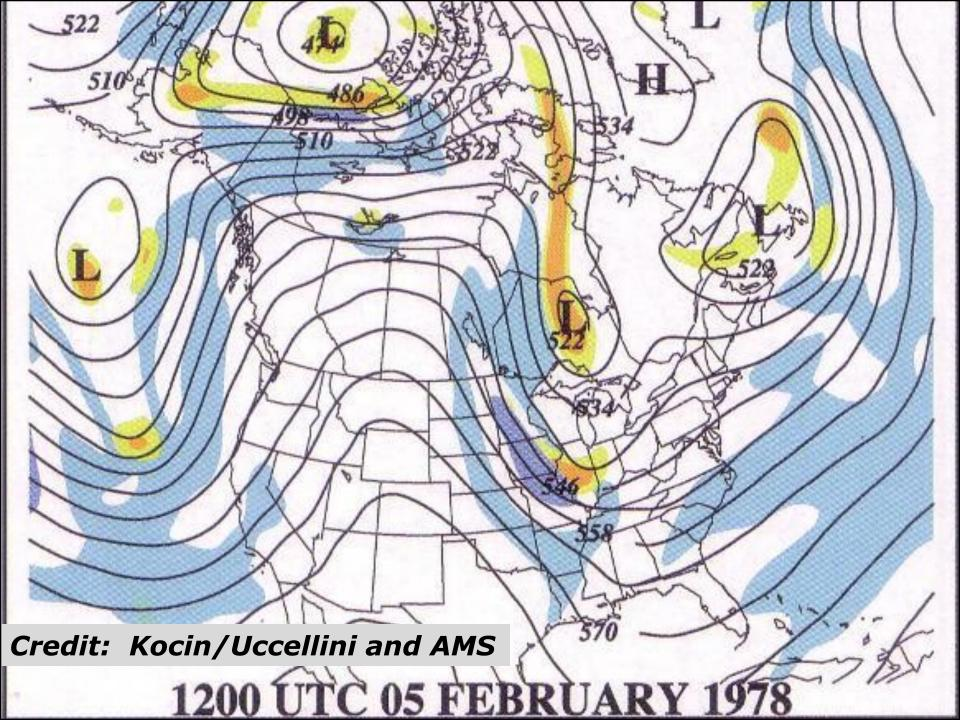


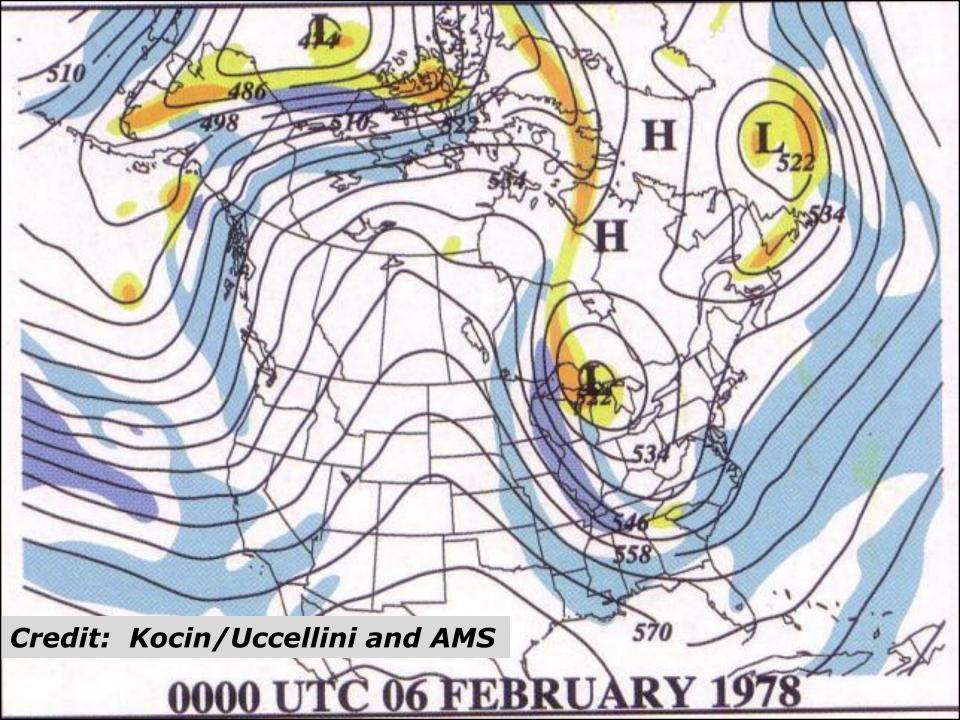
TO ALL DESIGNED A debail "Differ" data with a far line of the line at the statute state t

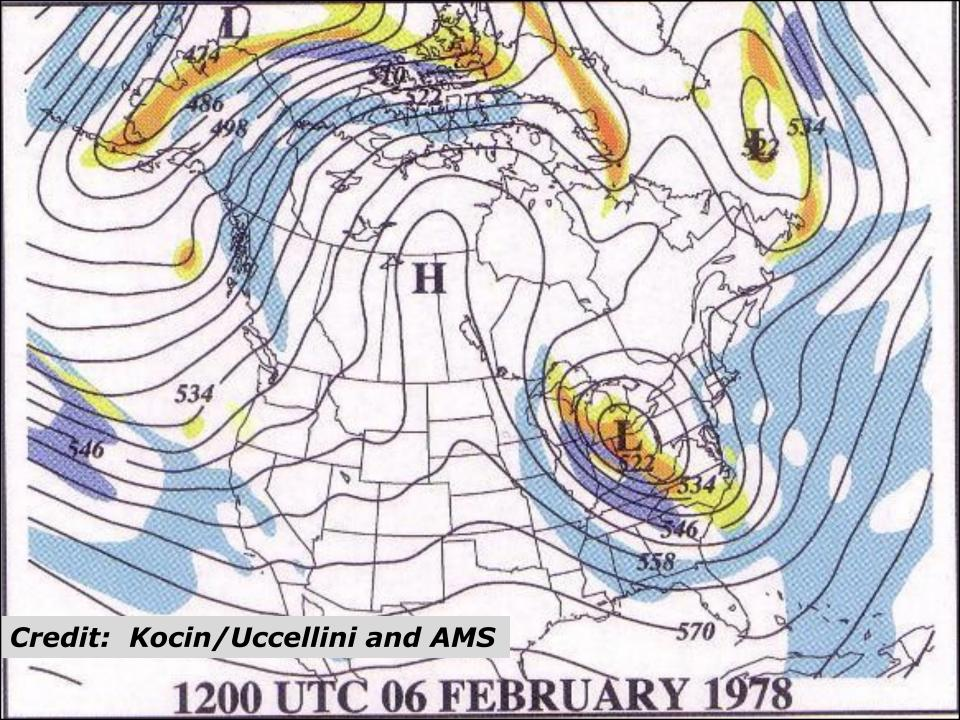
Garrahy declares state of disaster

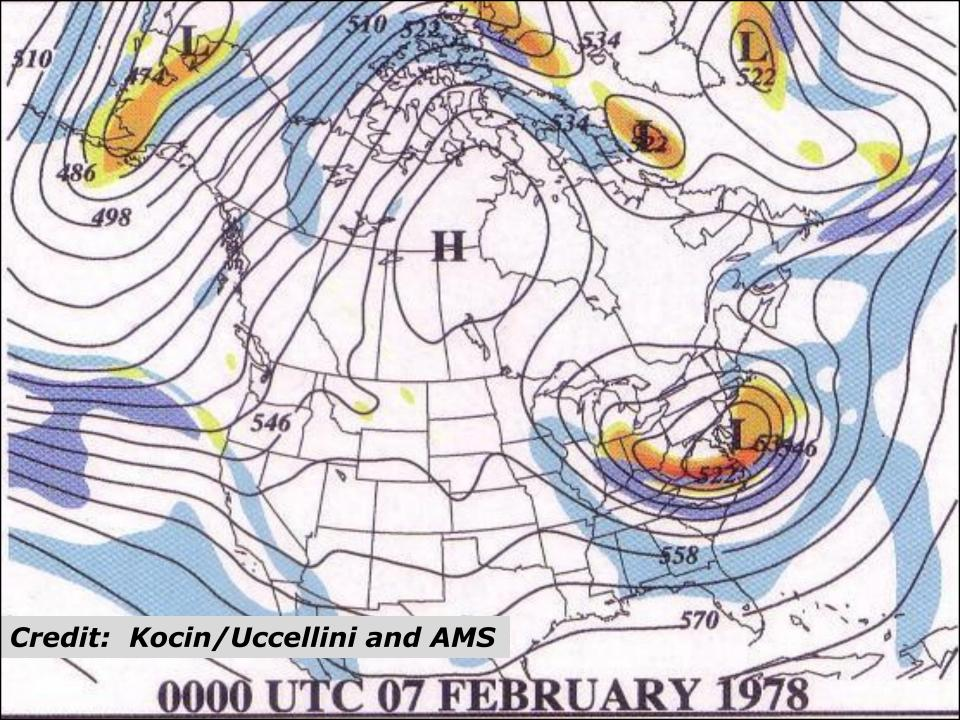
Innkeepers by chance, not choice

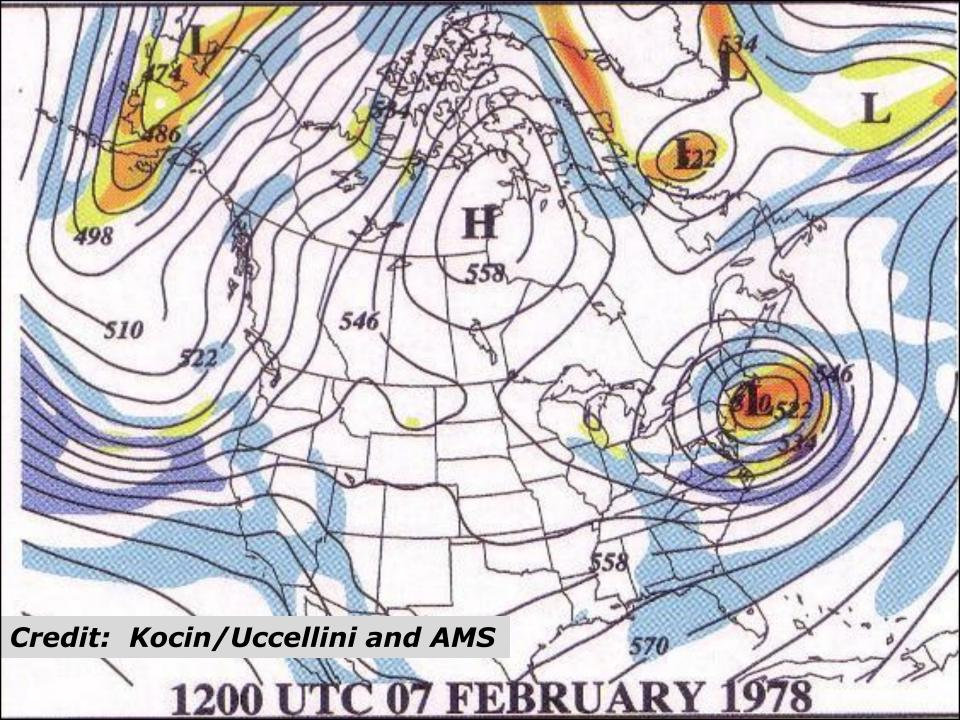
500 MB Heights and Upper-Level Winds 7 AM Feb 5 to 7 AM Feb 7



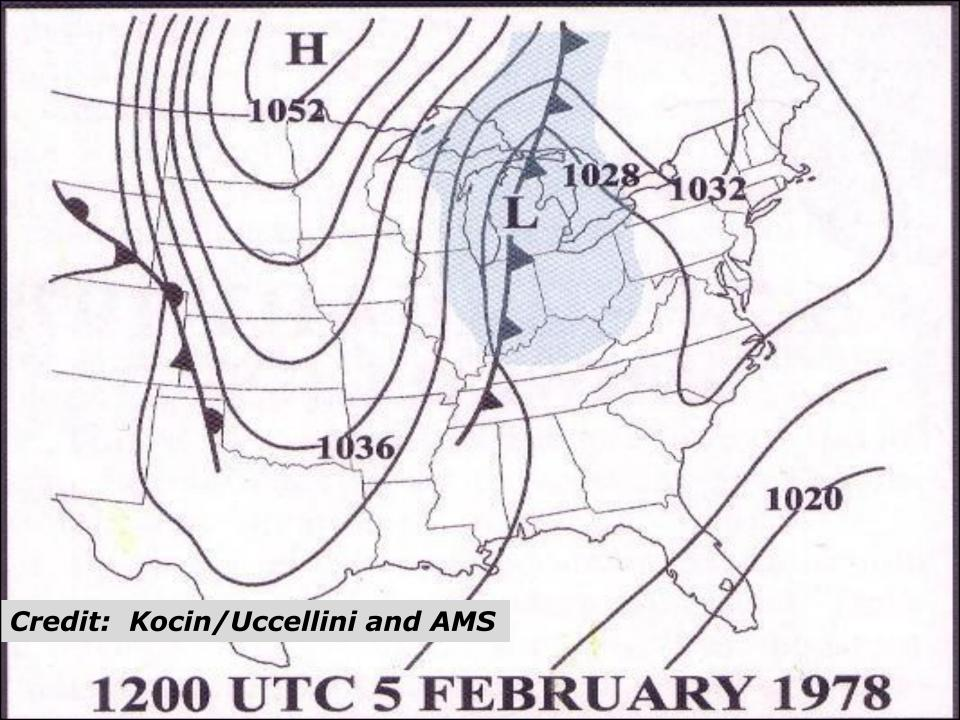


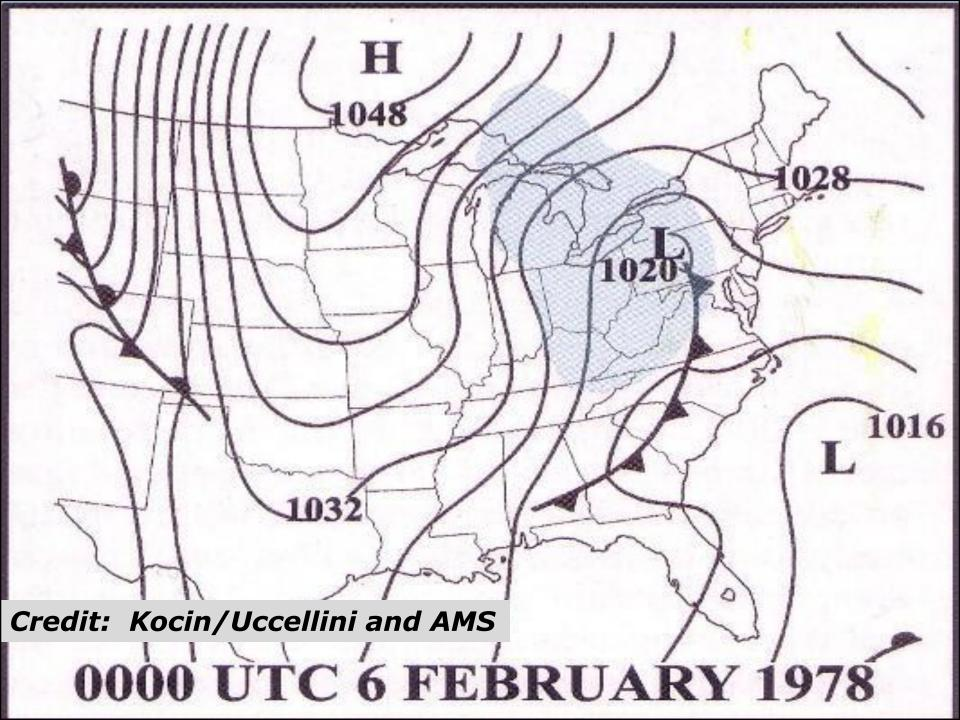


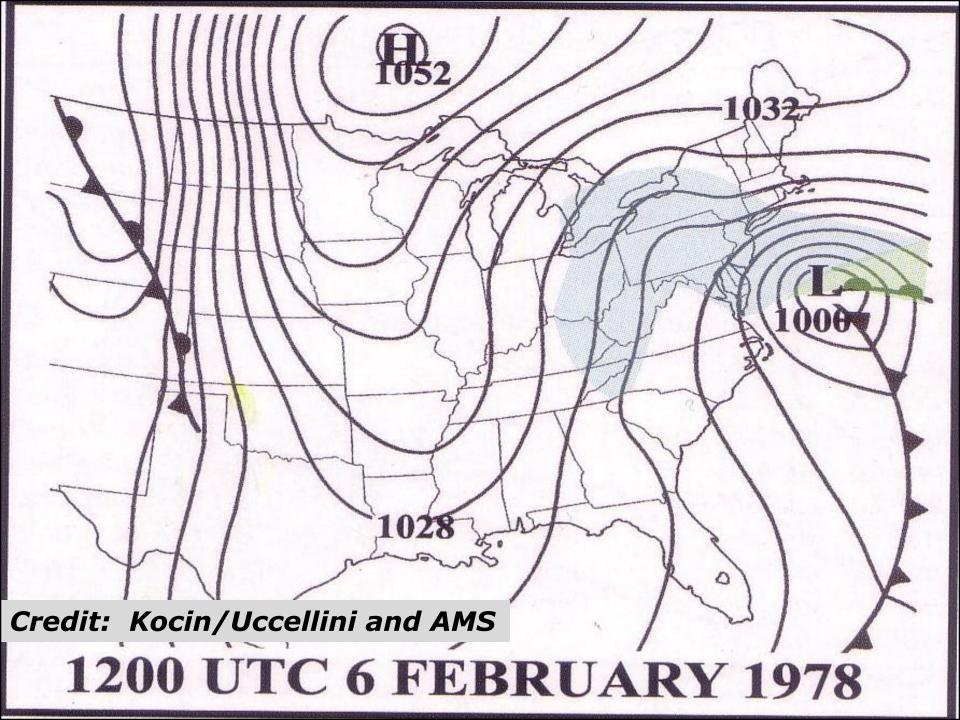


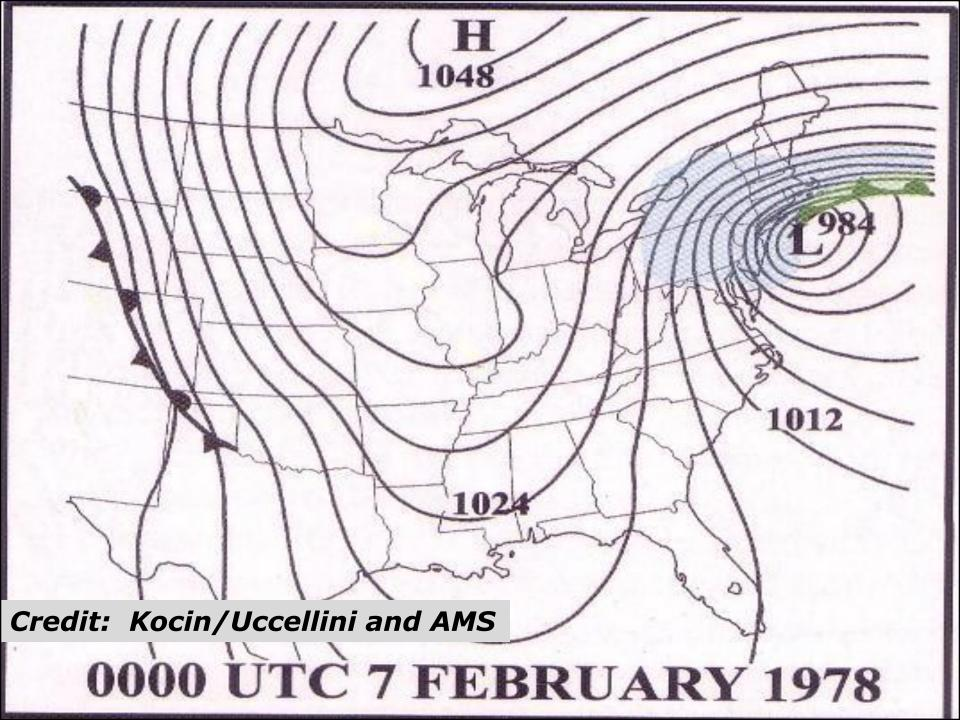


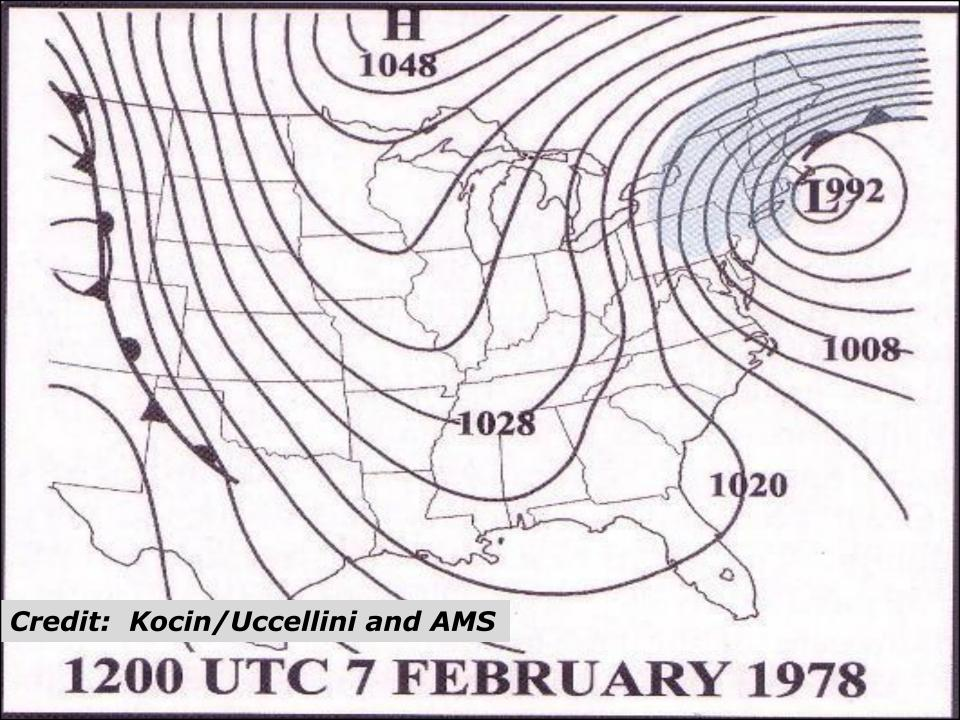
Surface Weather Analysis 7 AM Feb 5 to 7 AM Feb 7















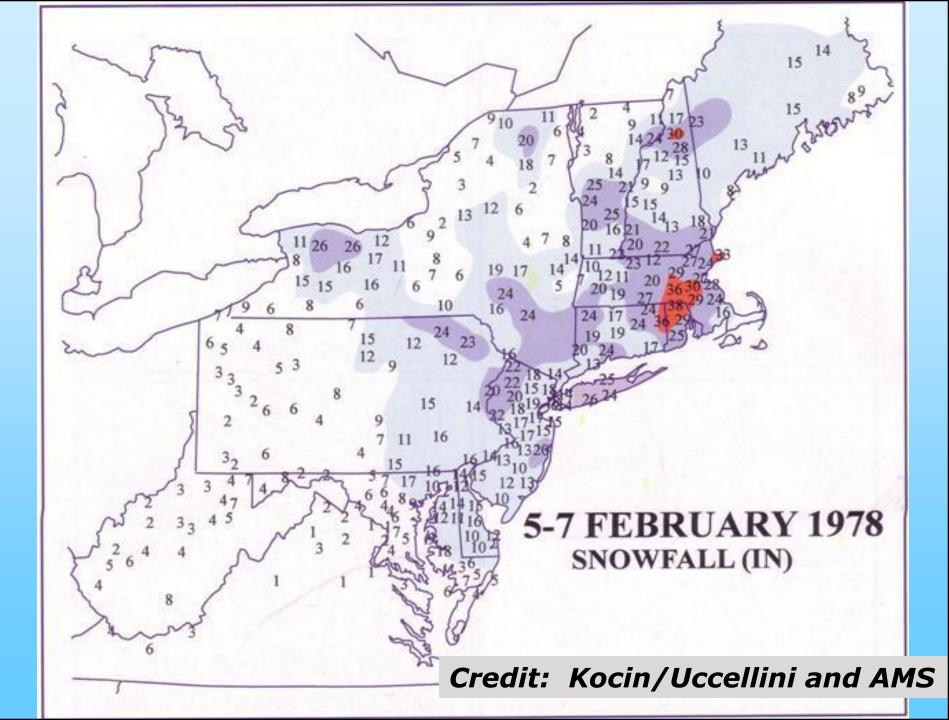


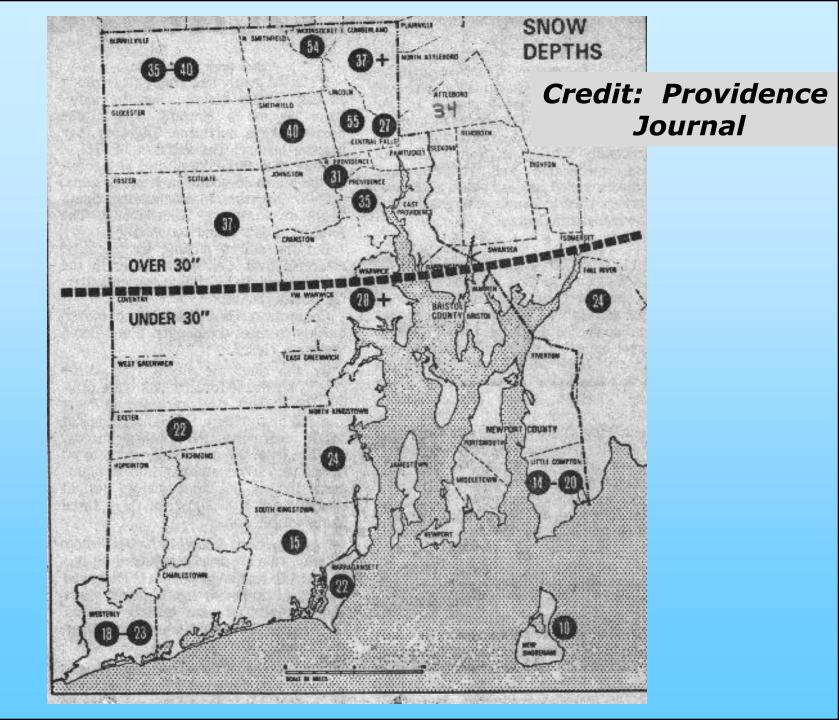


Snowfall Amounts



- Woonsocket, RI 38.0" (official)
- Rockport, MA 32.5"
- Providence, RI 27.6"
 - 24 hour snow record 27.3" 10AM Mon-Tue
- Boston, MA 27.1"
 - 24 hour snow record 23.6" 7 PM Mon-Tue
- Worcester, MA 20.2"
- Hartford, CT 16.9"
- Snowfall rates -- up to 3 inches per hour
 The month's only measurable snowfall!!!







Blizzard Bits



- The Blizzard was forecast remarkably well <u>several</u> <u>days in advance</u>
 - Winter Storm Watch issued early Sunday morning (30 hrs in advance)
 - Heavy Snow Watch issued Sunday afternoon
 - Warnings issued early Monday morning
 - "Near blizzard conditions" forecast 15 hours in advance
- Many people stranded on roads because the onset of heavy snow occurred slightly later than predicted
- People were skeptical of the warnings issued, following a series of inaccurate forecasts the preceding month



Blizzard Bits



- The only Blizzard in Boston (since 1961) to verify on a "sustained" wind of 35 mph for 3 hours or more: 2/6/78 2 PM - 6 PM EST
- Storm lasted nearly 36 hours and paralyzed the entire region for a week
- Deepest Weather Service listed unofficial snowfall: 55 inches (Lincoln, RI) -- Snow drifts as high as 27 feet
- Strongest wind gusts
 - Boston -- 79 mph and Chatham -- 93 mph



Blizzard Bits



- Cars abandoned on Routes 95, 195, 146 in greater Providence: 1,950
- Cars stranded along Route 128: 3,500
- Homes destroyed in New England: 2,000
- People in storm shelters (N.E.): 10,000 +
- Total lives claimed by the storm (N.E.): 99 (73 in MA, 26 in RI from American Red Cross)
- Tides about 4 feet above normal, then waves driven onshore up to 12 feet on top of that!
- Total cost of damage (N.E.) \$1 billion

FALL RIVER: An aerial view of downtown Fall River on the morning after the snow stopped

Courtesy: Andrew Dickerman Providence Journal




LONG DISTANCE: There are long distance phone calls, and there are long distance phone calls. This woman reached into a phone booth on Broad Street, Providence, and made it the hard way. Of course, there was a reason for it ... the booth was filled with snow.

- Bob Emerson Copyright © 1998 The Providence Journal Company









Seems to be a problem at the Rhode Island border... Route 195 Westbound, after the Blizzard

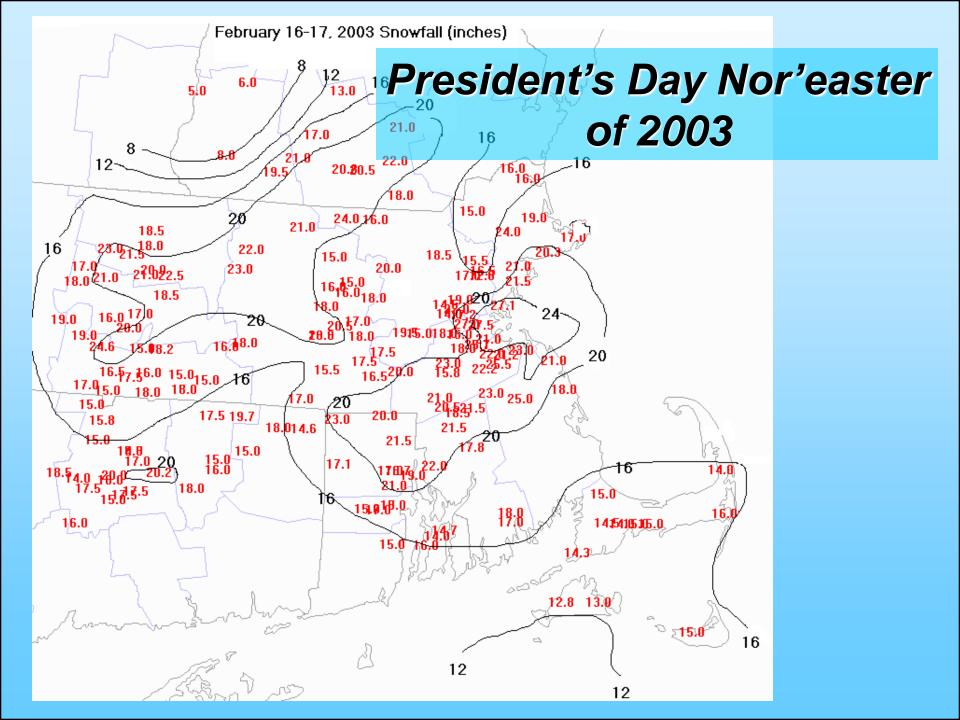
Quincy Bay and Wollaston Beach

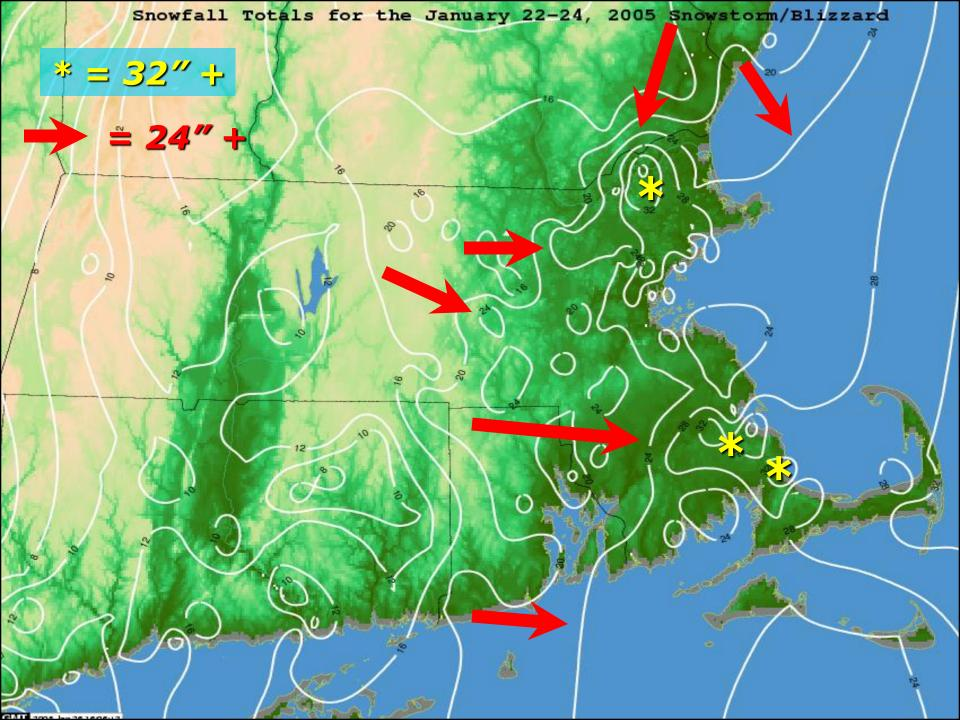


Scenes from Quincy...

A dog... looking for his *favorite* fire hydrant!

Comparisons to other Historic Storms since 1978





A Comparison of Storms

The Blizzard of '78

- Record snows for several locations (BOS, PVD)
- Officially 38" snowfall with large area of 30+"
- Devastating high tides for
 FOUR tide cycles (2 days)
 with continual onshore flow
- MAJOR coastal flooding
- Storm stalled off coast and developed into strong storm, 30+ hour snow duration
- Hurricane force wind gusts

- President's Day Nor'easter of '03
- Top 10 historic snowfalls for BOS, PVD, ORH and Blue Hill
- Large area of 20+" snow fall across eastern and north central MA (28" Rockport)
- Astronomical high tide, but only one cycle (12 hours)
- Minor coastal flooding
- Fast moving "weak" storm, ended within 24 hours
- 47 mph peak wind gust

Blizzard of '05

- Fast moving intensifying storm
 - Steadily moved eastward well south of New England
- Snowfall
 - Top 10 historic snowfall BOS, PVD, ORH, Blue Hill
 - Snowfall ended in about 20-24 hours
 - Comparable amounts as opposed to Blizzard of '78 and President's Day, but *in a shorter time*
- Coastal Flooding
 - Not as devastating as the '78 Blizzard due to fast movement, though most east coastal locations reported minor flooding
 - Only one tide cycle affected on astronomical high tide
- Wind
 - Hurricane force wind gusts across several areas of eastern MA and RI

Stormy Conditions in Back Bay

Credit: Hayden Frank WFO BOX

Scenes from the Blizzard of '05





Greater Boston Area Photos received by WFO Taunton from local citizens



Plymouth, MA Credit: Bob Ferioli





Cape Cod Aftermath Credit: Barry Donahue Cape Cod Voice





Credits

- Northeast Snowstorms, by Paul J. Kocin and Louis W. Uccellini; American Meteorological Society (AMS), Meteorological Monograph Volume 32 Number 54 in two volumes, 2004
- DOC Natural Disaster Survey Report 78-1, Northeast Blizzard of '78, DOC/NOAA publication
- Boston Globe and Boston Herald American
- Providence Journal
- Worcester Sunday Telegram
- Warwick Beacon (RI)
- Patriot Ledger, Quincy, MA
- Archival records at NWS Taunton
- Cape Cod Times & Cape Cod Voice





