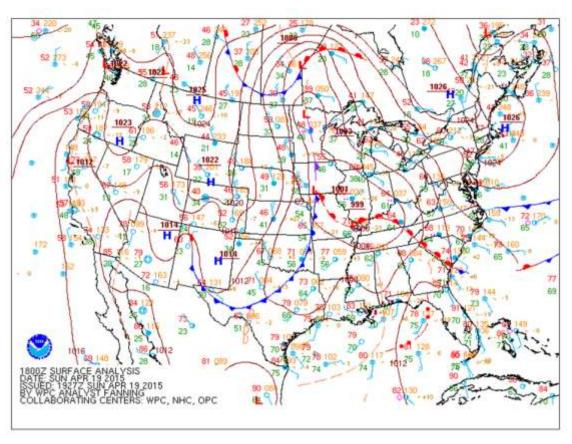
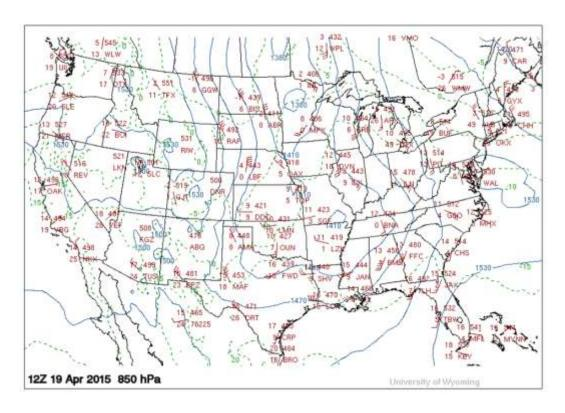
April 19, 2015, Damaging Wind Event

On Sunday, April 19, 2015, an upper level disturbance advanced into an environment featuring sufficient instability, shear and helicity to support severe weather. These factors combined to produce an organized complex of thunderstorms known as a Quasi-Linear Convective System (QLCS) which produced straight-line wind damage at numerous locations across southeast Georgia and southeast South Carolina between 3 and 630 pm EDT. Strong winds continued across adjacent coastal waters as the QLCS pushed offshore during the evening.

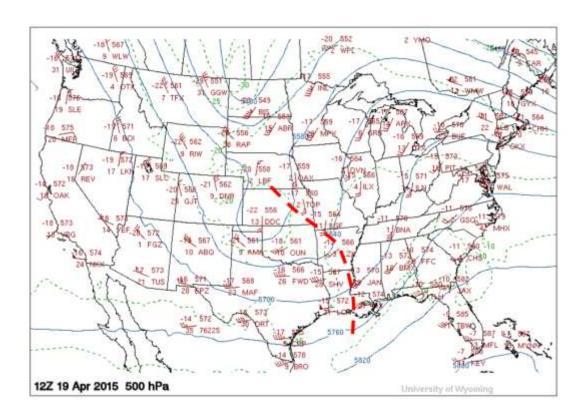


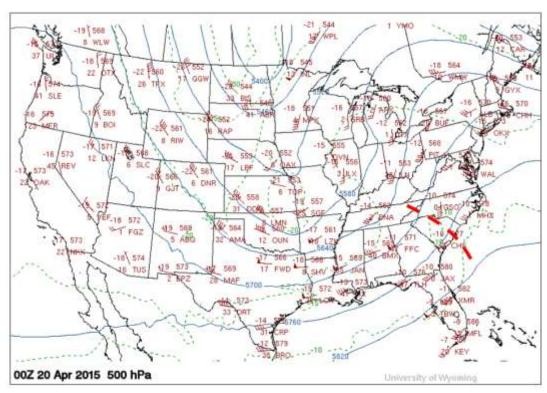
The WPC surface analysis for 18Z (2 pm EDT) depicting a warm front draped across the region. The QLCS initially developed within the upstream warm sector along the Gulf Coast and then advanced toward the east/northeast, impacting a wide swath of the Southeast.



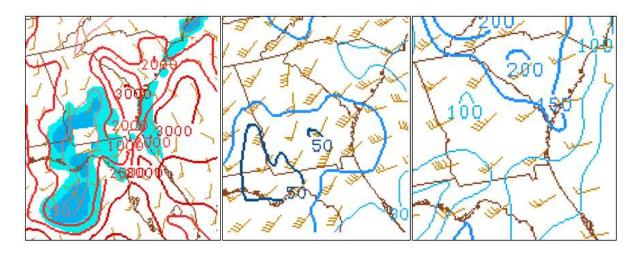


Morning and evening 850 mb observations and analysis. The Southeast resided within the moist, cyclonic circulation centered on low pressure which advanced from the mid Mississippi River Valley toward the lower Great Lakes.





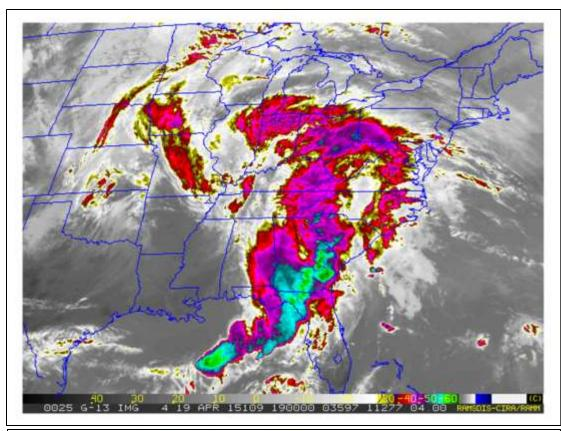
Morning and evening 500 MB observations and analysis. The upper level disturbance denoted by the red dashed line was a key component of this severe weather event.

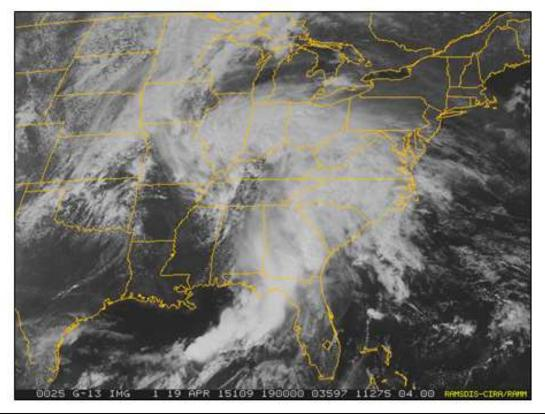


19Z (3 pm EDT) Storm Prediction Center Mesoanalysis depicting sufficient instability (left panel), shear (middle panel) and low-level helicity (right panel) to support organized severe thunderstorms, including supercells.



As a result of this environment and the approaching upper level disturbance, SPC issued Tornado Watch #79 which included much of our region (Berkeley and Charleston Counties and adjacent coastal waters were added to this Watch later).

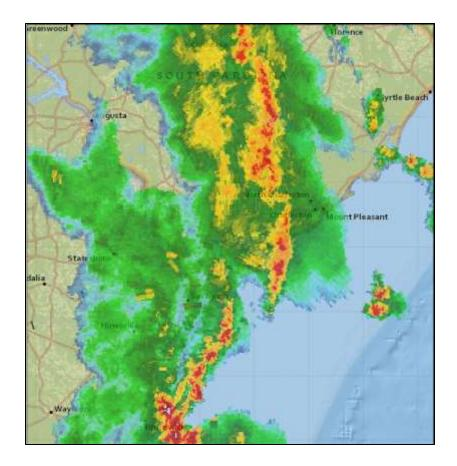




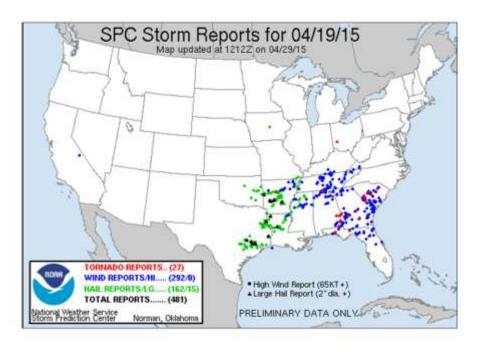
Infrared and visible satellite imagery taken at 19Z (3 pm EDT).







Radar (base reflectivity, 0.5 degrees elevation) imagery from 3 pm, 4 pm and 6 pm EDT.



SPC map of severe weather reports for April 19, 2015.

PRELIMINARY LOCAL STORM REPORT...SUMMARY NATIONAL WEATHER SERVICE CHARLESTON SC 1118 PM EDT SUN APR 19 2015

TIME	EVENT	CITY LOCATION	LAT.LON
DATE	MAG	COUNTY LOCATION ST	SOURCE
	REMARKS		

0318 PM TSTM WND DMG COLLINS 32.18N 82.10W 04/19/2015 TATTNALL GA 911 CALL CENTER

TATTNALL COUNTY WARNING POINT REPORTED POWER LINES DOWN AT 6008 HWY 292. TIME ESTIMATED BASED ON RADAR.

0318 PM TSTM WND DMG 1 ESE COLLINS 32.18N 82.09W 04/19/2015 GA 911 CALL CENTER

TATTNALL COUNTY WARNING POINT REPORTED POWER LINES DOWN AT HWY 292 AND OLD COLLINS MANASSAS RD. TIME ESTIMATED BASED ON RADAR.

0323 PM TSTM WND DMG 5 SSE DONALD 31.76N 81.81W 04/19/2015 LONG GA 911 CALL CENTER

LONG COUNTY WARNING POINT REPORTED A TREE DOWN ACROSS THE ROAD OFF US 301 AT JONES CREEK LOOP. TIME ESTIMATED BASED ON RADAR.

0333 PM TSTM WND DMG WALTHOURVILLE 31.77N 81.63W 04/19/2015 LIBERTY GA PUBLIC

NUMEROUS TREES DOWN ACROSS ROUTE 84.

0349 PM TSTM WND DMG MILLHAVEN 32.93N 81.65W 04/19/2015 SCREVEN GA 911 CALL CENTER

WARNING POINT REPORTED 3 TREES DOWN IN THE NORTHERN PORTIONS OF THE COUNTY.

0350 PM TSTM WND DMG STATESBORO 32.45N 81.78W 04/19/2015 BULLOCH GA 911 CALL CENTER

SEVERAL TREES AND LARGE LIMBS DOWN IN STATESBORO... WEST OF STATESBORO... AND SOUTH OF STATESBORO.

0409 PM TSTM WND DMG BURROUGHS 31.97N 81.24W 04/19/2015 CHATHAM GA EMERGENCY MNGR

EMERGENCY MANAGER REPORTED POWER LINES DOWN AT THE INTERSECTION OF CHEVIS ROAD AND WILD HERON ROAD.

0411 PM 04/19/2015		1 ENE BURROUGHS CHATHAM		
	BROADCAST MEDIA BOULEVARD IN GEO	REPORTS TREE DOWN O	N KIN	G GEORGE
0411 PM 04/19/2015		1 NNE BURROUGHS CHATHAM		31.99N 81.24W EMERGENCY MNGR
	TREE DOWN REPORT	ED AT 1500 BLOCK OF	GROV	E POINT ROAD.
0421 PM 04/19/2015		1 S MONTGOMERY CHATHAM		
	EMERGENCY MANAGE BLOCK OF BEAULIE	R REPORTED POWER LI U AVENUE.	NES D	OWN AT THE 400
0422 PM 04/19/2015		1 W SANDFLY CHATHAM		
	EMERGENCY MANAGE AT THE 8500 BLOC	R REPORTED POWER LI K OF KENT DRIVE.	NES D	OWN AND ON FIRE
0425 PM 04/19/2015	FUNNEL CLOUD	SPRINGFIELD EFFINGHAM	GA	32.37N 81.38W TRAINED SPOTTER
		R REPORTED SMALL FU ISSIPATING OVER SPR		
0430 PM 04/19/2015	TSTM WND DMG	ALLENDALE ALLENDALE	SC	33.01N 81.31W 911 CALL CENTER
	TREES DOWN ON RAYZOR ROAD NEAR ROUTE 301.			
0430 PM 04/19/2015	TSTM WND DMG	RINCON EFFINGHAM	GA	32.30N 81.24W PUBLIC
	STRONG WINDS SPLIT A LARGE TREE IN TWO.			
0430 PM 04/19/2015 HIGHWAYS	TSTM WND DMG	2 W ULMER ALLENDALE	SC	33.10N 81.25W DEPT OF
	HIGHWAY PATROL R ONE MILE OFF OF	EPORTED TREE DOWN O	N WEL	LS BRANCH ROAD
0431 PM 04/19/2015	TSTM WND DMG	1 N SCOTIA HAMPTON	SC	32.69N 81.24W 911 CALL CENTER
	WADNING DOINT DE	סרסשבר אווושדסוב שסב	EG D0	WN ON HICHWAY

WARNING POINT REPORTED MULTIPLE TREES DOWN ON HIGHWAY 321 BETWEEN ESTILL AND GARNETT.

0432 PM	TSTM WND DMG	3 W BELLINGER HILL	AREA 32.15N 81.05W
04/19/2015		JASPER	SC LAW ENFORCEMENT

SC HIGHWAY PATROL REPORTS A TREE DOWN AND IN THE ROADWAY ON HW-315 NEAR HW-17. TIME ESTIMATED FROM RADAR.

0435 PM TSTM WND DMG 2 WNW BELLINGER HILL AR 32.17N 81.03W 04/19/2015 JASPER SC LAW ENFORCEMENT

SC HIGHWAY PATROL REPORTS A TREE DOWN AND IN THE ROADWAY ON OKATIE HIGHWAY IN THE BELLINGER HILL AREA. TIME ESTIMATED FROM RADAR.

0437 PM TSTM WND DMG BRUNSON 32.93N 81.19W 04/19/2015 HAMPTON SC 911 CALL CENTER

WARNING POINT REPORTED MULTIPLE TREES DOWN IN BRUNSON.

0437 PM TSTM WND DMG 2 NW PINELAND 32.62N 81.19W 04/19/2015 JASPER SC LAW ENFORCEMENT

SC HIGHWAY PATROL REPORTS A TREE DOWN AND IN THE ROADWAY IN THE 300 BLOCK OF TYE BRANCH SPUR NEAR LEE LAWYER ROAD. TIME ESTIMATED FROM RADAR.

0438 PM TSTM WND DMG 5 SSE HARDEEVILLE 32.22N 81.05W 04/19/2015 JASPER SC TRAINED SPOTTER

TREE DOWN ACROSS ROUTE 170... JUST EAST OF ROUTE 17.

0442 PM TSTM WND DMG 1 WSW PRITCHARDVILLE 32.23N 80.98W 04/19/2015 BEAUFORT SC SOCIAL MEDIA

ONE TREE SNAPPED OFF AND PARTIALLY IN THE ROADWAY ON NEW RIVERSIDE DRIVE...NEAR ALSTON PARK...ABOUT 1 MILE SOUTH OF THE MAY RIVER ROAD AND HW-170 TRAFFIC CIRCLE. TIME ESTIMATED FROM RADAR.

0449 PM TSTM WND DMG 2 ESE SUN CITY 32.28N 80.92W 04/19/2015 BEAUFORT SC PUBLIC

TREE DOWN AND PORCH FURNITURE BLOWN ACROSS YARD IN THE 20 BLOCK OF ST SIMONS DRIVE.

0451 PM TSTM WND DMG 4 SW CUMMINGS 32.75N 81.04W 04/19/2015 HAMPTON SC 911 CALL CENTER

WARNING POINT REPORTED TREE DOWN ON HIGHWAY 278 NEAR JASPER COUNTY.

0451 PM TSTM WND DMG 3 S ALMEDA 32.78N 81.06W

04/19/2015	HAMPTON	SC	DEPT	OF
HIGHWAYS				

HIGHWAY PATROL REPORTED TREE DOWN AT THE INTERSECTION OF HIGHWAY 278 AND ROCK SPRING ROAD.

0457 PM TSTM WND DMG 2 NNW CALAWASSIE ISLAND 32.36N 80.87W 04/19/2015 JASPER SC DEPT OF HIGHWAYS

HIGHWAY PATROL REPORTED TREE DOWN AT THE INTERSECTION OF OKATIE HIGHWAY AND SNAKE ROAD.

0500 PM TSTM WND DMG 3 NNE GRAHAMVILLE 32.51N 80.94W 04/19/2015 JASPER SC LAW ENFORCEMENT

SC HIGHWAY PATROL REPORTS A TREE DOWN AND IN THE ROADWAY ON CLOVER CIRCLE NEAR THE INTERSECTION WITH BEES CREEK ROAD. TIME ESTIMATED FROM RADAR.

0519 PM TSTM WND DMG 5 ENE RUFFIN 33.03N 80.74W 04/19/2015 COLLETON SC DEPT OF HIGHWAYS

HIGHWAY PATROL REPORTED TREE DOWN AT THE INTERSECTION OF MOUNT CARMEL ROAD AND LIGHTSEY WAY.

0520 PM TSTM WND DMG 1 S SMOAKS 33.07N 80.81W 04/19/2015 COLLETON SC 911 CALL CENTER

A TREE DOWN ONTO ROUTE 21 NEAR MOUNT CARAMEL ROAD.

0538 PM TSTM WND DMG 2 ESE WALTERBORO 32.89N 80.63W 04/19/2015 COLLETON SC LAW ENFORCEMENT

SC HIGHWAY PATROL REPORTS A TREE DOWN AND IN THE ROADWAY ON CHARLESTON HIGHWAY NEAR THE INTERSECTION WITH SMOAK ROAD. TIME ESTIMATED FROM RADAR.

0548 PM TSTM WND DMG 3 WNW ROUND 0 32.95N 80.59W 04/19/2015 COLLETON SC DEPT OF HIGHWAYS

TREES ACROSS COOLERS DAIRY ROAD NEAR CHESTNUT ROAD.
TIME ESTIMATED BASED ON RADAR.

0615 PM TSTM WND DMG LADSON 32.99N 80.11W 04/19/2015 CHARLESTON SC 911 CALL CENTER

TREE DOWN ON A POWER LINE.

0616 PM 04/19/2015	TSTM WND DMG	2 SE LADSON CHARLESTON	SC	32.97N 80.09W 911 CALL CENTER
	TREE AND POWER I	LINES DOWN AT HIGHWA	AY 78	AND SHIPLEY
0617 PM 04/19/2015	TSTM WND DMG	6 SE SUMMERVILLE CHARLESTON	SC	32.96N 80.10W PUBLIC
		TALL OAK TREE FELL. JSING SLIGHT DAMAGE		
0620 PM 04/19/2015 DEPT/RESCUE		1 NNW GOOSE CREEK BERKELEY		
		N INTO AN ATTACHED (ME ESTIMATED BASED (-	
0624 PM 04/19/2015	TSTM WND DMG	3 S CROSS BERKELEY	SC	33.28N 80.16W 911 CALL CENTER
	TREES DOWN NEAR ESTIMATED FROM F	HIGHWAY 6 AND MOUNT	C OLIV	TET ROAD. TIME
0630 PM 04/19/2015		1 SW DON HOLT BRII CHARLESTON		
	SEVERAL TREES DO ESTIMATED BASED	OWN IN THE PARK CIRC ON RADAR.	CLE AF	REA. TIME
0843 PM 04/19/2015	MARINE TSTM WINI M49 MPH	39 SSE CENTENARY AMZ370		

BUOY 41004 GUSTED TO 43 KNOTS AT 843 PM EDT.