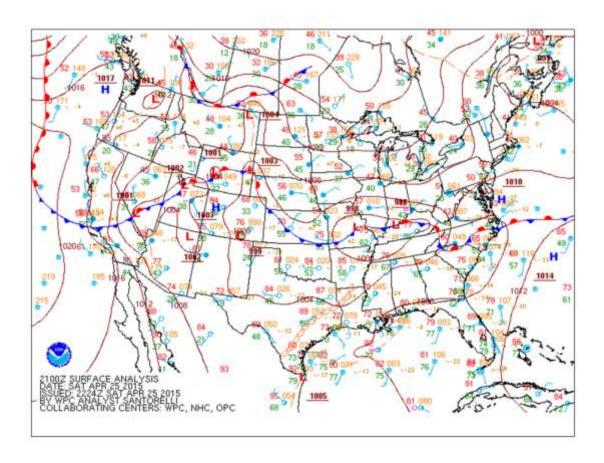
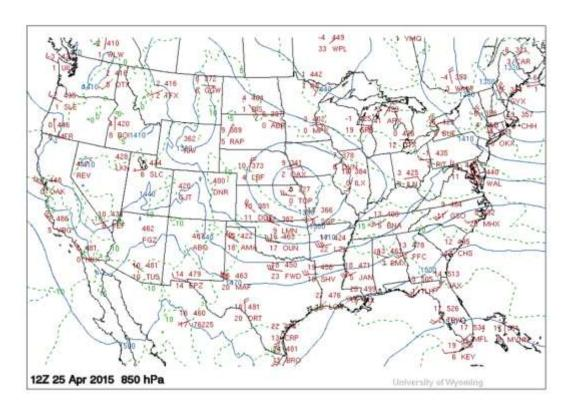
April 25, 2015, Damaging Wind Event

On Saturday, April 25, 2015, within an environment featuring sufficient instability, shear and helicity to support organized severe thunderstorms, an organized complex of thunderstorms known as a Quasi-Linear Convective System (QLCS) produced 50 reports of straight-line wind damage across southeast Georgia, especially in the Savannah area, between 8 and 10 pm EDT. Especially impressive, a bow echo produced a wind gust to 81 mph at the Savannah International Airport at 901 pm, and a gust to 91 mph was measured at a Georgia Port facility near Savannah.

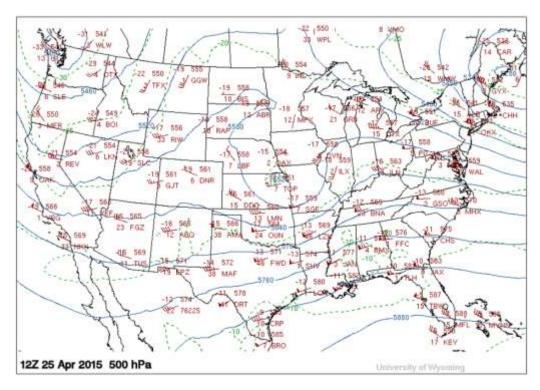


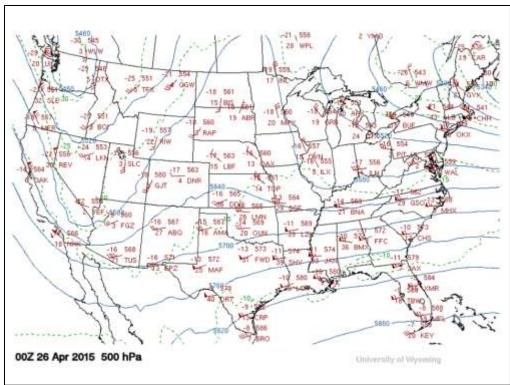
The WPC surface analysis for 21Z (5 pm EDT). The region was situated within a warm, moist air mass south of a stationary front.



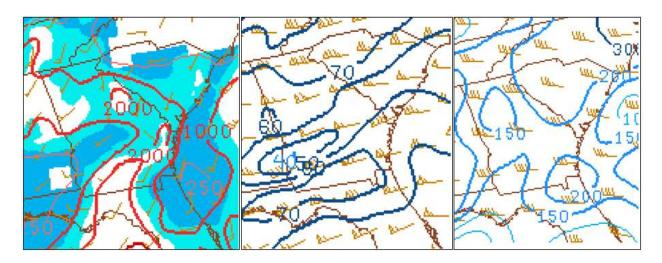


Morning and evening 850 mb observations and analysis. A belt of enhanced winds increased the potential for damaging winds over the Southeast.





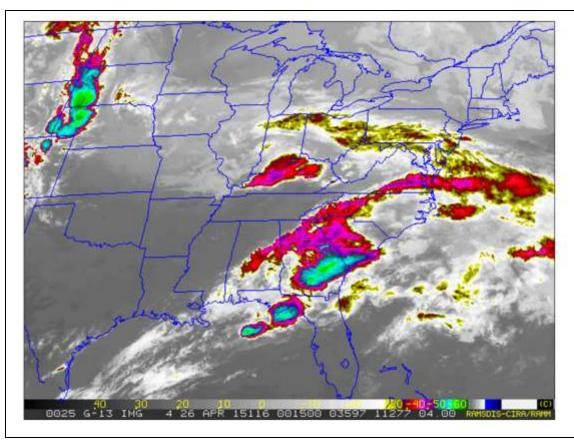
Morning and evening 500 MB observations and analysis. Note the belt of strong westerlies which greatly enhanced the potential for damaging straight-line winds across the Southeast.



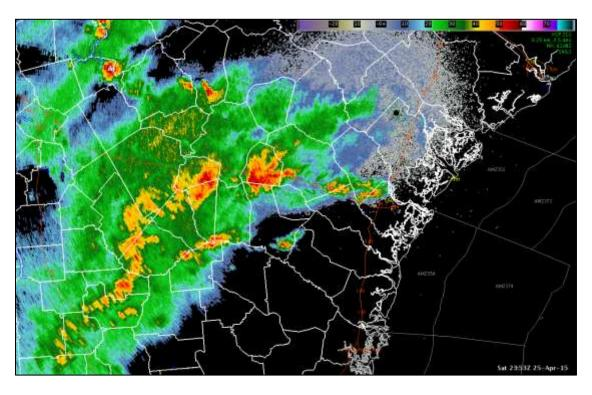
8 pm EDT) Storm Prediction Center Mesoanalysis depicting sufficient instability (left panel), shear (middle panel) and low-level helicity (right panel) to support organized severe thunderstorms with damaging winds.



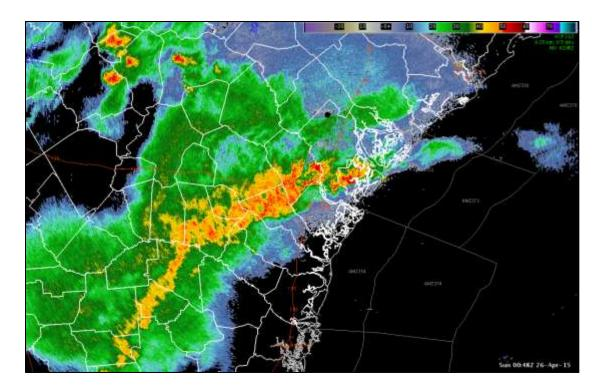
As a result of this environment, SPC issued Severe Thunderstorm Watch #117 which included all of our region and adjacent coastal waters.




Infrared satellite image taken at 815 pm EDT.




Just before 8 pm: severe thunderstorms expanding along I-16.




Just before 9 pm EDT: Organized severe thunderstorms approaching southeast Georgia communities between Savannah and Hinesville.



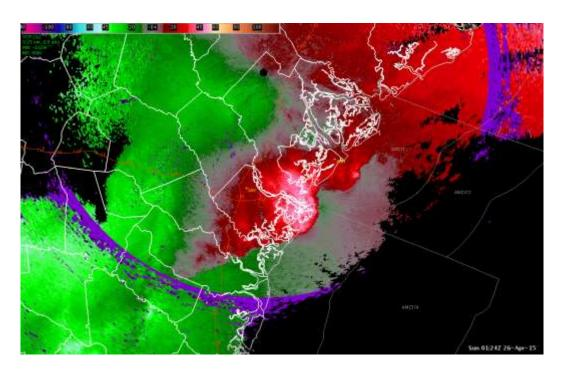
901 pm EDT: Bow echo produces 81 mph wind gust at Savannah International Airport.



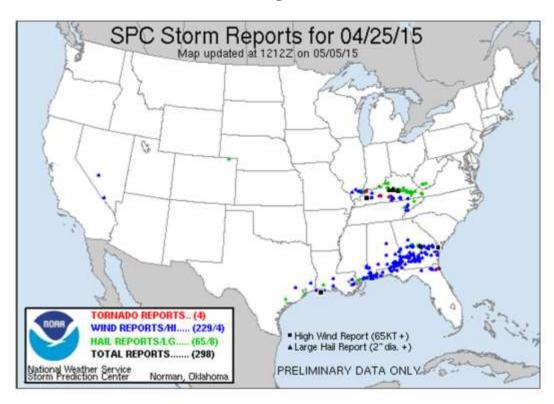
906 pm: Base velocity image depicts damaging winds sweeping through Savannah.



 $924\ pm$: Severe thunderstorms push through the coast. $60\ mph$ winds on Tybee Island.



924 pm: Base velocity continued to show very strong outbound winds sweeping through the coast and heading into coastal waters.



SPC map of severe weather reports for April 19, 2015.

PRELIMINARY LOCAL STORM REPORT...SUMMARY NATIONAL WEATHER SERVICE CHARLESTON SC 1243 AM EDT SUN APR 26 2015

		CITY LOCATION		
0756 PM 04/25/2015		3 NE COBBTOWN CANDLER	GA	32.31N 82.09W 911 CALL CENTER
	TREE DOWN ACROSS	DONNELL RD. TIME ES	STIMAT	TED FROM RADAR
0812 PM 04/25/2015		4 NNW DENMARK BULLOCH		
	TREE DOWN NEAR INTERSECTION OF HIGHWAY 67 AND EMIT GROVE RD. TIME ESTIMATED FROM RADAR			
0822 PM 04/25/2015	TSTM WND DMG	3 NW BAY BULLOCH		32.26N 81.64W 911 CALL CENTER
		HE INTERSECTION OF A		A RD AND BLACK
0833 PM 04/25/2015	TSTM WND DMG	1 SSW GORDONIA ALTATATALL		32.08N 82.14W 911 CALL CENTER
	TREE DOWN ACROSS	HUTCHESON RD		
0835 PM 04/25/2015	TSTM WND DMG	1 S REIDSVILLE TATTNALL		
	TREE DOWN ON HOUSE ON 100 BLOCK SMITH AVE			
0843 PM 04/25/2015	TSTM WND DMG	1 SSE GUYTON EFFINGHAM		32.32N 81.39W 911 CALL CENTER
	MULTIPLE TREES DOWN ACROSS ROADS ON SOUTH SIDE OF GUYTON			
0845 PM 04/25/2015	TSTM WND DMG	2 E EDEN EFFINGHAM	GA	32.17N 81.35W COUNTY OFFICIAL
	TREES AND POWER LINES DOWN NEAR THE INTERSECTION OF ROEBLING RD AND RT 17			
0847 PM 04/25/2015	TSTM WND DMG	3 SE BAY BRYAN	GA	32.20N 81.56W 911 CALL CENTER

TREE DOWN ON HIGHWAY 119 NEAR THE BULLOCH COUNTY

BORDER.

0848 PM 04/25/2015	TSTM WND DMG	2 ENE EDEN EFFINGHAM	GA	32.19N 81.36W 911 CALL CENTER
	NUMEROUS TREES DO	WN ON POWER LINES A	AND A	CROSS ROADS
0852 PM 04/25/2015	TSTM WND DMG	2 SW BLOOMINGDALE CHATHAM	GA	32.11N 81.32W EMERGENCY MNGR
	BLOOMINGDALE ROAD	DOWN AT SCATTERED I BETWEEN THE INTERSOAD. TIME WAS ESTIN	STATE	16 INTERCHANGE
0859 PM 04/25/2015	TSTM WND DMG	1 S MEINHARD CHATHAM	GA	32.17N 81.21W SOCIAL MEDIA
	TREE DOWN BLOCKIN NEAR GA TECH CAMP	G NORTHBOUND LANES US	OF I	NTERSTATE 95
	TSTM WND GST M81 MPH	SAVANNAH AIRPORT CHATHAM	GA	32.13N 81.20W ASOS
0900 PM 04/25/2015	TSTM WND DMG	K WIND OF 70 KT 2 N POOLER CHATHAM		
	MULTIPLE TREES DO SUBDIVISION	WN ON WYNDHAM RD II	N THE	FOREST LAKES
0900 PM 04/25/2015		1 ESE PORT WENTWORT		
	MULTIPLE TREES AN	D POWERLINES DOWN (ON CO	LERAINE DR
0900 PM 04/25/2015	TSTM WND DMG	1 NNE POOLER CHATHAM	GA	32.13N 81.24W SOCIAL MEDIA
		WNSOME NEWLY PLARKING LOT. AT LEAST		
0900 PM 04/25/2015		1 NNW MONTEITH CHATHAM		
		DOWN ONTO INTERSTATE O9. TIME WAS ESTIMA		
0900 PM 04/25/2015		1 NW POOLER CHATHAM		
	MULTIPLE TREES DO'CLIFF DR IN POOLE	WN ON HOUSES AND POR	OWER :	LINES NEAR

0901 PM 04/25/2015	TSTM WND DMG	1 S PORT WENTWORTH CHATHAM	I GA	32.14N 81.18W EMERGENCY MNGR
		BLOWN DOWN ALONG STA AND GRANGE ROAD. TI		
0901 PM 04/25/2015	TSTM WND DMG	PORT WENTWORTH CHATHAM	GA	32.15N 81.18W EMERGENCY MNGR

MULTIPLE TREES WERE BLOWN DOWN IN THE PORT WENTWORTH VICINITY. TIME WAS ESTIMATED FROM RADAR DATA.

0902 PM TSTM WND DMG GARDEN CITY 32.10N 81.17W 04/25/2015 CHATHAM GA EMERGENCY MNGR

MULTIPLE TREES WERE BLOWN DOWN IN THE GARDEN CITY VICINITY. TIME WAS ESTIMATED RADAR DATA.

0903 PM TSTM WND DMG 2 SW SAVANNAH HISTORIC 32.06N 81.12W 04/25/2015 CHATHAM GA EMERGENCY MNGR

> THUNDERSTORM WINDS BLEW A TREE ONTO A VEHICLE AT THE INTERSECTION OF OGEECHEE ROAD AND KOLLOCK STREET. TIME WAS ESTIMATED FROM RADAR DATA.

0903 PM TSTM WND DMG 2 SW SAVANNAH HISTORIC 32.05N 81.12W 04/25/2015 CHATHAM GA EMERGENCY MNGR

> TREES WERE BLOWN DOWN AT SCATTERED LOCATIONS ALONG OGEECHEE ROAD BETWEEN 37TH STREET AND CORVAIR STREET. TIME WAS ESTIMATED FROM RADAR DATA.

0904 PM TSTM WND DMG 2 WNW SAVANNAH HISTORIC 32.09N 81.12W 04/25/2015 CHATHAM GA LAW ENFORCEMENT

> *** 1 INJ *** TREE FELL DOWN ON A HOUSE ON WEST STREET CAUSING ONE INJURY TO A FEMALE.

1 N HILTON HEAD AIRPORT 32.24N 80.70W 0905 PM HAIL 04/25/2015 E0.75 INCH BEAUFORT SC PUBLIC

> PUBLIC REPORTED PENNY SIZE HAIL ON NORTHERN END OF HILTON HEAD ISLAND. HAIL LASTED FROM 905 PM TO 910 PM.

TSTM WND DMG 2 WSW SAVANNAH 0905 PM 32.04N 81.11W 04/25/2015 CHATHAM GA EMERGENCY MNGR

> A TREE WAS BLOWN ONTO POWER LINES AT THE INTERSECTION OF BULL STREET AND THACKERY PLACE. TIME WAS ESTIMATED FROM RADAR DATA.

0908 PM 04/25/2015	TSTM WND DMG	1 NNW THUNDERBOLT CHATHAM	GA	32.05N 81.06W EMERGENCY MNGR
	SKIDAWAY ROAD BE	DOWN AT SCATTERED : IWEEN VIRGINIA AVEN ED FROM RADAR DATA.		
0909 PM 04/25/2015	TSTM WND DMG	THUNDERBOLT CHATHAM	GA	32.03N 81.05W SOCIAL MEDIA
	TREE DOWN ON HOUS	SE. REPORT VIA FACE	BOOK	
0915 PM 04/25/2015	TSTM WND DMG	1 S WILMINGTON ISLE CHATHAM		
		DOWN ON WILMINGTON IME WAS ESTIMATED F		
		4 NW TYBEE ISLAND CHATHAM		
	THUNDERSTORM WIN	DS GUSTED TO 37 KNO	TS AT	FORT PULASKI.
0924 PM 04/25/2015	TSTM WND DMG	2 SSE WALTHOURVILL		
	TREE DOWN ON TIB	ET RD		
		1 SSW TYBEE ISLAND CHATHAM		
	SOUTH TYBEE ISLAND WEATHERFLOW SENSOR			
		1 N TYBEE ISLAND CHATHAM		
	TYBEE NORTH WEATHERFLOW SENSOR			
1006 PM 04/25/2015	TSTM WND DMG	1 NNW CRESCENT MCINTOSH		31.52N 81.38W 911 CALL CENTER
	TREE DOWN ACROSS	JOHNSON RD NEAR GA	HWY 9	99
1012 PM 04/25/2015	TSTM WND DMG	1 NNE MERIDIAN MCINTOSH	GA	31.46N 81.37W 911 CALL CENTER

TREE DOWN AT INTERSECTION OF SWAMP RD AND GA HWY 99