

January 2020 Weather Summary

January turned out to be a relatively dry and mild month, with most of southern New Mexico and west Texas seeing below normal rainfall totals. The one exception is across the Tularosa Basin, where a small surplus of rainfall fell. Despite the dry month, drought conditions are still at a minimum, as our longer term rainfall (since October) still shows a small surplus for most of the area.

Temperatures were slightly above normal, as once again low temperatures were the main reason for this warmth, with many sites showing minimum temperatures 1 to 3 degrees above normal.

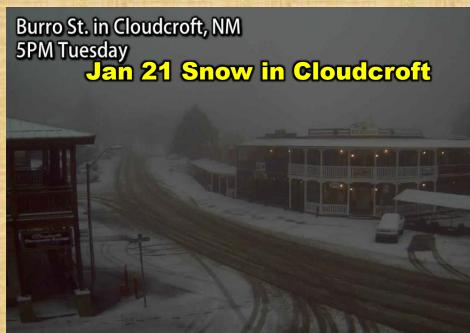
January saw three storms of note-the first being on the 2nd of the month. A moderate Pacific storm system swept through the area, bringing light rain showers to the lowlands and light snow to the mountains. However it did bring strong winds to the area, with many locations reporting wind gusts of 40 to 50 mph. The second storm pushed through on the 9th and 10th. This system brought light showers to the lowlands but the mountains, especially the Sacramento Mountains, received heavy snow, with reports of 6 to 10 inches common. The third system swept through on the 21st and 22nd. This

January 2020 Weather Summary, cont'd

storm brought light to moderate rain showers over the lowlands. The system was also warm enough to bring mostly rain to the mountains, with the rain turning to snow toward the end of the episode.

Looking ahead to this leap year February, daylight continue to slowly accelerate. Daylight on the 1st is 10 hrs and 40 mins, increasing to 11 hrs 30 mins of daylight on the 29th. We will see a full moon on the 8th, while a new moon will occur on the 23rd. At El Paso, the average high temperature on the 1st is 60 degrees, warming to 66 degrees on the last day of the month.



















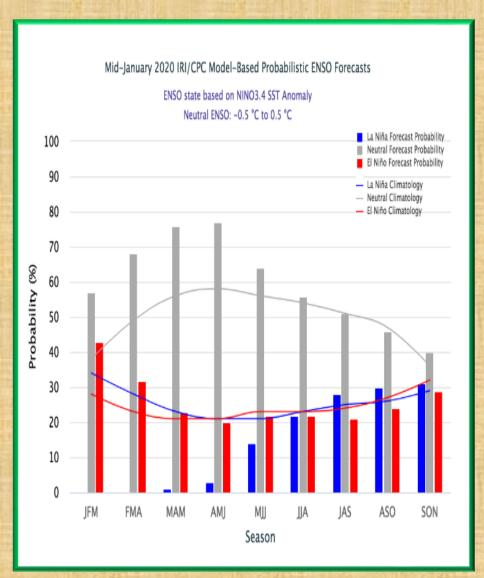
ENSO conditions are neutral. Alert system is not active

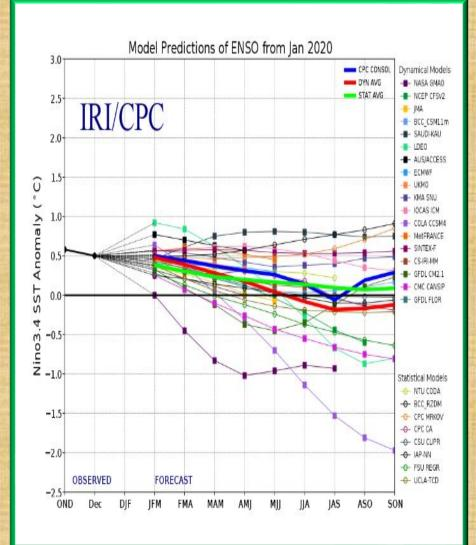
ENSO Alert System

- ► El Niño or La Niña Watch: Issued when conditions are favorable for the development of El Niño or La Niña conditions in the next six months.
- ➤ El Niño or La Niña Advisory: Issued when El Niño or La Niña conditions are observed and expected to continue.

ENSO Forecast

ENSO is now in a neutral phase and is expected to remain that way through the winter



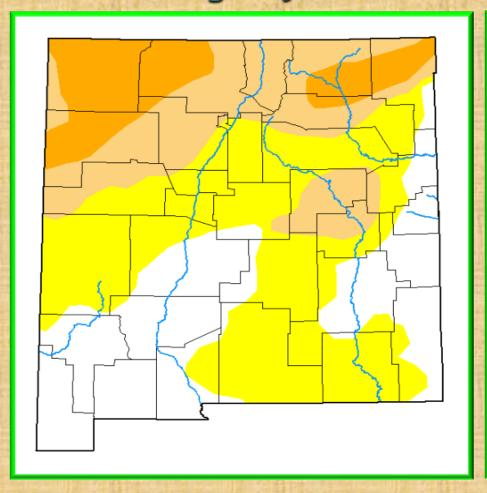


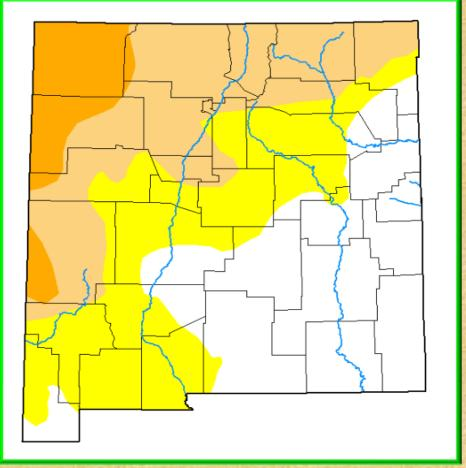
Current drought conditions for New Mexico and 3 month change

- Abnormally Dry D0
- Moderate Drought D1
- Severe Drought D2
- Extreme Drought D3
- Exceptional D4

January 28, 2020

October 29, 2019

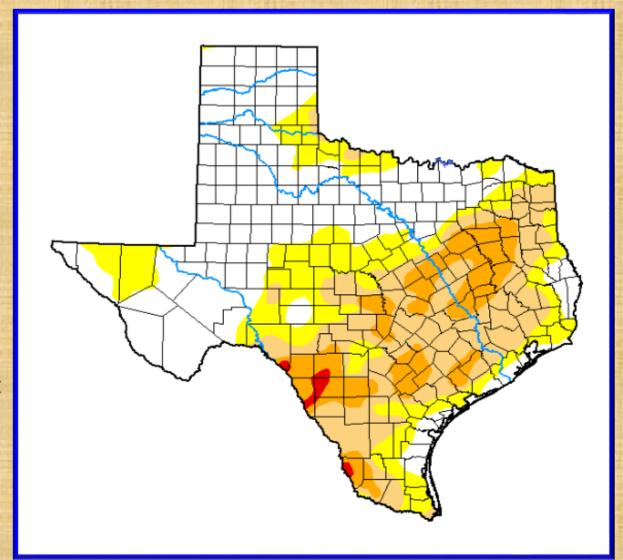




Current drought conditions for Texas as of January 28, 2020



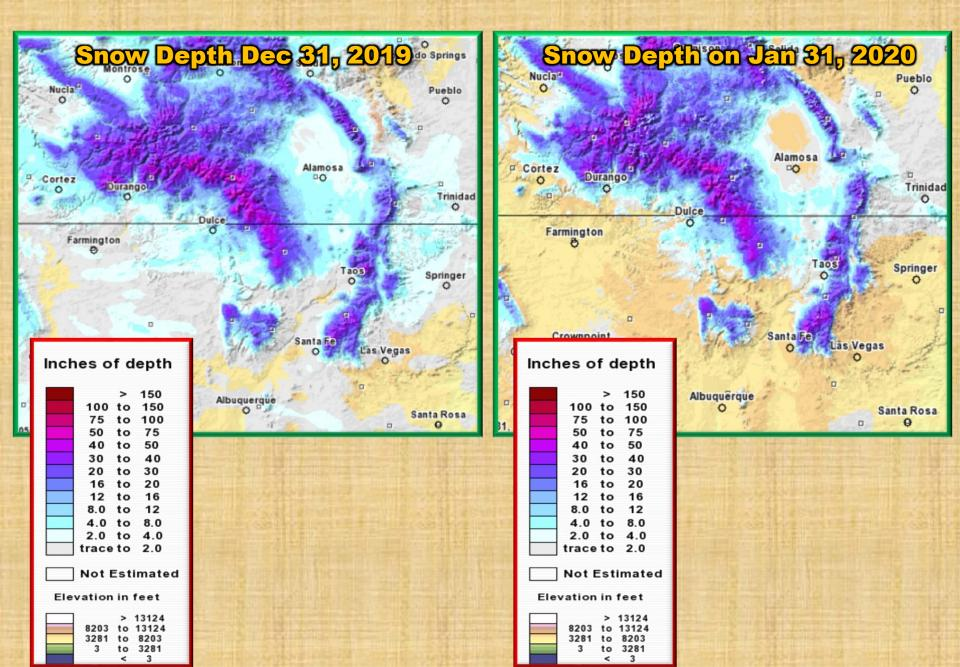
- Do Abnormally Dry
 - D1 Moderate Drought
 - D2 Severe Drought
- 3 Extreme Drought
- 04 Exceptional Drought



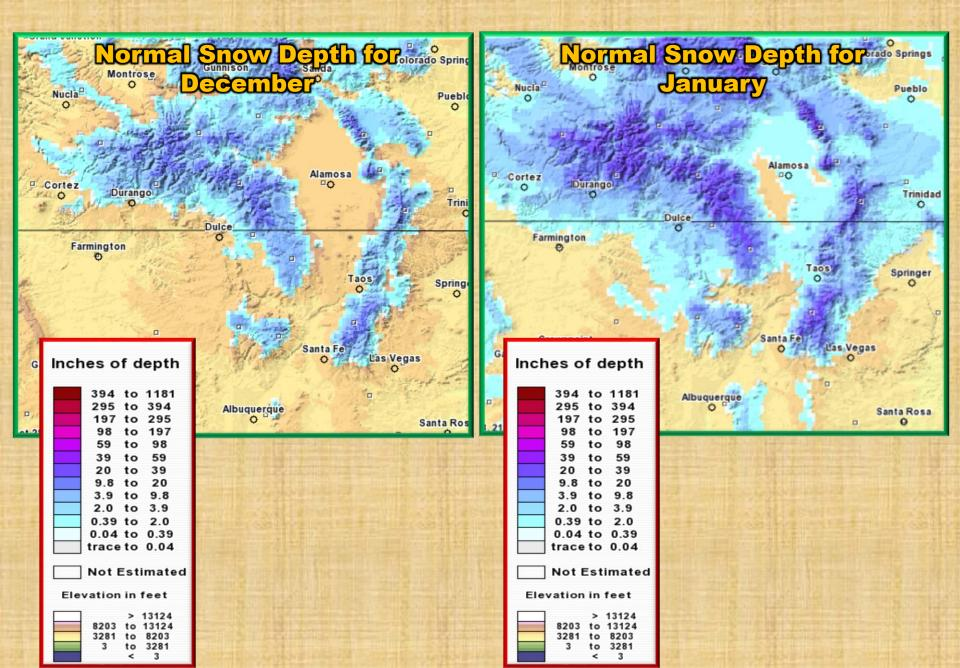
Build your own custom slider maps here at:

http://droughtmonitor.unl.edu/Maps/ComparisonSlider.aspx

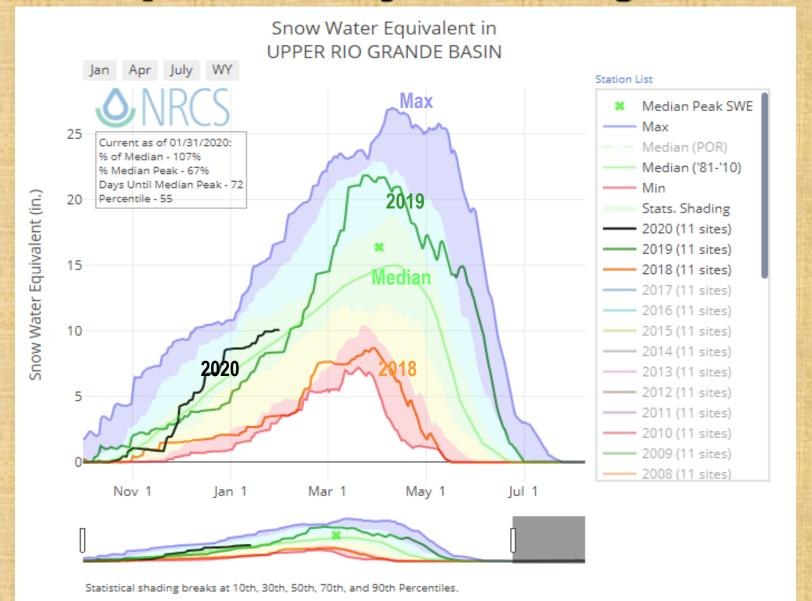
Snow Data Upper Rio Grand Basin as of January 31, 2020

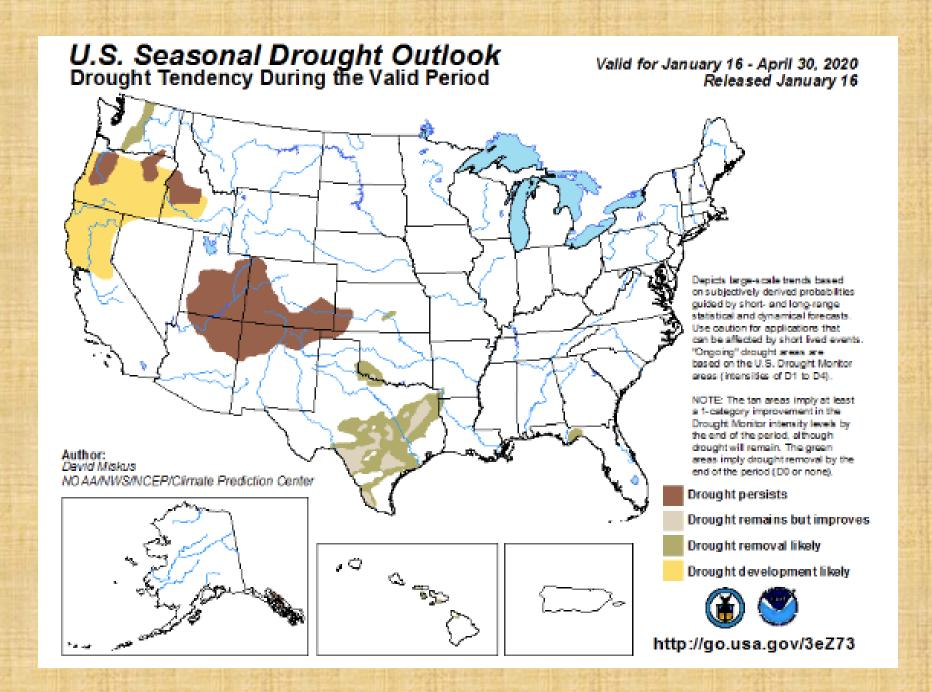


Snow Data Upper Rio Grand Basin as of January 31, 2020

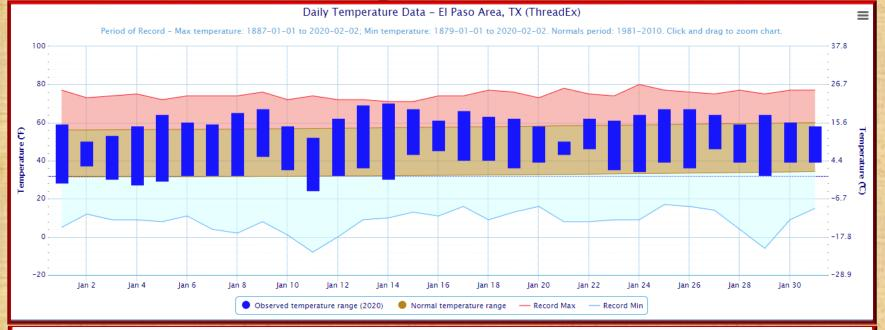


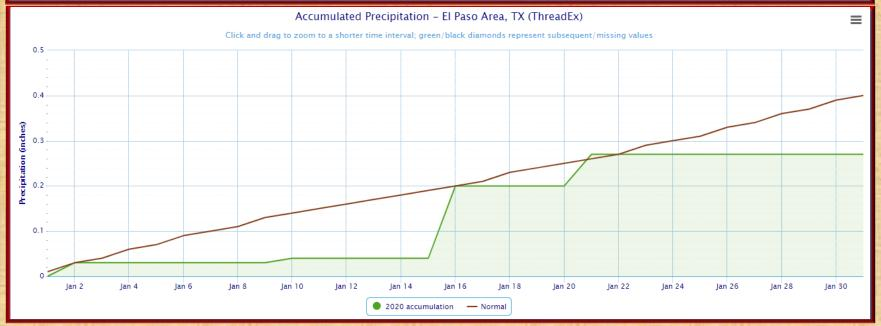
Snow Water Equivalent as of January 31, 2020 Compare to last few years and average values





Temperature and precipitation data for January 2020 in El Paso

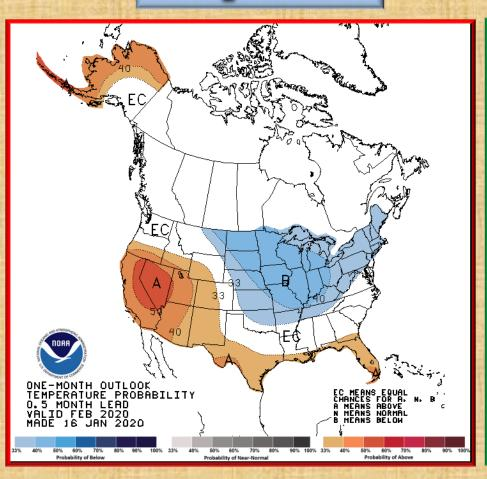


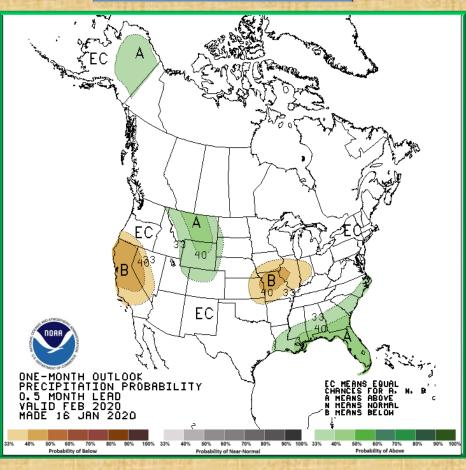


Temperature and precipitation outlook for February 2020

Temperature

Precipitation

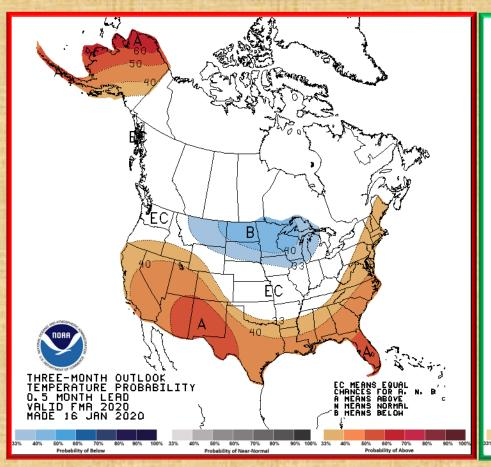


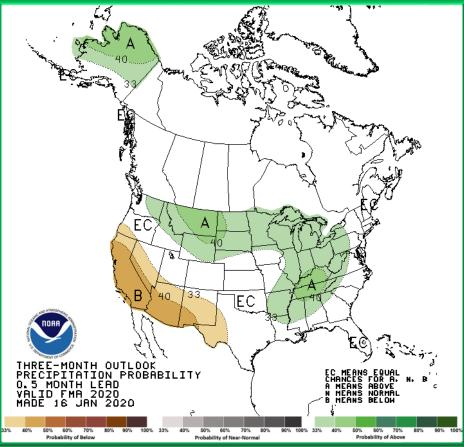


Temperature and precipitation outlook For February-April 2020

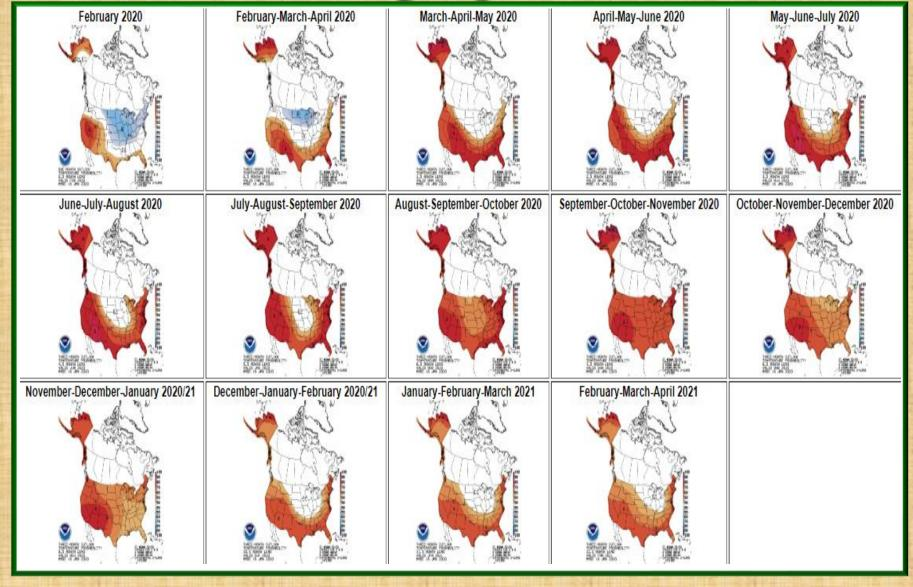
Temperature

Precipitation

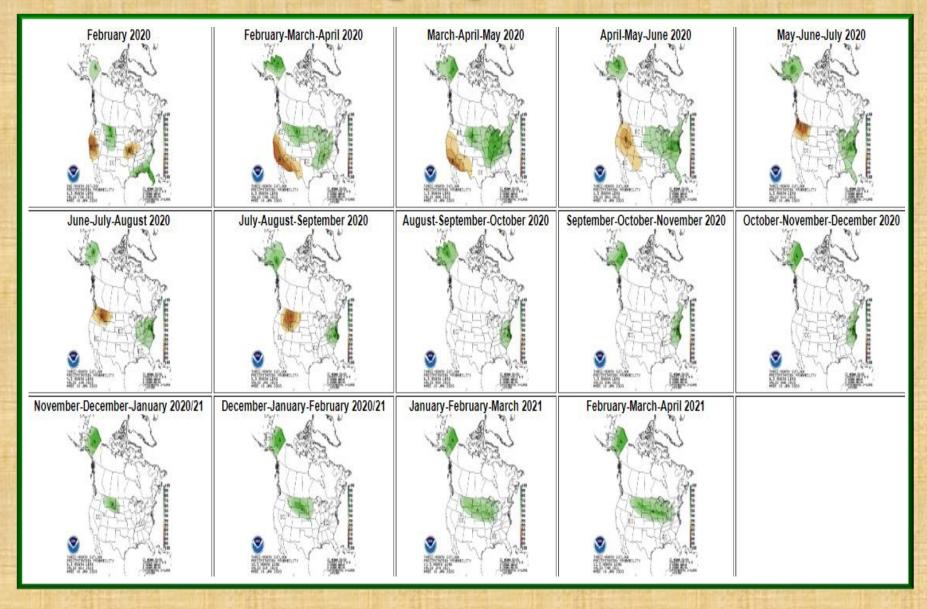




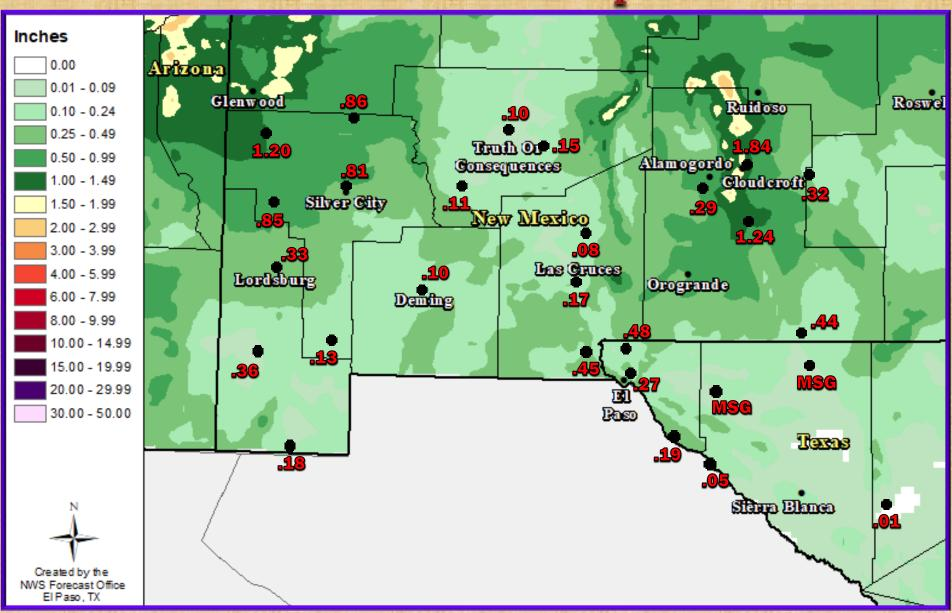
Temperature Outlook Through April 2021



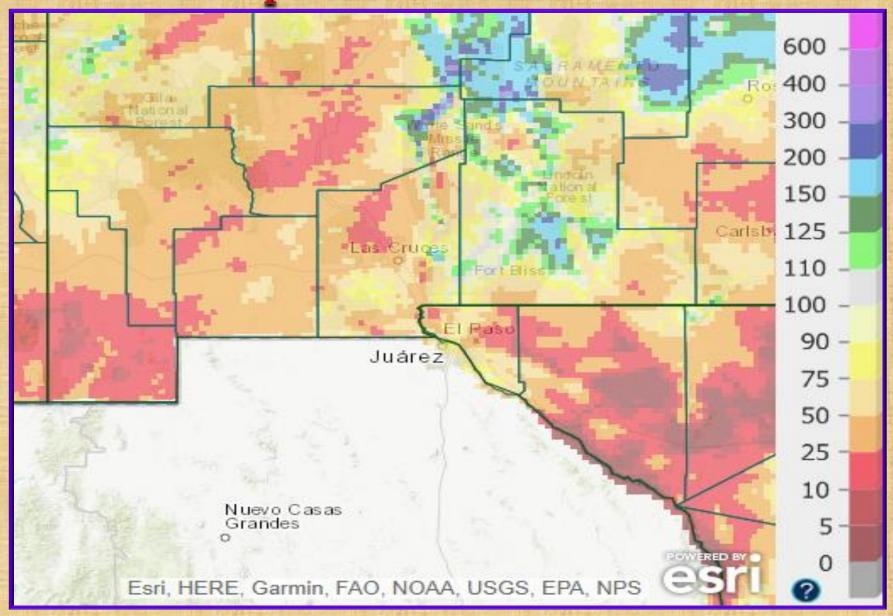
Precipitation Outlook Through April 2021



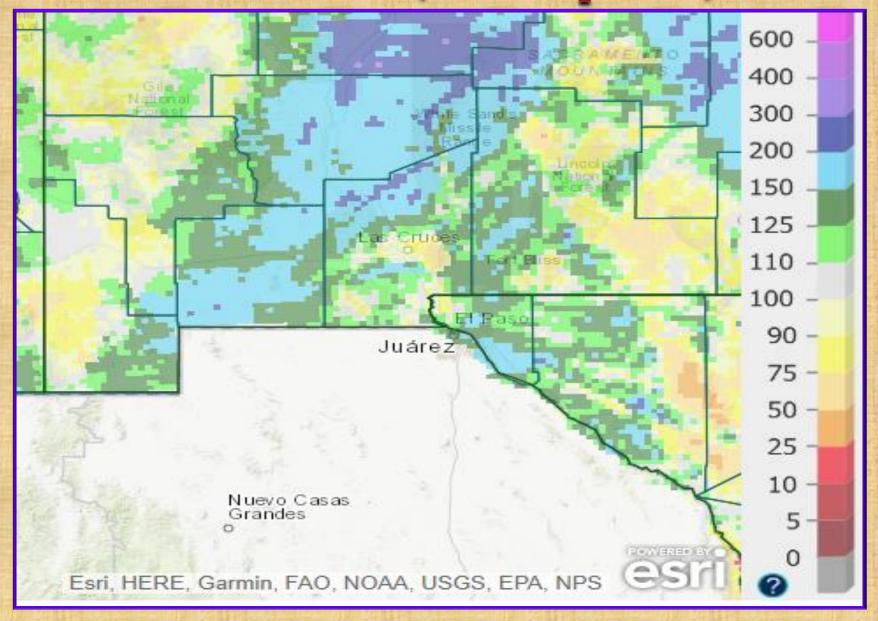
January 2020 radar rainfall estimate with surface rainfall reports



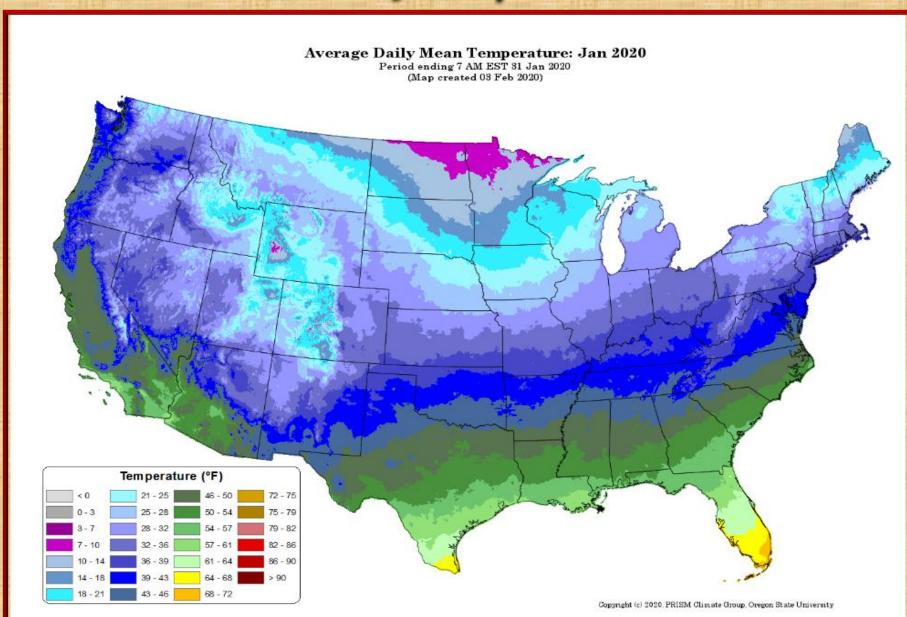
January 2020 radar rainfall estimate percent of normal



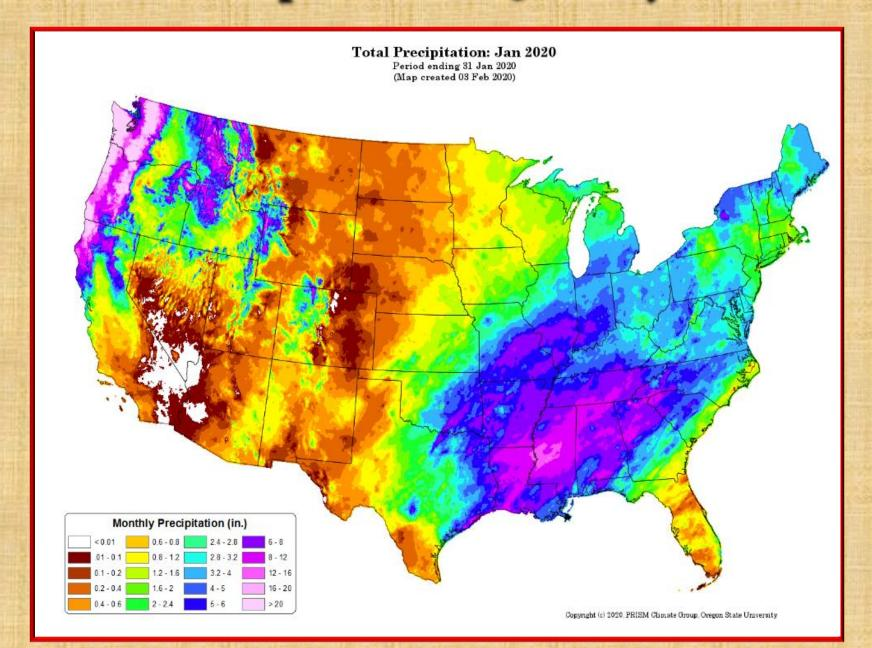
Radar rainfall estimate percent of normal for the Water Year (Oct 1 to present)



Average Daily Mean Temperature for January 2020

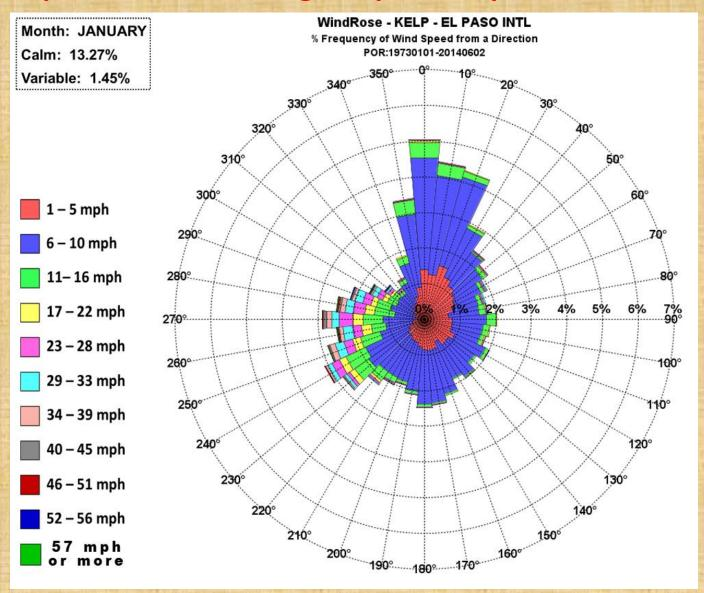


Total Precipitation for January 2020



Special Features

http://www.srh.noaa.gov/epz/?n=elpwindrosedata



Selected weather reports January 2020

Date/Time	Location (County)	Event
JAN 10 128 PM	CLOUDCROFT (COOP)-OTERO	8 INCHES SNOWFALL
JAN 10 1210 PM	CLOUDCROFT (TOWN)-OTERO	6 INCHES SNOWFALL



Local forecast by "City, St" or ZIP code

Heavy Rain and Flash Flooding Possible Over Parts of the Eastern United States

Heavy rainfall is expected over portions of the eastern United States through Thursday. Flooding and flash flooding will be possible in some areas. Click the "Read More" link for excessive rainfall forecasts from the Weather Prediction Center. Read More >

Location Help **NWS EI Paso** El Paso, TX Weather.gov > El Paso, TX Weather Forecast Office Customize Your Weather.gov Current Hazards Current Conditions Radar Forecasts Rivers and Lakes Climate and Past W City, ST Today ZIP Code Remember Me Wednesday Weather Forecast Office El Paso, TX Warmer with a Few Artinoon Storms September 27, 2016 4:43 PM Get Weather Local forecast by "City, St" or ZIP code Heavy rain expected across the Mid-Atlantic region and central Appalachians. Heavy rainfall is possible over portions of the eastern United States today, with the highest risk across the Mid-Atlantic and central Enter location .. Go Appalachians. Click the "Read More" link for excessive rainfall forecasts from the Weather Prediction Center. Afternoon showers and Location Help thunderstorms are possible over portions of the Southwest and southern Rockies through Friday. Read More > Monthly Weather Digest El Paso, TX Customize Weather.gov > El Paso, TX > Monthly Weather Diges Dell City Current Hazards Current Conditions Radar Forecasts Rivers and Lakes Climate and Past Weather Local Programs Southern New Mexico and Far West Texas has a variety of Enter Your City, ST or veather from month to month. Conditions can range from extreme drought, to heavy flooding rains, from record breaking heat to bone chilling cold. Below you will find past weather highlights from the area that the NWS office in Santa Teresa NM erra Blanca Get Weather covers. This area includes the following counties in New Mexico: Hudspeth, Grant, Luna, Sierra, Doña Ana and Otero and the following counties in Texas: El Paso and Hudspeth. weather.gov/epz

Weather Digest Southwest Weather Bulletins January 2005 Spring Fall February 2006 Spring Fall March 2007 Spring Fall 2008 Spring Fall April May 2009 Spring Fall June 2010 Spring Fall July 2011 Spring Fall 2012 Spring Fall August 2013 Spring Fall September 2014 Spring Fall October November December

Don't Forget-Current and past issues of our Weather Digest are available on our website at http://www.weather.gov/epz/

Just click on "Local Programs>Weather Digest", then choose which month's Digest to view. Also, though discontinued, don't forget to check out our back issues of Southwest Weather **Bulletin.**

