

### June 2023 Weather Summary

Summer heat came in full force during the latter half of June 2023 as a ridge of high pressure built over northern Mexico and slowly drifted toward west Texas over a two week period. Temperatures were consistently 5 to 10 degrees above climate normals. Triple-digit temperatures were common across the desert lowlands, with a 15-day streak of 100F+ highs in El Paso culminating with a high of 110F on June 26<sup>th</sup>.

Historically, late June is the hottest time of the year for the borderland. Despite the hot weather, very few daily record highs were broken during this year's heat wave. The event coincided with the extreme heat waves of 1994 and 1980, which are very difficult records to match. One exception was the night of June 30<sup>th</sup>, when a recorded low temperature of 85 degrees tied the all-time record high min at El Paso (144-Year POR).

### June 2023 Weather Summary

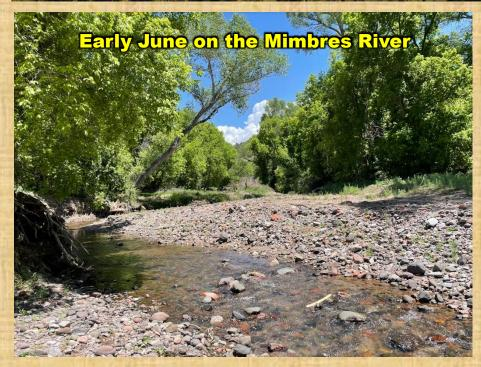
Monsoon onset was nowhere to be found this June as high pressure dominated the weather pattern and precipitation totals remained below average, especially for areas west of the Rio Grande. Only a couple days of thunderstorm activity occurred, notably on June 6<sup>th</sup> when an influx of moisture from the northeast brought scattered thunderstorms to much of the high terrain and Rio Grande Valley. Precipitation totals ranged from 0.25-0.75" in the areas directly affected, but only 0.03" was measured at El Paso International and nothing at NWS Santa Teresa. This was the only notable thunderstorm event of the month. Windy conditions on 16<sup>th</sup> lead to a few significant reports as well. Much of western New Mexico missed out on precipitation this month, leading to high fire danger and the growth of the Pass and Rico Wildfires over the Gila National Forest.

Looking ahead to July, above normal temperatures and low precipitation are expected to continue. Monsoon onset has begun, but lack of moisture may limit most rainfall to area mountains. July begins the crucial stretch of the three wettest months of the year. With the summer solstice behind us, daylight begins to shrink. Daylight on July 1<sup>st</sup> is 14 hours, 11 minutes and decreases to 13 hours, 42 minutes on July 31. The full moon occurs on July 3<sup>rd</sup> and the new moon occurs on July 17<sup>th</sup>.











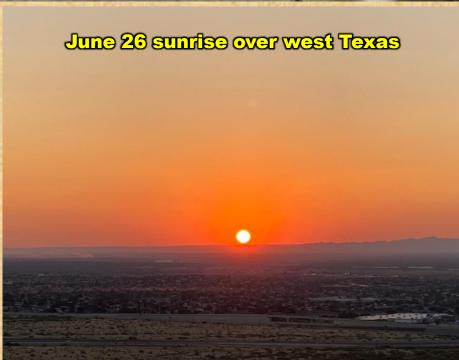
















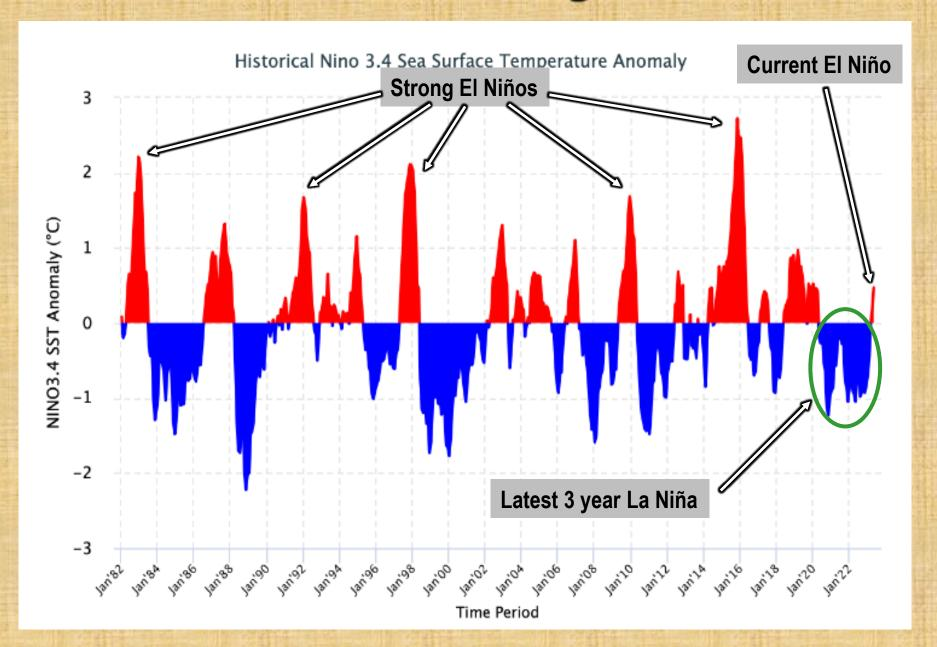
June 21 on the Rico fire

### ENSO Alert System Status: El Niño Advisory is in Effect

### **ENSO Alert System**

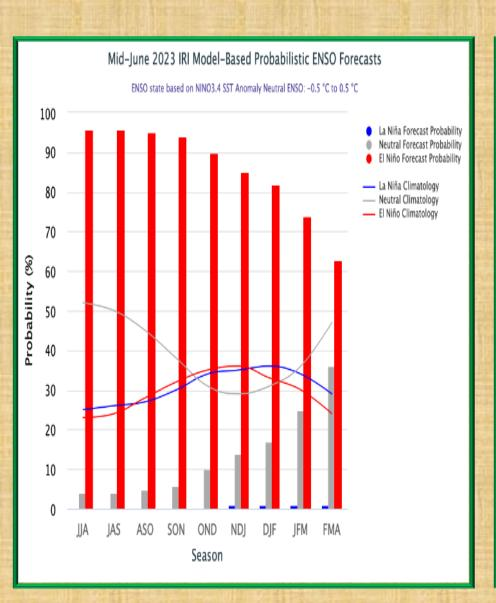
- ► El Niño or La Niña Watch: Issued when conditions are favorable for the development of El Niño or La Niña conditions in the next six months.
- ➤ El Niño or La Niña Advisory: Issued when El Niño or La Niña conditions are observed and expected to continue.

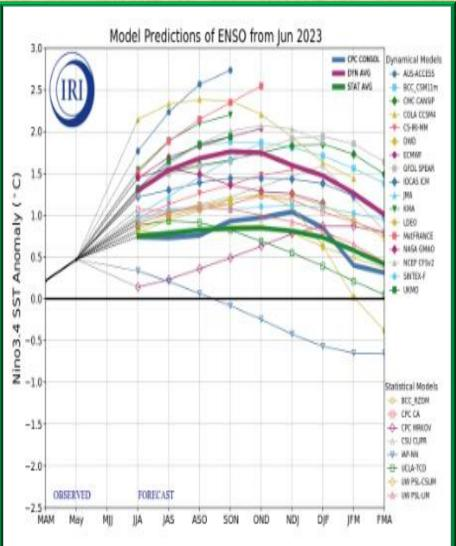
### ENSO Activity

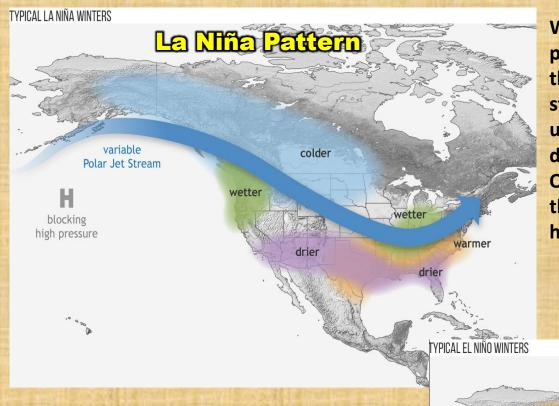


#### **ENSO** Forecast

## ENSO is in a neutral status. Forecast shows neutral likely transitioning to El Niño over the next two months.

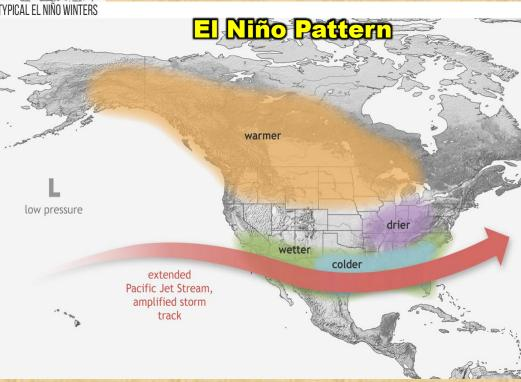






With a La Niña pattern, a ridge of high pressure tends to build off the west coast of the U.S., blocking most of our Pacific winter storm systems. These storms tend to end up moving across the northern Plains and down to the southeastern part of the country. Of course it is important to remember that these patterns are only what typically happens and are not guaranteed to occur.

With El Niño, we often see the opposite pattern where the eastern Pacific ridge of high pressure is often weak or non-existent, allowing winter storms to sweep across the southern U.S. This typically will give the southwestern U.S. above normal precipitation.

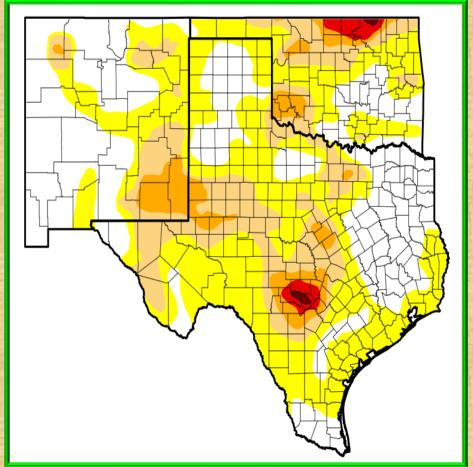


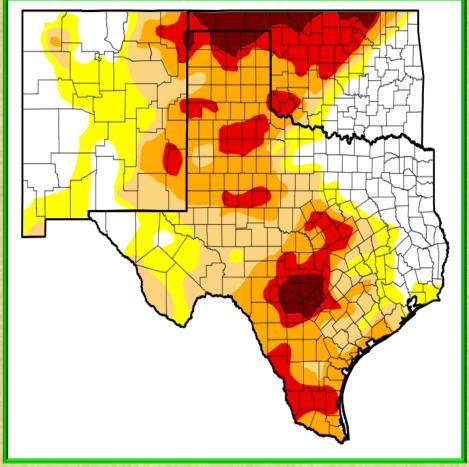
## Current drought conditions and 3 month change

- Abnormally Dry D0
- Moderate Drought D1
- Severe Drought D2
- Extreme Drought D3
- Exceptional D4

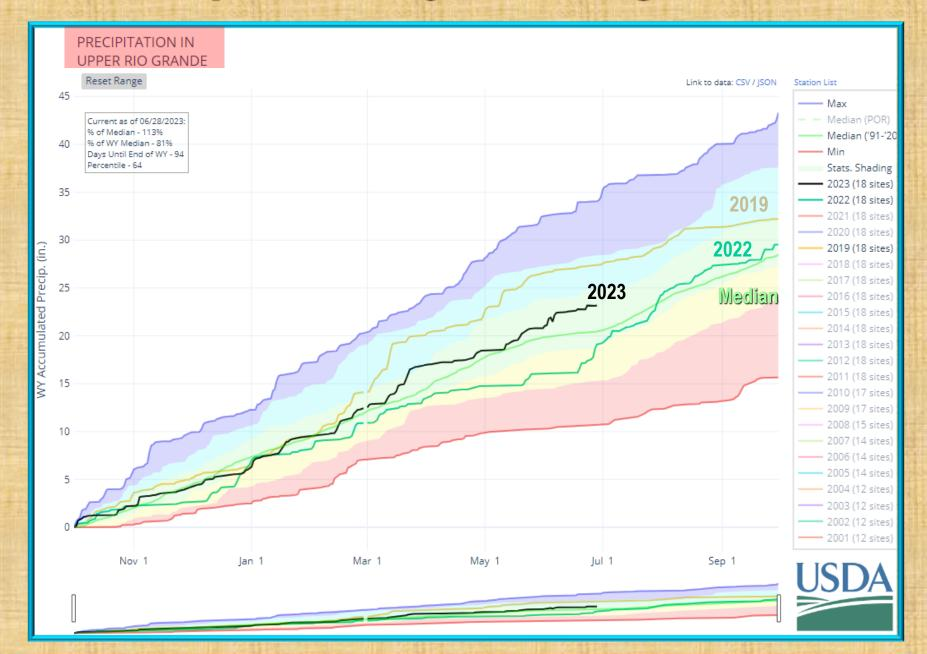
**Jun 27, 2023** 

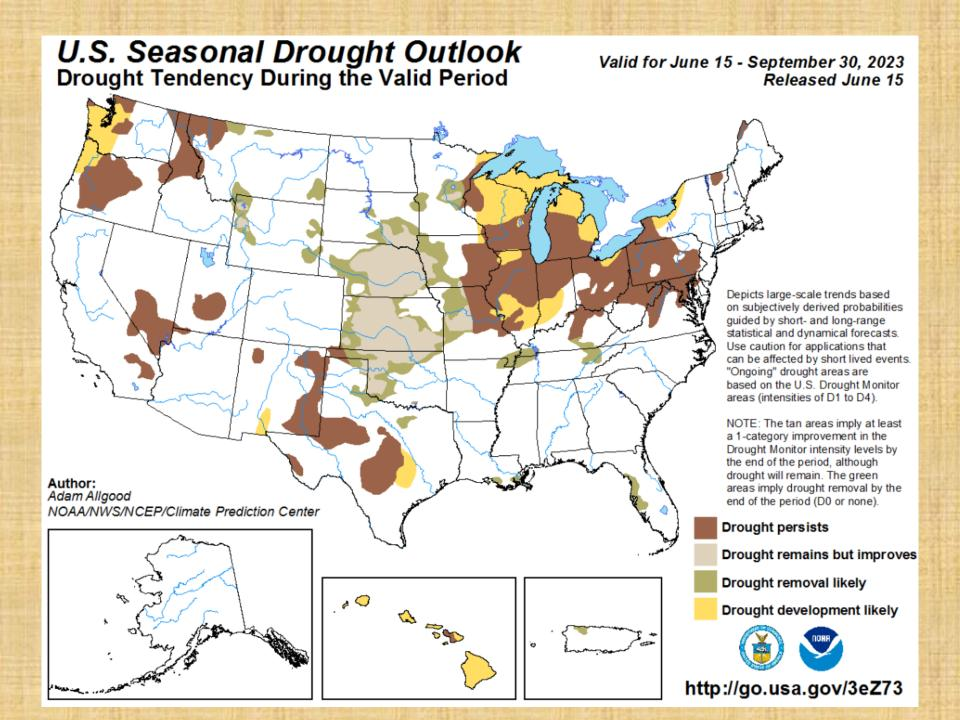
Mar 28, 2023



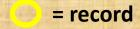


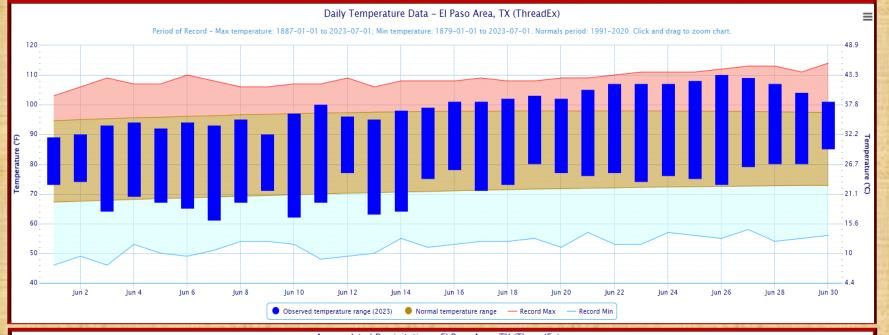
## Precipitation for the Water Year Oct 1 –Jun 30, 2023 Compare to last few years and average values

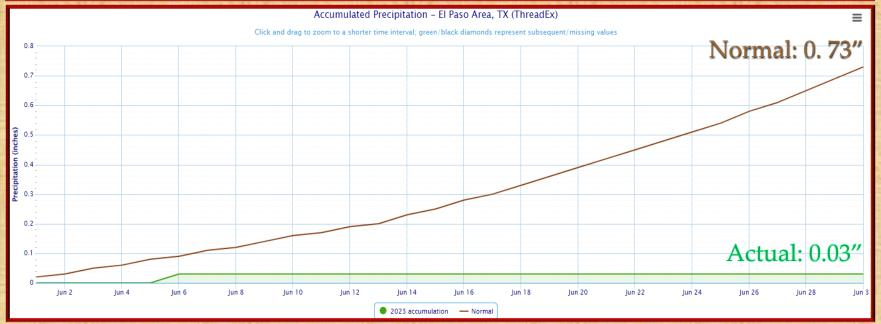




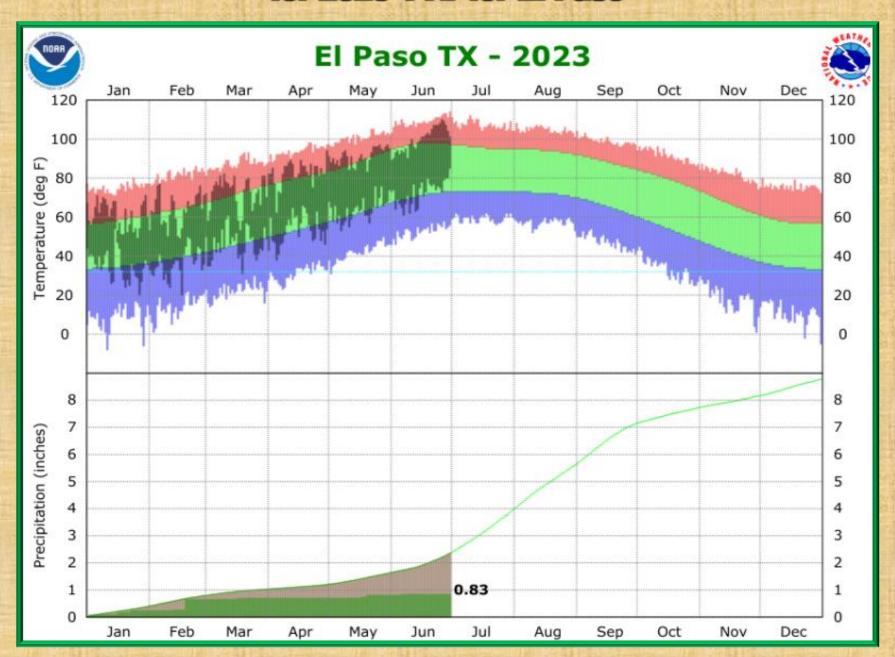
## Temperature and precipitation data for June 2023 in El Paso







## Temperature and Precipitation for 2023 YTD for El Paso



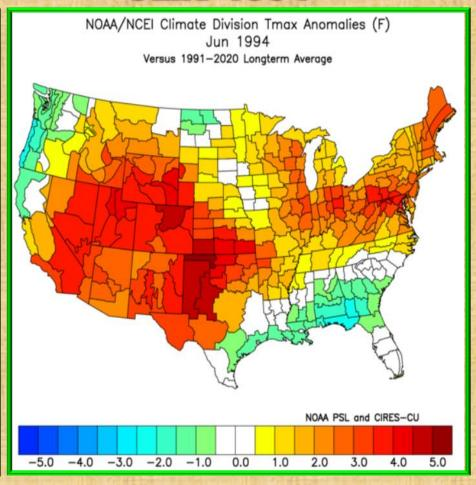
#### June 2023 compared to June 1994

June 1994 was one of the two hottest months (average high temps) on record at El Paso Airport These maps show high temperatures from both months compared to the 30 year mean. This June is somewhat misleading, in that the heat all came over the last half of the month.

#### **June 2023**

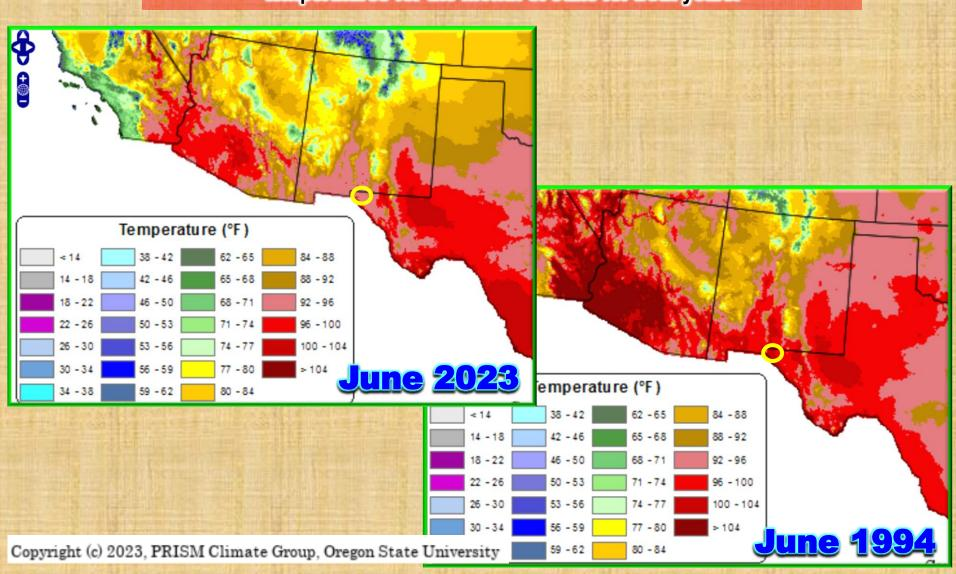
## NOAA/NCEI Climate Division Temperature Anomalies (F) Jun 2023 Versus 1991-2020 Longterm Average NOAA PSL and CIRES-CU -3.03.0 5.0 7.0

#### **June 1994**

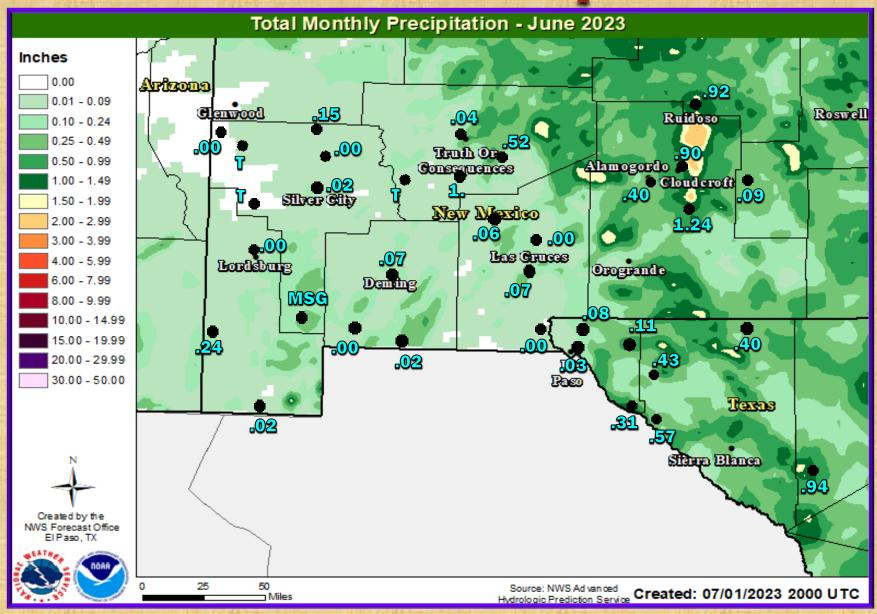


#### June 2023 compared to June 1994

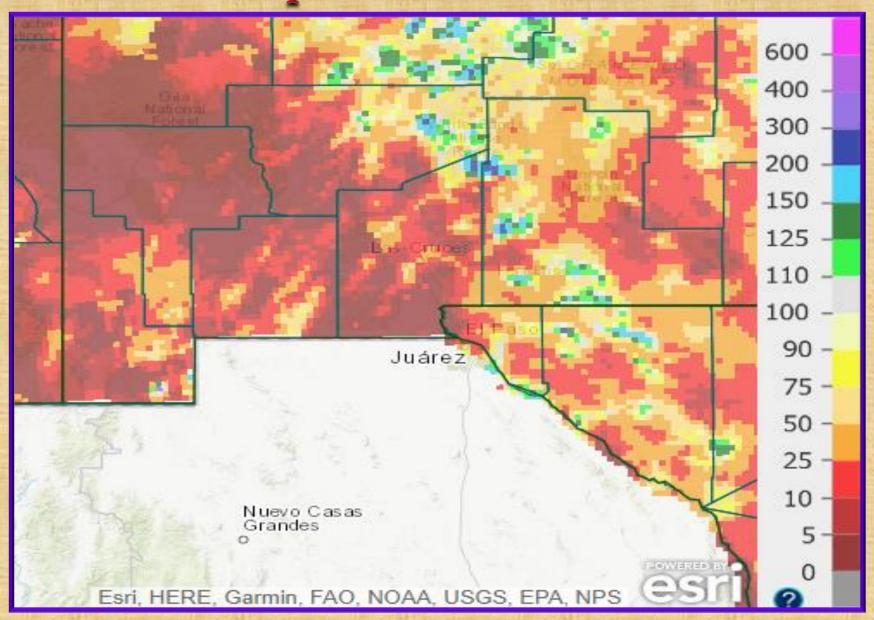
June 1994 was one of the two hottest months (average high temps) on record at El Paso Airport. These maps show the average daily high temperatures for the month of June for both years.



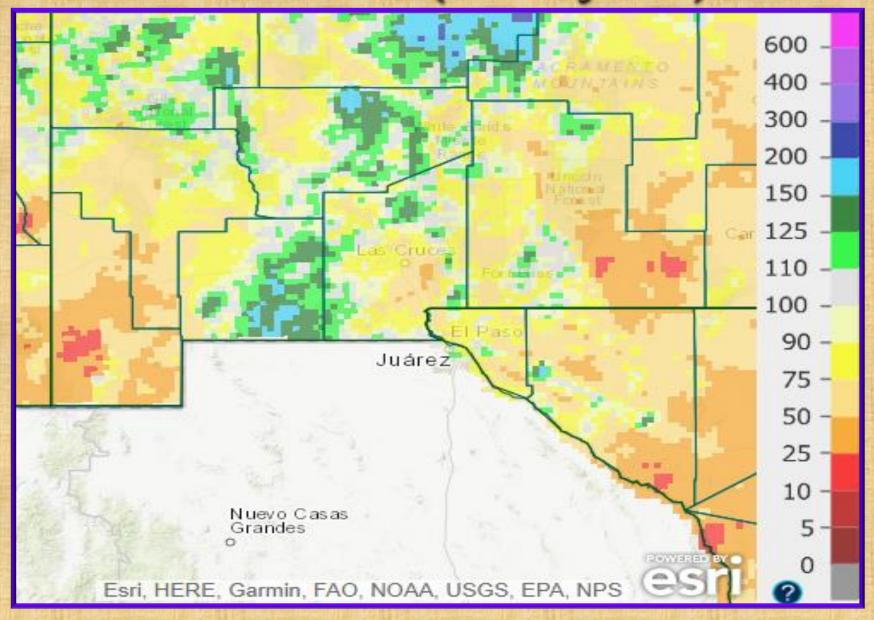
# June 2023 radar rainfall estimate with surface rainfall reports



# June 2023 rainfall estimate percent of normal



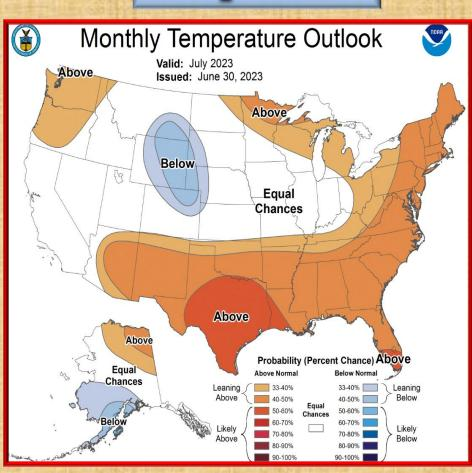
# Radar rainfall estimate percent of normal for the Water Year (Oct 1 – Jun 30)

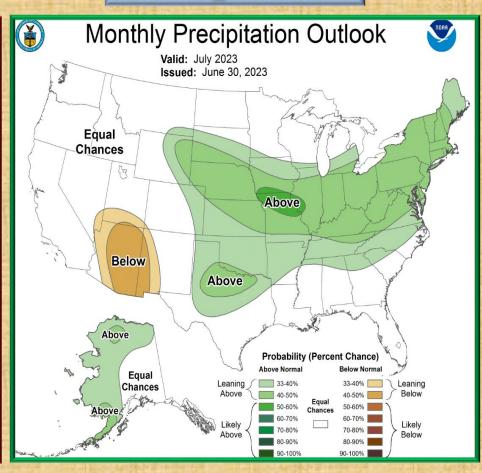


# Temperature and precipitation outlook For July 2023

### Temperature

### Precipitation

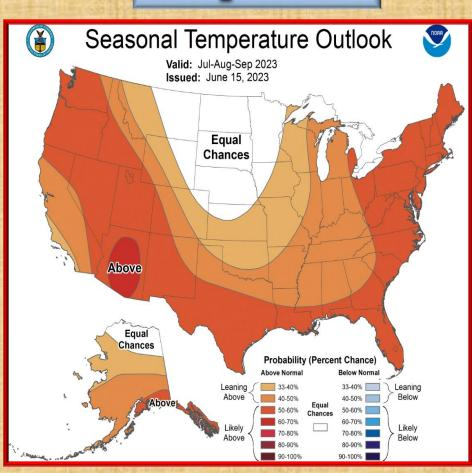


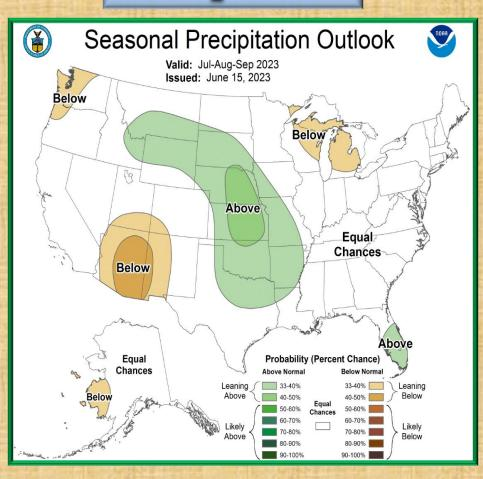


# Temperature and precipitation outlook for Jul-Sep 2023

### Temperature

### Precipitation

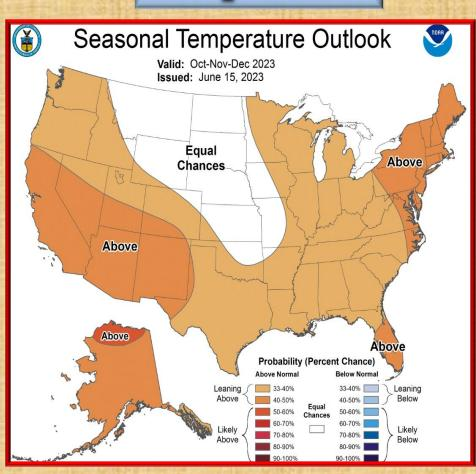


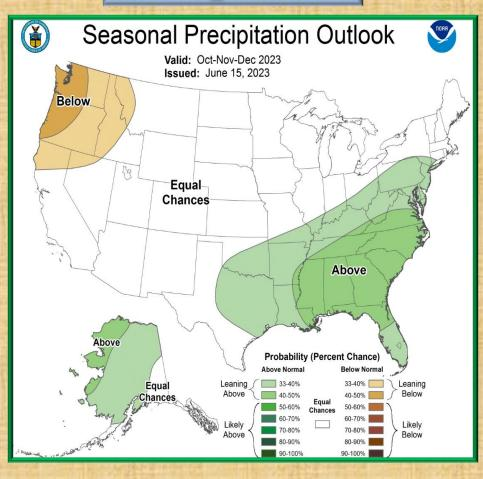


# Temperature and precipitation outlook for Oct-Dec 2023

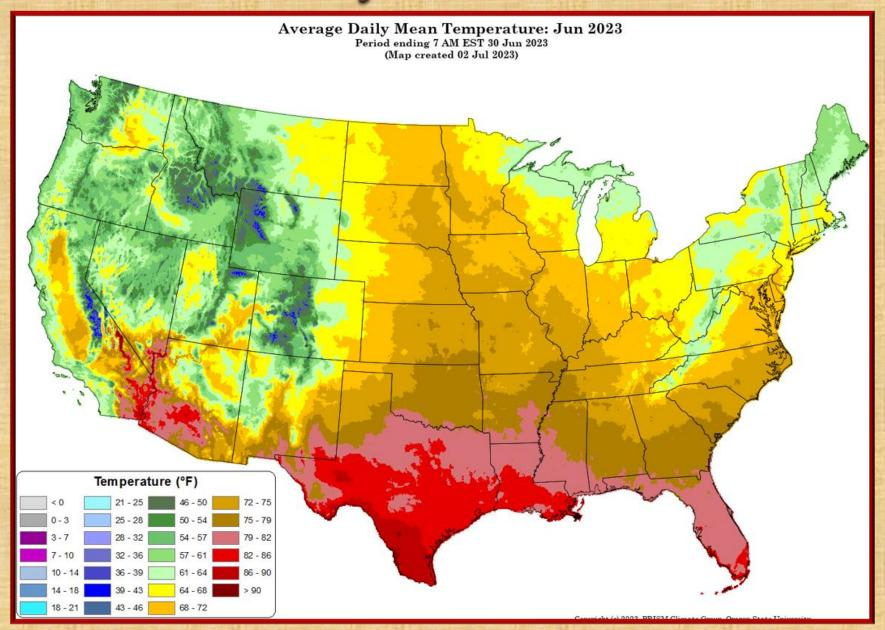
### Temperature

### Precipitation

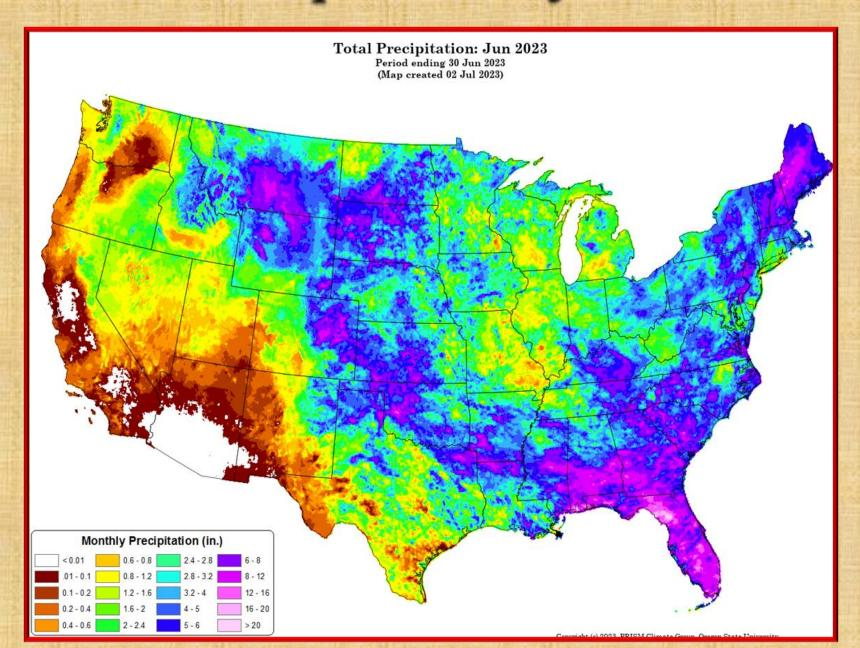




## Average Daily Mean Temperature for June 2023



### Total Precipitation for June 2023



#### Selected Weather Reports June 2023

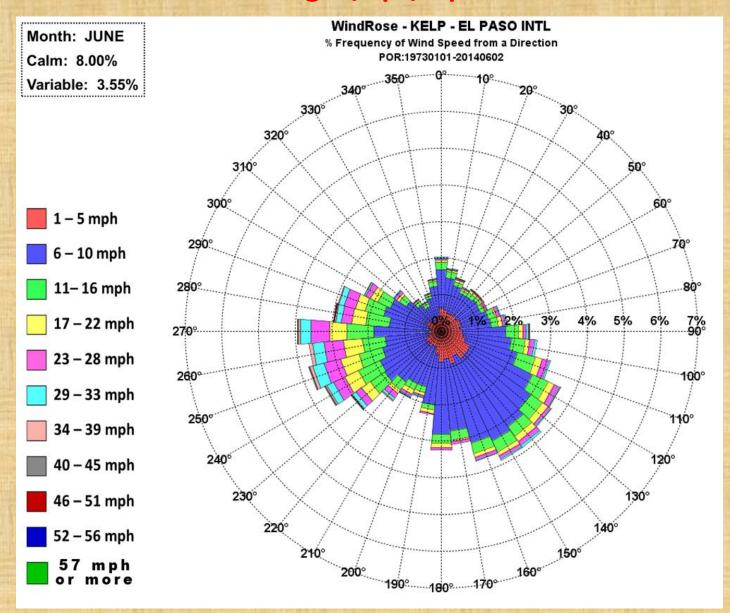
Date/Time	Location (County)	Event
JUNE 6 525 PM	FABENS-EL PASO	63 MPH TSTM GUST
JUNE 6 326 AM	DRIPPING SPRINGS-DONA ANA	60 MPH TSTM GUST
JUNE 6 550 PM	EL PASO INTL AIRPORT-EL PASO	53 MPH TSTM GUST
JUNE 6 755 PM	ALAMOGORDO AIRPORT-OTERO	52 MPH TSTM GUST
JUNE 6 715 PM	LAS CRUCES AIRPORT-DONA ANA	51 MPH TSTM GUST
JUNE 6 620 PM	SANTA TERESA NWS-DONA ANA	47 MPH TSTM GUST
JUNE 6 919 PM	HIGH ROLLS-OTERO	46 MPH TSTM GUST
JUNE 6 635 PM	WSMR MUSEUM-DONA ANA	43 MPH TSTM GUST
JUNE 16 605 PM	WSMR MAIN POST-DONA ANA	61 MPH TSTM GUST
JUNE 16 726 PM	DRIPPING SPRINGS-DONA ANA	50 MPH TSTM GUST
JUNE 16 400 PM	LORDSBURG PLAYA MP 9	49 MPH TSTM GUST
JUNE 16 400 PM	DEMING AIRPORT-LUNA	47 MPH TSTM GUST

#### Selected Weather Reports June 2023

Date/Time	Location (County)	Event
JUNE 16 715 PM	EL PASO INTL AIRPORT- EL PASO	47 MPH TSTM GUST
JUNE 16 635 PM	LAS CRUCES AIRPORT- DONA ANA	46 MPH TSTM GUST
JUNE 16 515 PM	SILVER CITY ARIPORT-GRANT	45 MPH TSTM GUST
JUNE 16 335 PM	ALAMOGORDO AIRPORT-OTERO	45 MPH TSTM GUST
JUNE 16 248 PM	T OR C -SIERRA	45 MPH TSTM GUST
JUNE 27 526 PM	DEMING AIRPORT-LUNA	63 MPH TSTM GUST

### Special Features

#### www.weather.gov/epz/elpwindrosedata





some areas. Click the "Read More" link for excessive rainfall forecasts from the Weather Prediction Center. Read More > Location Help **NWS EI Paso** El Paso, TX Weather.gov > El Paso, TX Weather Forecast Office Customize Your Weather.gov Current Hazards Current Conditions Radar Forecasts Rivers and Lakes Climate and Past W City, ST Today ZIP Code Remember Me Wednesday Weather Forecast Office El Paso, TX Warmer with a Few Artinoon Storms September 27, 2016 4:43 PM Get Weather Local forecast by "City, St" or ZIP code Heavy rain expected across the Mid-Atlantic region and central Appalachians. Heavy rainfall is possible over portions of the eastern United States today, with the highest risk across the Mid-Atlantic and central Enter location .. Go Appalachians. Click the "Read More" link for excessive rainfall forecasts from the Weather Prediction Center. Afternoon showers and Location Help thunderstorms are possible over portions of the Southwest and southern Rockies through Friday. Read More > Monthly Weather Digest El Paso, TX Customize Weather.gov > El Paso, TX > Monthly Weather Diges Dell City

Current Hazards Current Conditions Radar Forecasts Rivers and Lakes Climate and Past Weather Local Programs

Enter Your City, ST or

Get Weather

Southern New Mexico and Far West Texas has a variety of

erra Blanca

weather.gov/epz

weather from month to month. Conditions can range from extreme drought, to heavy flooding rains, from record breaking heat to bone chilling cold. Below you will find past weather highlights from the area that the NWS office in Santa Teresa NMI

covers. This area includes the following counties in New Mexico: Hudspeth, Grant, Luna, Sierra, Doña Ana and Otero and the following counties in Texas: El Paso and Hudspeth.

Weather Digest Southwest Weather Bulletins January 2005 Spring Fall February 2006 Spring Fall March 2007 Spring Fall 2008 Spring Fall April May 2009 Spring Fall June 2010 Spring Fall July 2011 Spring Fall 2012 Spring Fall August 2013 Spring Fall September 2014 Spring Fall October November December

Don't Forget-Current and past issues of our Weather Digest are available on our website at <a href="https://www.weather.gov/epz/">www.weather.gov/epz/</a>

Just click on "Local Programs>Weather Digest", then choose which month's Digest to view. Also, though discontinued, don't forget to check out our back issues of Southwest Weather Bulletin.