

### March 2025 Weather Summary

March was pretty typical in that numerous windy days occurred. However, the magnitude of the winds this March were unmatched in recent memory. And of course that means blowing dust, lots of blowing dust. El Paso recorded 50+ mph wind gusts or greater 7 times in March, and 14 times with wind gusts of 40+ mph. Due to these winds, the airport reported 11 days of visibility of ½ mile or less due to blowing dust. Of course with this many Pacific storms sweeping over northern New Mexico and Colorado, rainfall was hard to come by. Most of the area from the Rio Grande Valley east once again saw very little rain, some 5-20 percent of normal. Conditions were better west of the Rio Grande Valley, where about 30-70 percent of normal fell. This made a serious drought even more dire, with most of southern New Mexico and far west Texas now in extreme to exceptional drought status.

Despite the dry and windy conditions, temperatures were only slightly above normal, with most sites reporting an average monthly temperature of only about one-half to one degrees above normal.

#### March 2025 Weather Summary

Looking ahead to April, we continue the rapid warm up and increase in daylight. The normal high temperature at El Paso on April 1 is 77°, while the normal high on the last day of the month is 83°. The record high temperature at El Paso for April is 98°. The length of day on April 1 is 12 hours and 31 minutes of day, increasing to 13 hours and 24 minutes on April 30. April on average, is the driest month of the year for most sites.

For the astronomers and sky gazers among us, the full moon (commonly known as the Pink Moon) occurs on April 12, while the new moon occurs on the 27th. There are no solar or lunar eclipses in April.


































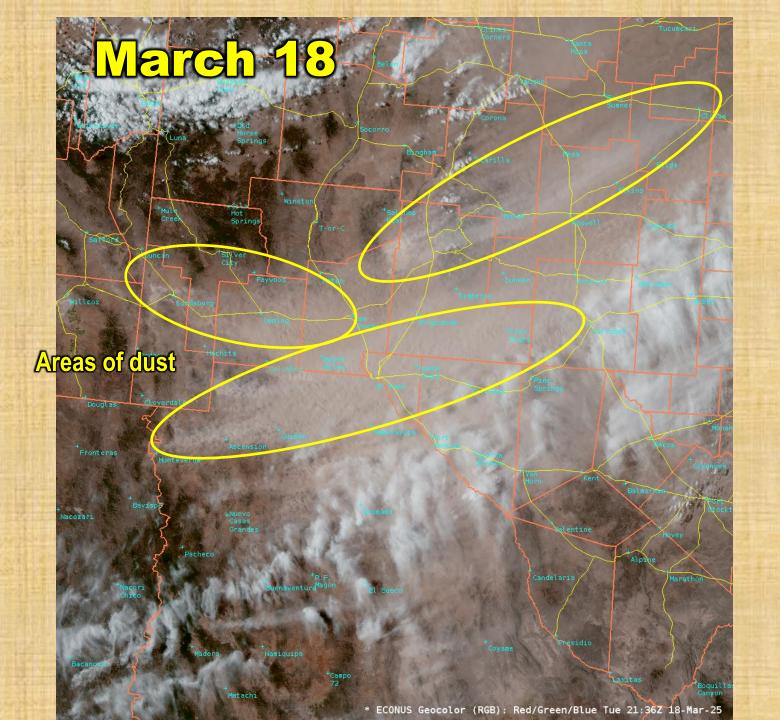




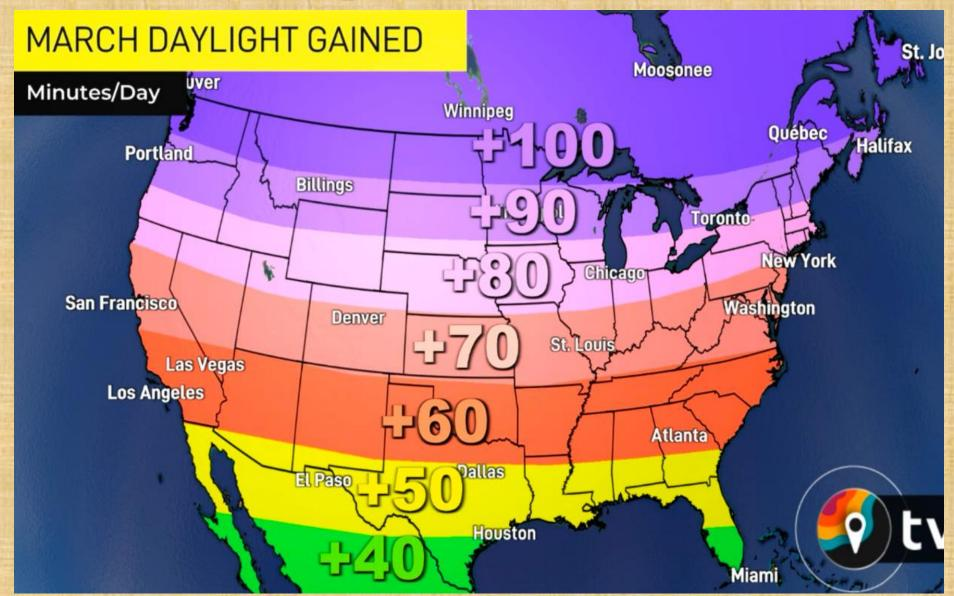






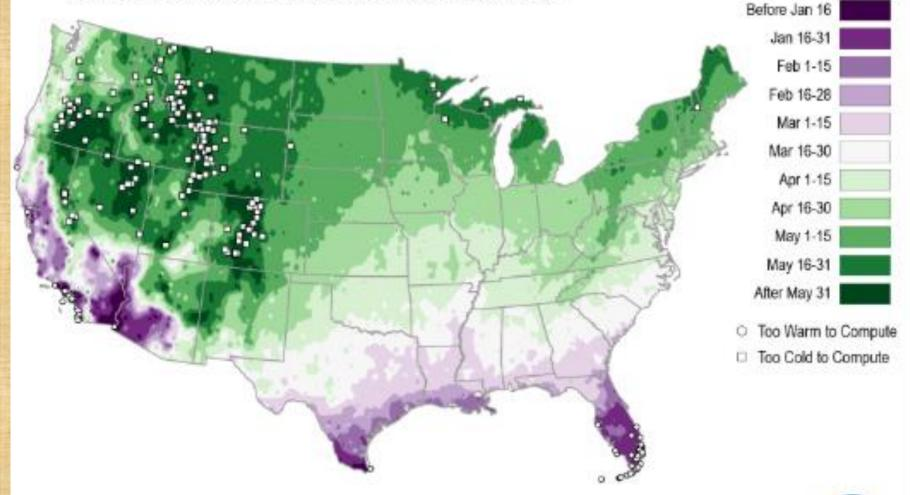


# Minutes of daylight gained in March



#### Average Last Date of Spring Freeze

Based on the 1991-2020 U.S. Climate Normals NOAA's National Centers for Environmental Information





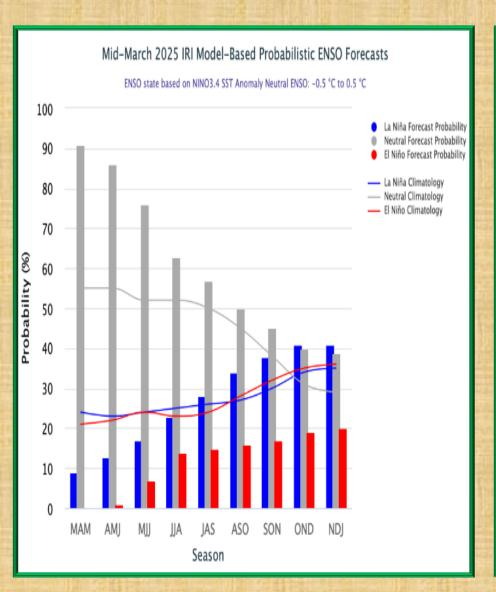
### ENSO Alert System Status: La Niña Advisory is in effect

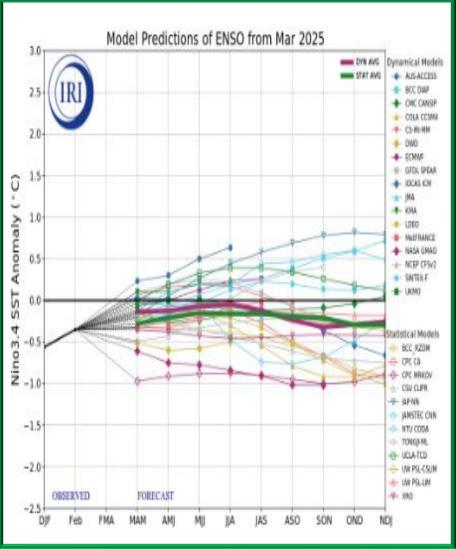
### **ENSO Alert System**

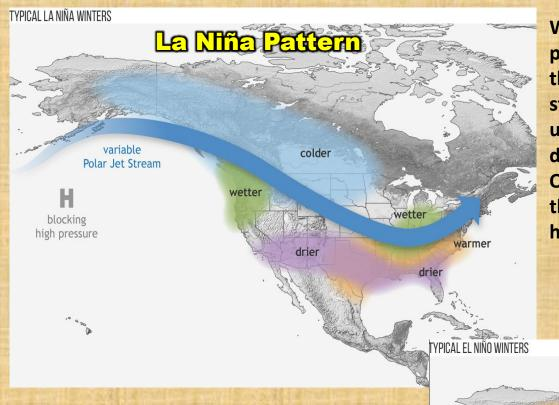
- ➤ El Niño or La Niña Watch: Issued when conditions are favorable for the development of El Niño or La Niña conditions in the next six months.
- ➤ El Niño or La Niña Advisory: Issued when El Niño or La Niña conditions are observed and expected to continue.

#### **ENSO** Forecast

### ENSO is in La Niña phase, with a shift back to neutral by the end of Spring

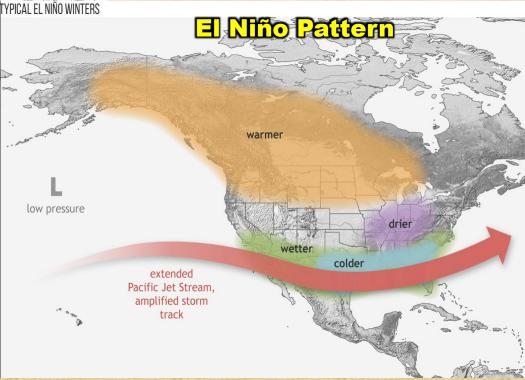






With a La Niña pattern, a ridge of high pressure tends to build off the west coast of the U.S., blocking most of our Pacific winter storm systems. These storms tend to end up moving across the northern Plains and down to the southeastern part of the country. Of course it is important to remember that these patterns are only what typically happens and are not guaranteed to occur.

With El Niño, we often see the opposite pattern where the eastern Pacific ridge of high pressure is often weak or non-existent, allowing winter storms to sweep across the southern U.S. This typically will give the southwestern U.S. above normal precipitation.

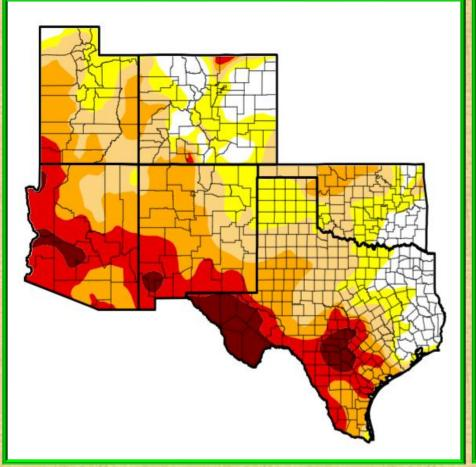


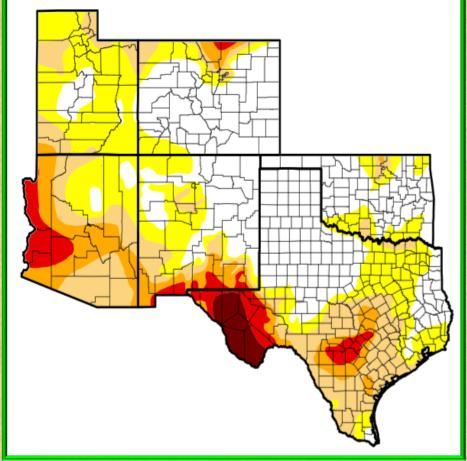
## **Current drought conditions**and 3 month change

- Abnormally Dry D0
- Moderate Drought D1
- Severe Drought D2
- Extreme Drought D3
- Exceptional D4

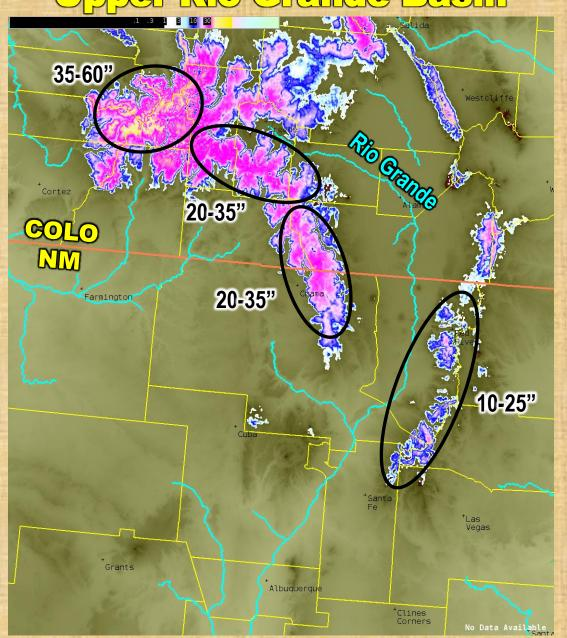
**Mar 25, 2025** 

**Dec 31, 2024** 

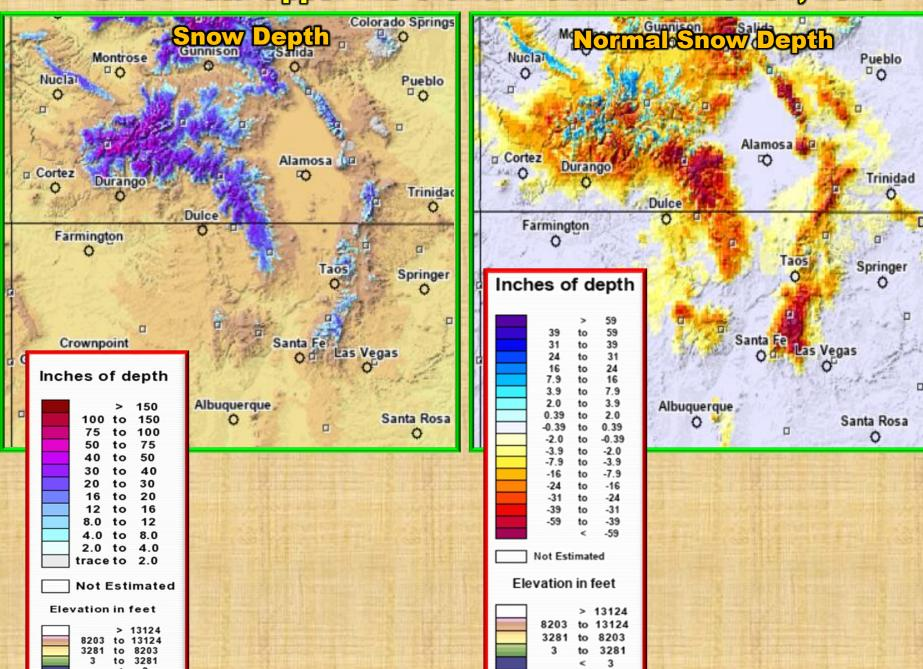




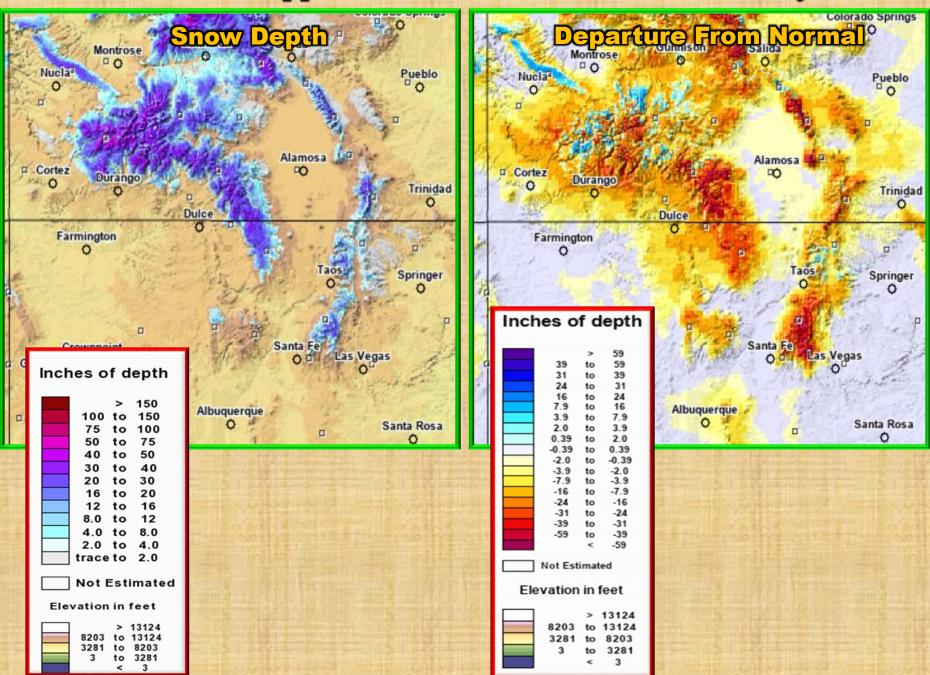
#### March 31, 2025 Snow Depth Upper Rio Crande Basin



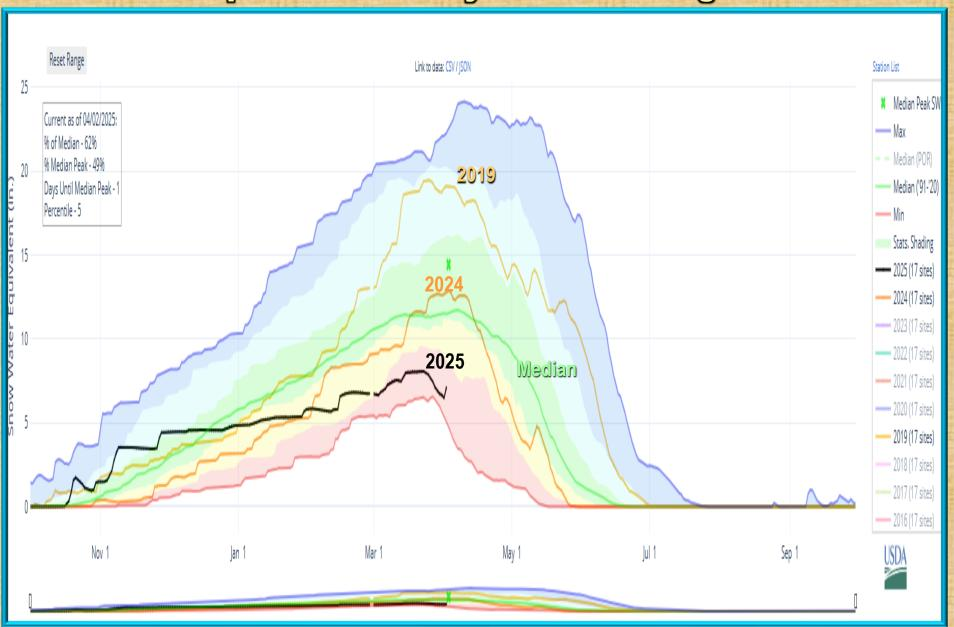
#### Snow Data Upper Rio Grande Basin as of Mar 31, 2025



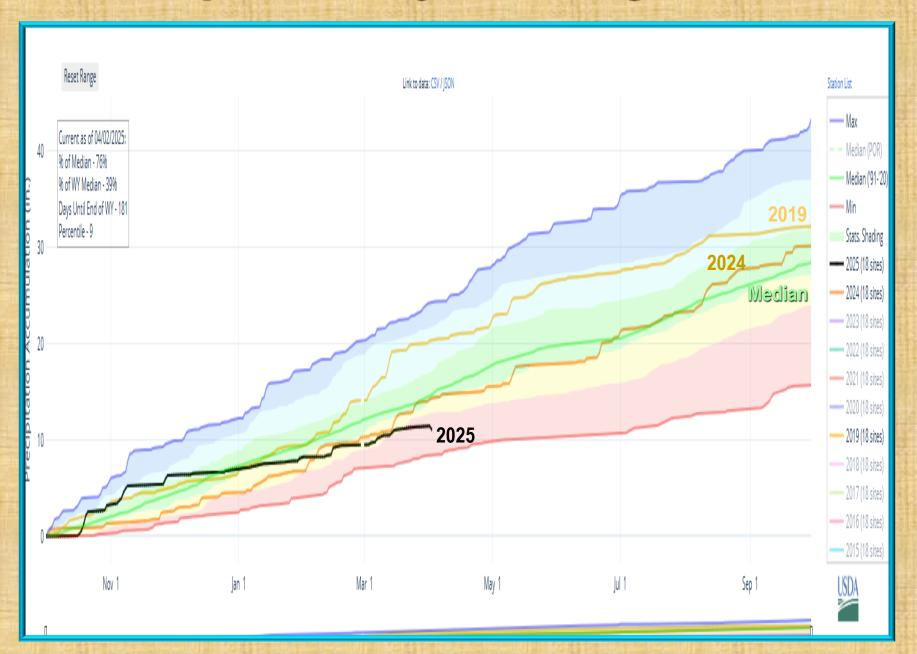
#### Snow Data Upper Rio Grande Basin as of Feb 23, 2025

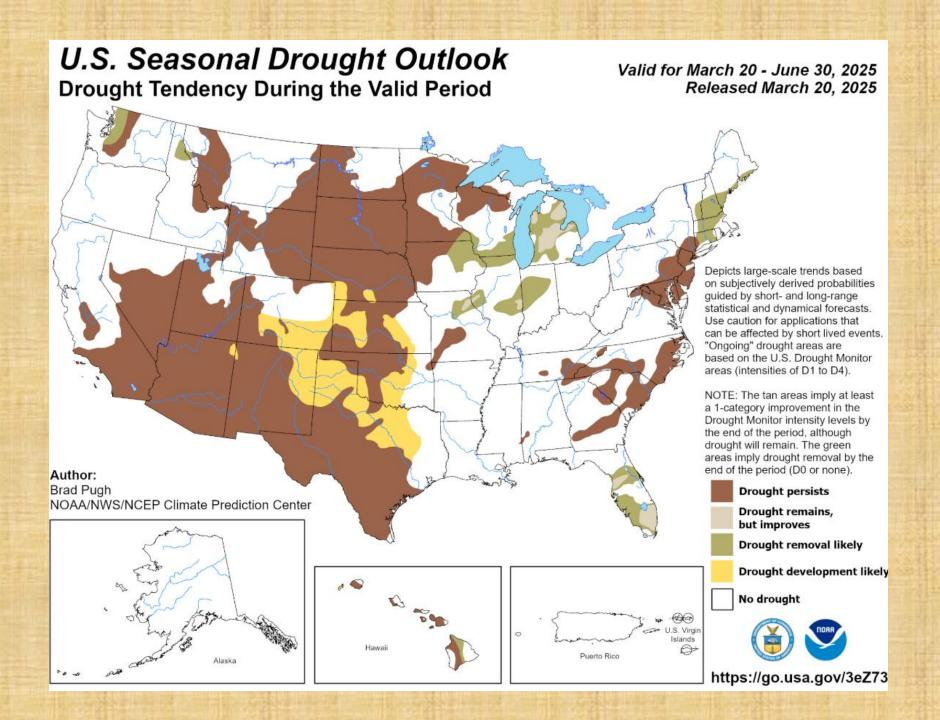


## Snow Water Equivalent as of Mar 31, 2025 Compare to last few years and average values

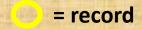


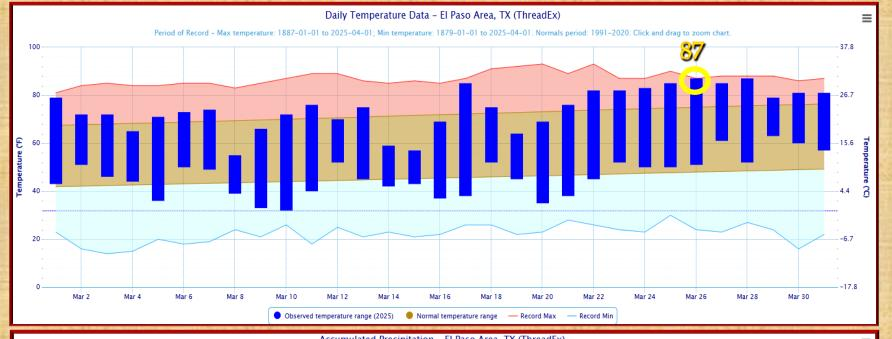
#### Precipitation for the Water YTD Oct 1 - Mar 31, 2025 Compare to last few years and average values

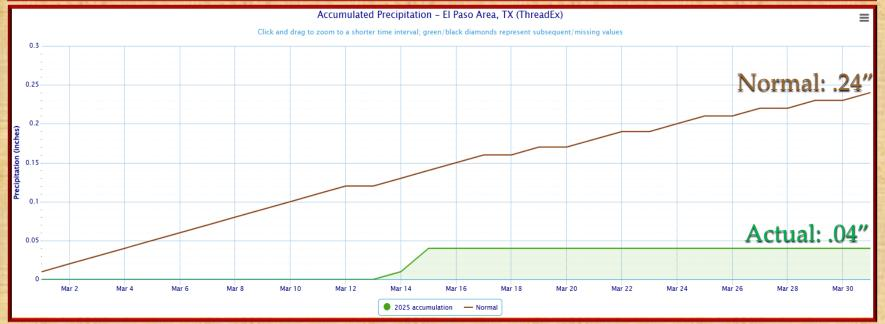




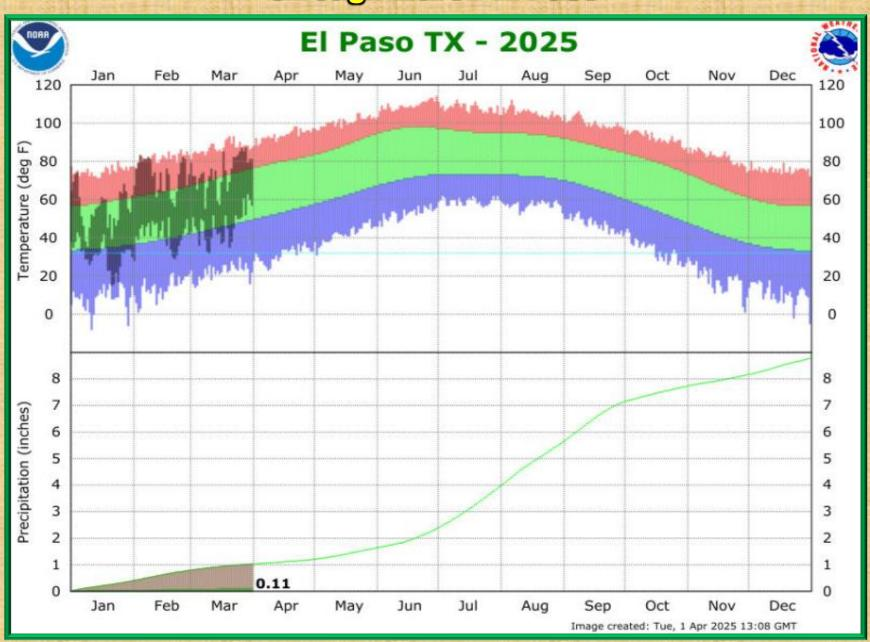
### Temperature and precipitation data for March 2025 in El Paso



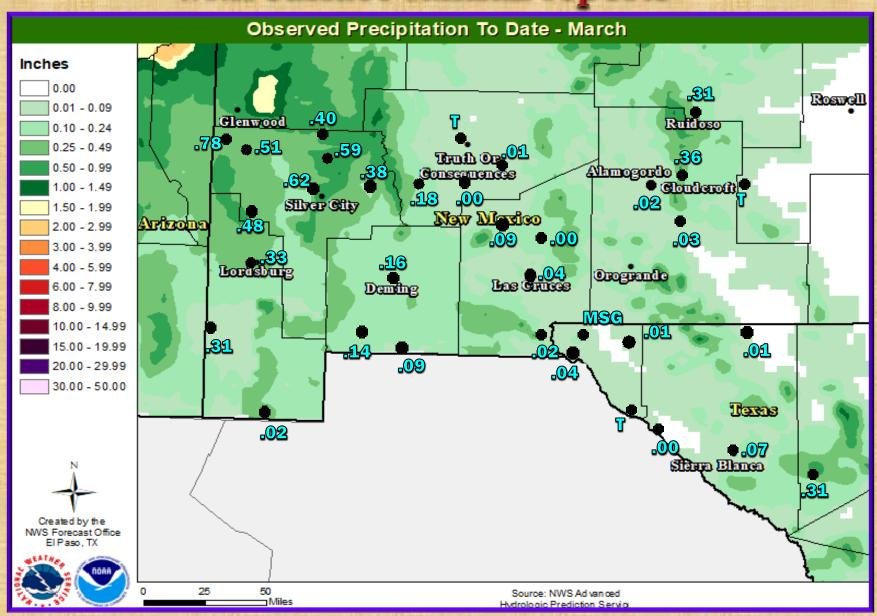




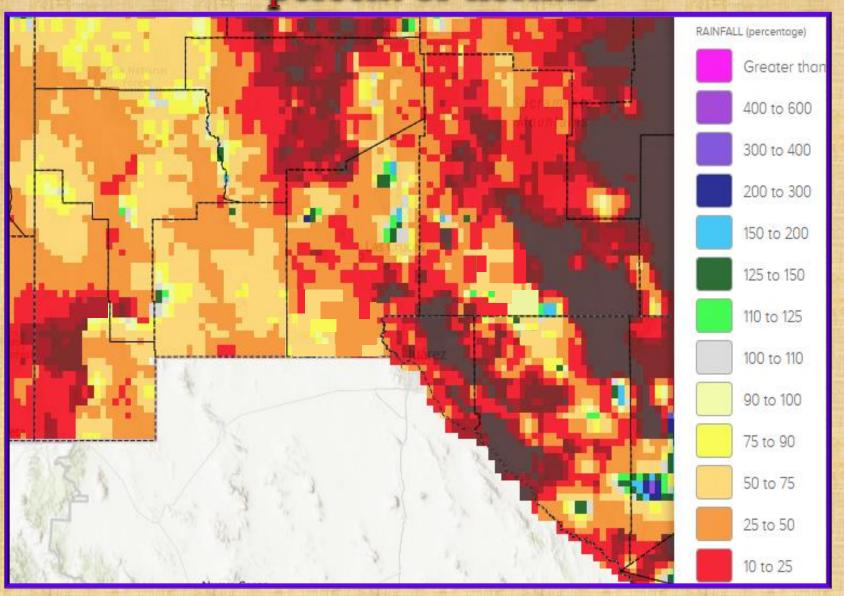
### 2025 Temperature and Precipitation through March El Paso



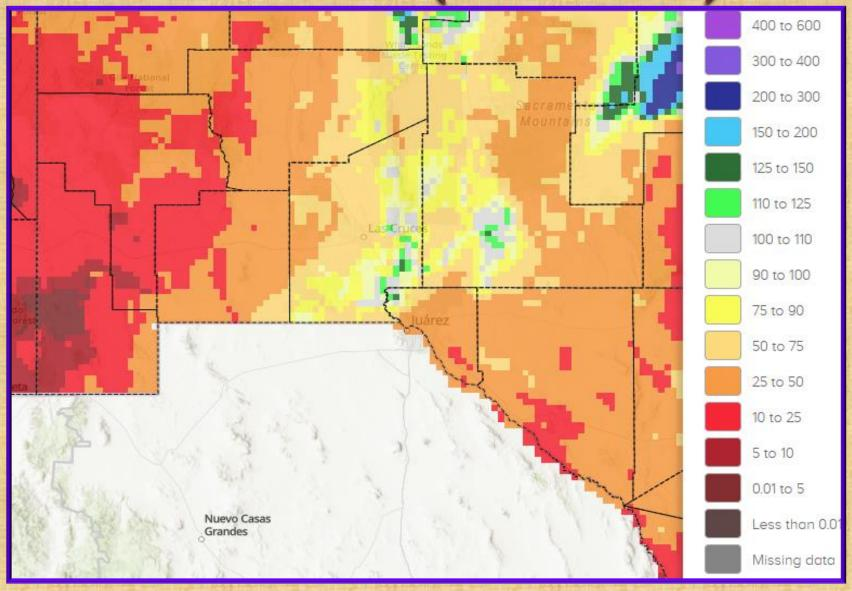
# March 2025 rainfall estimate with surface rainfall reports



# March 2025 rainfall estimate percent of normal



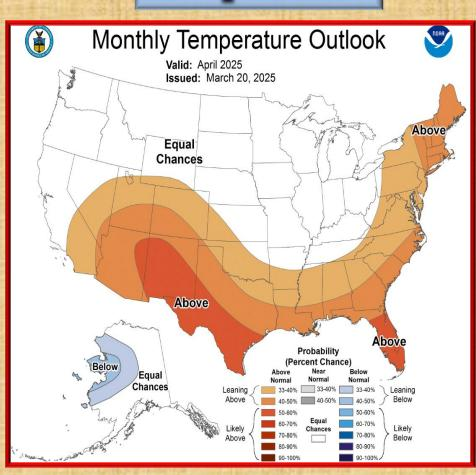
# Radar rainfall estimate percent of normal for the Water Year (Oct 1 – Mar 31)

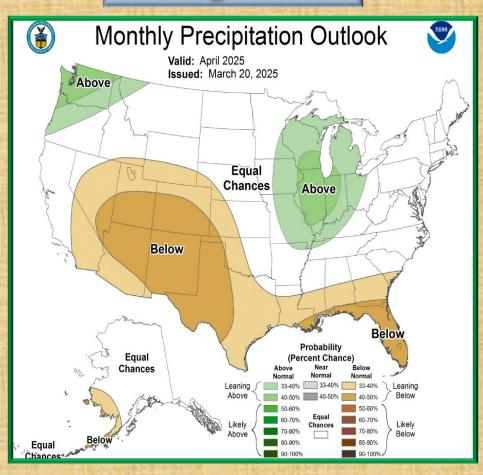


# Temperature and precipitation outlook For Apr 2025

#### Temperature

#### Precipitation

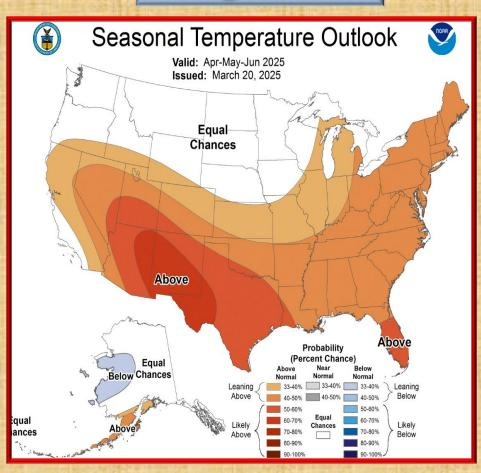


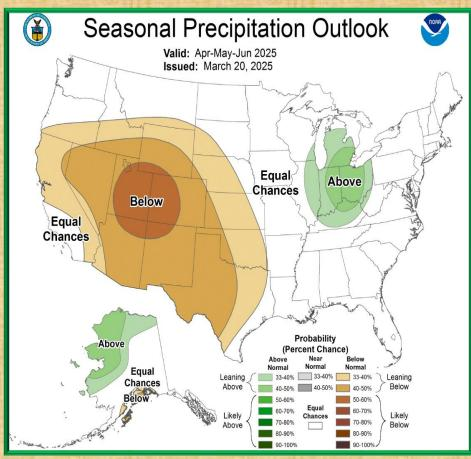


# Temperature and precipitation outlook for Apr-Jun 2025

### Temperature

#### Precipitation

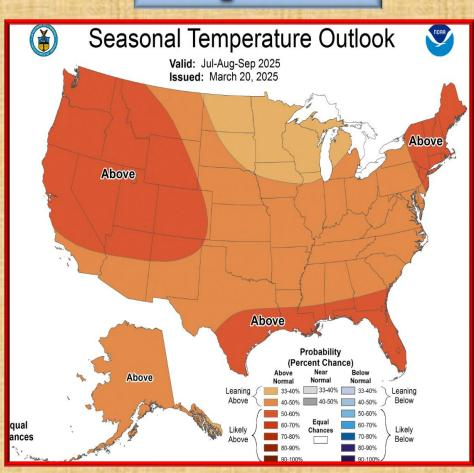


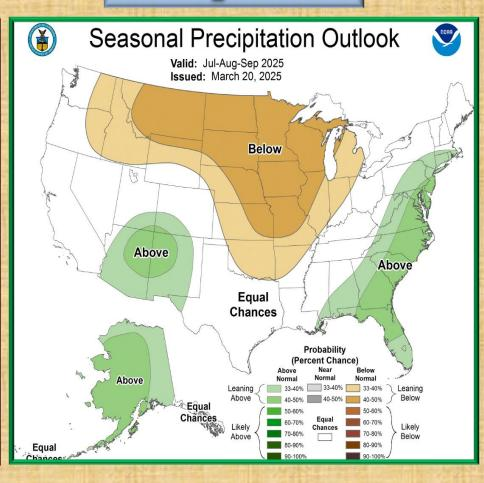


# Temperature and precipitation outlook for Jul-Sep 2025

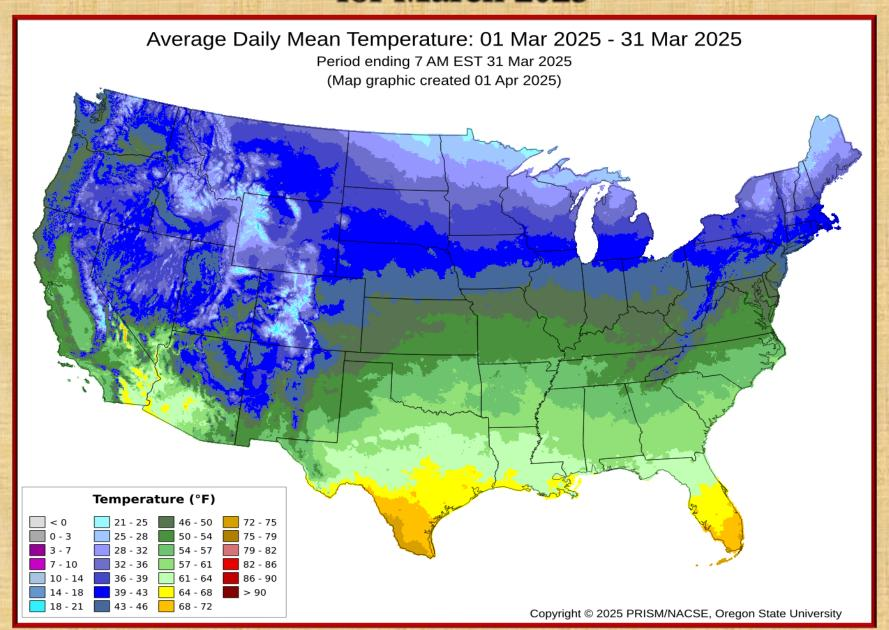
#### Temperature

#### Precipitation

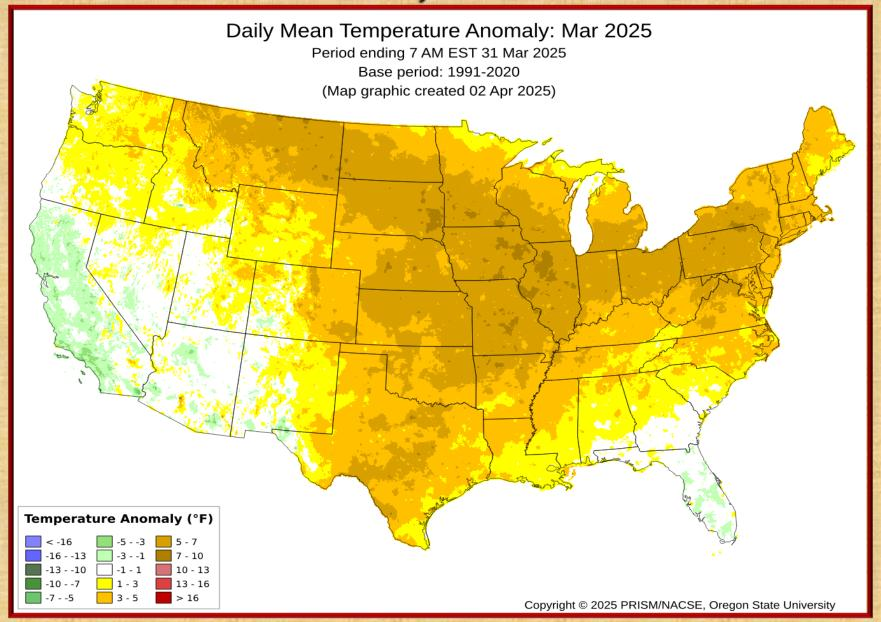




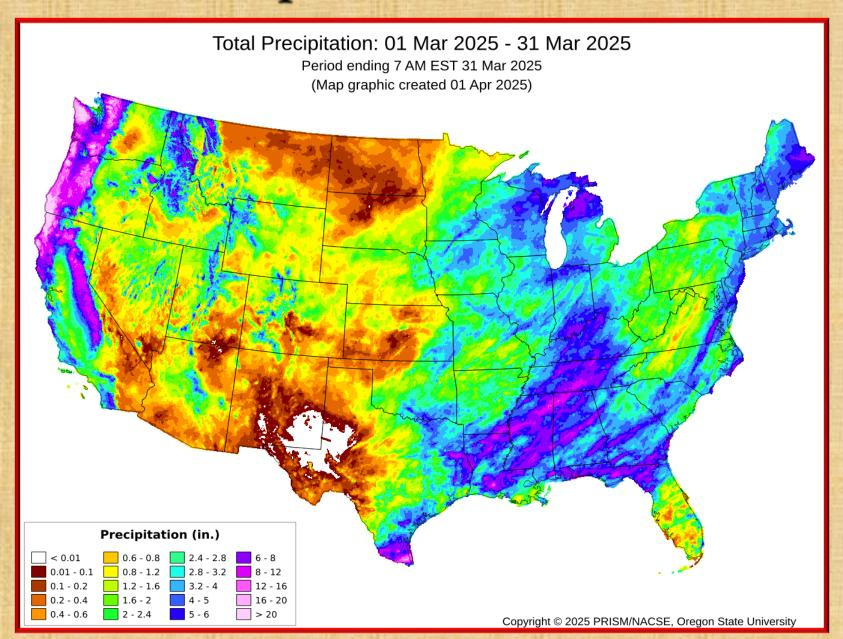
## Average Daily Mean Temperature for March 2025



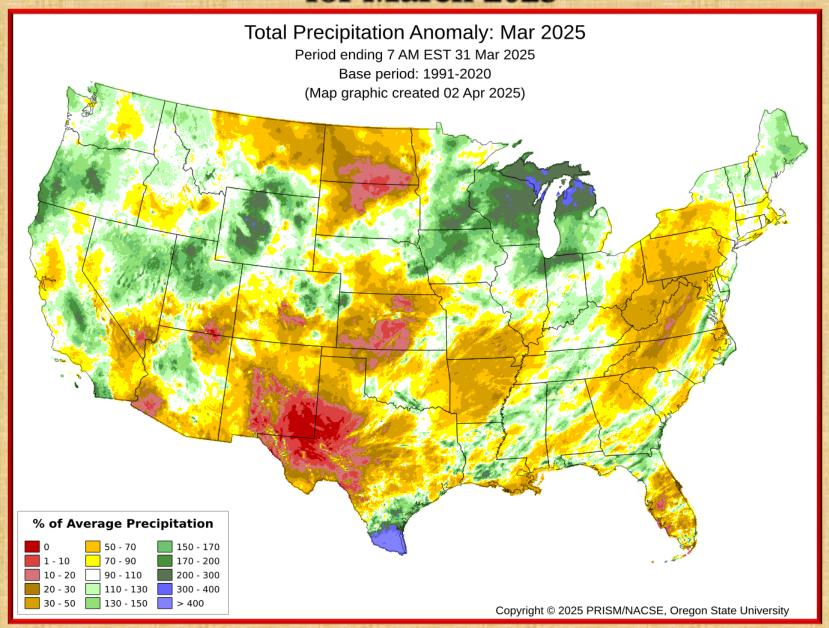
## Daily Mean Temperature Departure from Normal, March 2025



#### Total Precipitation for March 2025



## Percent of Normal Precipitation for March 2025



Date/Time	Location (County)	Event
MAR 3 205 PM	SAN AUGUSTIN PASS-DONA ANA	74 MPH PEAK WIND GUST
MAR 3 225 PM	WSMR MAIN POST-DONA ANA	63 MPH PEAK WIND GUST
MAR 3 1149 AM	HIGH ROLLS-OTERO	59 MPH PEAK WIND GUST
MAR 3 100 PM	T OR C GOLF COURSE-SIERRA	59 MPH PEAK WIND GUST
MAR 3 429 PM	SIERRA BLANCA-HUDSPETH	57 MPH PEAK WIND GUST
MAR 3 817 PM	EL PASO INTL AIRPORT-EL PASO	56 MPH PEAK WIND GUST
MAR 3 141 PM	MESCALERO-OTERO	55 MPH PEAK WIND GUST
MAR 3 837 PM	BIGGS FIELD-EL PASO	54 MPH PEAK WIND GUST
MAR 3 1029 AM	DEMING AIRPORT-LUNA	52 MPH PEAK WIND GUST
MAR 3 505 PM	NORTH LORDSBURG PLAYA-HIDALGO	52 MPH PEAK WIND GUST
MAR 3 124 PM	SANTA TERESA NWS-DONA ANA	52 MPH PEAK WIND GUST
MAR 3 135 PM	LAS CRUCES AIRPORT-DONA ANA	51 MPH PEAK WIND GUST

Date/Time	Location (County)	Event
MAR 3 1241 PM	DELL CITY-HUDSPETH	50 MPH PEAK WIND GUST
MAR 3 300 PM	SILVER CITY MTN VIEW-GRANT	47 MPH PEAK WIND GUST
MAR 3 1115 AM	ALAMOGORDO AIRPORT-OTERO	47 MPH PEAK WIND GUST
MAR 3 1019 AM	HANOVER-GRANT	42 MPH PEAK WIND GUST
MAR 3 145 PM	SPACEPORT AMERICA	42 MPH PEAK WIND GUST
MAR 3 817 PM	EL PASO INTL AIRPORT-EL PASO	56 MPH PEAK WIND GUST
MAR 6 310 PM	SAN AUGUSTIN PASS-DONA ANA	76 MPH PEAK WIND GUST
MAR 6 610 PM	WSMR BLDG 1830-DONA ANA	66 MPH PEAK WIND GUST
MAR 6 400 PM	LORDSBURG PLAYA MP11-HIDALGO	61 MPH PEAK WIND GUST
MAR 6 155 PM	DEMING AIRPORT-LUNA	61 MPH PEAK WIND GUST
MAR 6 418 PM	EL PASO INTL AIRPORT-EL PASO	61 MPH PEAK WIND GUST
MAR 6 239 PM	T OR C AIRPORT-SIERAA	58 MPH PEAK WIND GUST

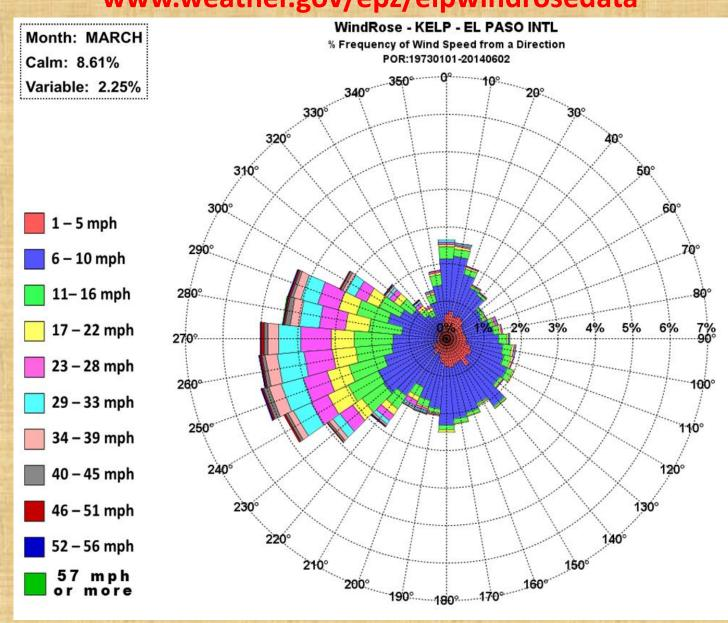
Date/Time	Location (County)	Event
MAR 6 430 PM	HIGH ROLLS-OTERO	55 MPH PEAK WIND GUST
MAR 6 1226 PM	DRIPPING SPRINGS-DONA ANA	52 MPH PEAK WIND GUST
MAR 6 544 PM	SIERRA BLANCA-HUDSPETH	52 MPH PEAK WIND GUST
MAR 6 349 PM	SANTA TERESA NWS-DONA ANA	51 MPH PEAK WIND GUST
MAR 6 355 PM	LAS CRUCES AIRPORT-DONA ANA	48 MPH PEAK WIND GUST
MAR 6 541 PM	MESCALERO-OTERO	48 MPH PEAK WIND GUST
MAR 6 415 PM	CHAPARRAL FIRE STN-DONA ANA	45 MPH PEAK WIND GUST
MAR 6 130 PM	SILVER CITY MTN VIEW-GRANT	45 MPH PEAK WIND GUST
MAR 6 349 PM	HOLLOMAN AFB-OTERO	44 MPH PEAK WIND GUST
MAR 6 235 PM	GRANT CO AIRPORT-GRANT	44 MPH PEAK WIND GUST
MAR 6 1201 PM	MAYHILL-OTERO	43 MPH PEAK WIND GUST
MAR 6 240 PM	SPACEPORT AMERICA-SIERRA	43 MPH PEAK WIND GUST

Date/Time	Location (County)	Event
MAR 14 120 AM	SAN AUGUSTIN PASS-DONA ANA	95 MPH PEAK WIND GUST
MAR 14 149 AM	HIGH ROLLS-OTERO	70 MPH PEAK WIND GUST
MAR 14 455 AM	WSMR MUSEUM-DONA ANA	68 MPH PEAK WIND GUST
MAR 14 241 AM	MESCALERO-OTERO	68 MPH PEAK WIND GUST
MAR 14 123 AM	T OR C AIRPORT-SIERRA	62 MPH PEAK WIND GUST
MAR 14 240 AM	BIGGS AIRFIELD-EL PASO	62 MPH PEAK WIND GUST
MAR 14 1226 AM	DRIPPING SPRINGS-DONA ANA	59 MPH PEAK WIND GUST
MAR 14 125 AM	HOLLOMAN AFB-OTERO	59 MPH PEAK WIND GUST
MAR 14 144 AM	EL PASO INTL AIRPORT-EL PASO	58 MPH PEAK WIND GUST
MAR 18 440 PM	SAN AUGUSTIN PASS-DONA ANA	101 MPH PEAK WIND GUST
MAR 18 355 PM	WSMR MUSEUM-DONA ANA	77 MPH PEAK WIND GUST
MAR 18 622 PM	EL PASO INTL AIRPORT-EL PASO	75 MPH PEAK WIND GUST

Date/Time	Location (County)	Event
MAR 18 217 PM	T OR C AIRPORT-SIERRA	69 MPH PEAK WIND GUST
MAR 18 407 PM	DEMING AIRPORT-LUNA	66 MPH PEAK WIND GUST
MAR 18 537 PM	SIERRA BLANCA-HUDSPETH	63 MPH PEAK WIND GUST
MAR 18 526 PM	DRIPPING SPRINGS-DONA ANA	63 MPH PEAK WIND GUST
MAR 18 341 PM	MESCALERO-OTERO	63 MPH PEAK WIND GUST
MAR 18 1200 PM	MAYHILL-OTERO	62 MPH PEAK WIND GUST
MAR 18 515 PM	LAS CRUCES AIRPORT-DONA ANA	61 MPH PEAK WIND GUST
MAR 18 434 PM	SANTA TERESA NWS-DONA ANA	59 MPH PEAK WIND GUST
MAR 18 235 PM	GRANT CO AIRPORT-GRANT	58 MPH PEAK WIND GUST
MAR 18 404 PM	HOLLOMAN AFB-OTERO	56 MPH PEAK WIND GUST
MAR 18 415 PM	ALAMOGORDO AIRPORT-OTERO	55 MPH PEAK WIND GUST
MAR 18 314 PM	EL PASO NE-EL PASO	52 MPH PEAK WIND GUST

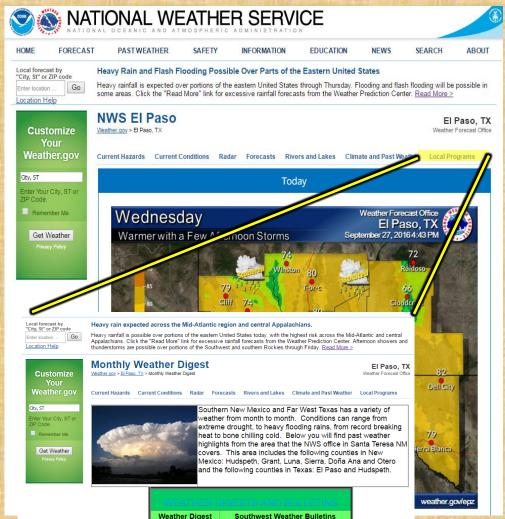
### Special Features

#### www.weather.gov/epz/elpwindrosedata



200°

57 mph



2005 Spring Fall

2006 Spring Fall

2007 Spring Fall

2008 Spring Fall

2009 Spring Fall

2010 Spring Fall

2011 Spring Fall

2012 Spring Fall

2013 Spring Fall 2014 Spring Fall

January February

March

April

May

June

July

August

September

October November December Don't Forget-Current and past issues of our Weather Digest are available on our website at

#### www.weather.gov/epz/

Just click on "Local Programs>Weather Digest", then choose which month's Digest to view. Also, though discontinued, don't forget to check out our back issues of Southwest Weather Bulletin.