


Austin/San Antonio Weather Forecast Office WEATHER EVENT SUMMARY

February 2021 Historical Winter Storm Event South-Central Texas

10-18 February 2021



A Snow-Covered Texas. GeoColor satellite image from the morning of 15 February, 2021.



South-Central Texas Winter Storm Event February 10-18, 2021

Event Summary

Overview

An unprecedented and historical eight-day period of winter weather occurred between 10 February and 18 February across South-Central Texas. The first push of arctic air arrived in the area on 10 February, with the cold air dropping temperatures into the 20s and 30s across most of the area. The first of several frozen precipitation events occurred on the morning of 11 February where up to 0.75 inches of freezing rain accumulated on surfaces in Llano and Burnet Counties and 0.25-0.50 inches of freezing rain accumulated across the Austin metropolitan area with lesser amounts in portions of the Hill Country and New Braunfels area.

For several days, the cold air mass remained in place across South-Central Texas, but a much colder air mass remained stationary across the Northern Plains. This record-breaking arctic air was able to finally move south into the region late on 14 February and into 15 February as a strong upper level low-pressure system moved through the Southern Plains. As this system moved through the region, snow began to fall and temperatures quickly fell into the single digits and teens. Most areas of South-Central Texas picked up at least an inch of snow with the highest amounts seen from Del Rio and Eagle Pass extending to the northeast into the Austin and San Antonio areas. Many areas along and near Interstate 35 reported 3 to 8 inches of snow.

With the cold arctic air mass still in place and temperatures still below freezing, another upper level disturbance approaches from the west. Ahead of it, warm air aloft led to freezing rain across the Hill Country and I-35 corridor on the evening of 16 February and into the morning of the 17th. Widespread areas recorded up to 0.25 inches of additional ice accumulation, with higher amounts of up to 0.6 inches of ice on already iced or snow-covered surfaces. Meanwhile, the upper disturbance sent a reinforcing cold front into the area the evening of the 17th. From the west, mixed precipitation in the form of freezing rain, sleet, graupel, and snow spread east and transitioned to all snow by the following Thursday morning. Significant record snowfall amounts as high as 11 inches fell in the Del Rio area, and the snow area spread east into the I-35 corridor. San Antonio recorded 2-3 inches, and Austin received less than an inch. Areas along Highway 90 between Del Rio and San Antonio picked up 4-7 inches, with some isolated higher totals.

The blast of arctic air broke daily records for climate sites in the region. All climate sites saw 5 to 6 consecutive days of temperature records as well as multiple days of record-breaking snowfall. This unforgettable event had catastrophic impacts to the entire state of Texas, including South Central Texas, with failed power grids, burst water pipes, and limited road and air travel.



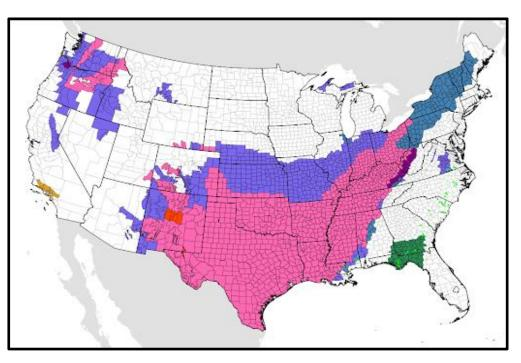
Timeline of Events



South-Central Texas Winter Storm Event February, 2021



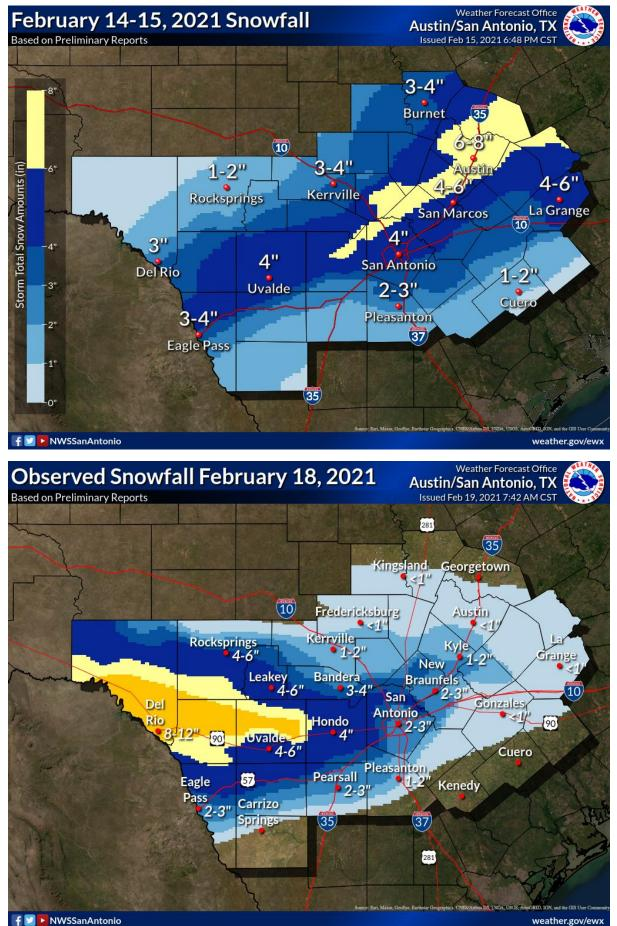




Winter Storm Warnings across the entire State of Texas on February 14, 2021.



Snowfall Event Maps

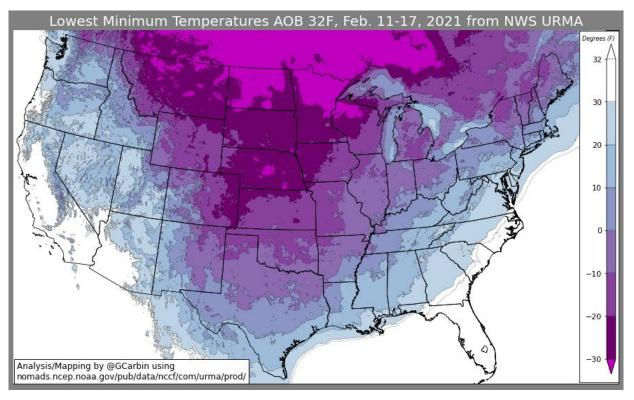






Total Snowfall Event Map (Both snow events)

Minimum Temperature Map





Broken Records for Climate Sites

AUS - Austin Bergstrom International Airport

Date	MaxT/MinT	Records Broken
12 Feb, 2021	34 , 30	Record low MaxT of 34 beats previous record of 37, 1963.
13 Feb, 2021	32 , 28	Record low MaxT of 32 beat previous record of 38, 2004.
14 Feb, 2021	31, 14	Record low MaxT of 31 beat previous record of 33, 1951. Record low MinT of 14 beat previous record of 24, 1999.
15 Feb, 2021	23, 9	Record low MaxT of 23 beat previous record of 43, 1951. Record low MinT of 9 beat previous record of 23, 2007.
16 Feb, 2021	27 , 6	Record low MaxT of 27 beat previous record of 31, 1979. Record low MinT of 6 beat previous record of 20, 2007. THIS IS A NEW FEBRUARY RECORD FOR THE SITE (8, 2/2/1951),
18 Feb, 2021	32 , 27	Record low MaxT of 32 beat previous record of 39, 1979.

Date	Hours Below Freezing	Record Broken
12 - 19 Feb, 2021	164 hrs	Streak of hours <33 began 4 PM 12 Feb and ended prior to 11 AM on the 19th. Total of 6 days 20 hours. Previous record: 4d, 16h (late Jan-early Feb 1951)

Date	Total Snowfall	Record Broken
15 Feb, 2021	6.1"	Record Snowfall breaks previous record of a Trace, 1951.
14 – 15 Feb, 2021	6.4"	Event total 6.4" is highest all time 2-day total (data since 1948)

ATT - Camp Mabry - Austin, TX

Date	MaxT/MinT	Records Broken
13 Feb, 2021	31 , 26	Record low MaxT of 31 beat previous record of 33, 1905.
14 Feb, 2021	30, 13	Record low MaxT of 30 beat previous record of 33, 1951.
15 Feb, 2021	25, 8	Record low MaxT of 25 beat previous record of 38, 1909. Record low MinT of 8 beat previous record of 20, 1909.
16 Feb, 2021	26, 7	Record low MaxT of 26 beat previous record of 40, 1900. Record low MinT of 7 beat previous record of 20, 1903.
18 Feb, 2021	33, 24	Record low MaxT of 33 beat previous record of 37, 1936.

Date	Hours Below Freezing	Record Broken
12 - 18 Feb, 2021	144 hrs	Streak of hours <33 degrees began 4 PM on 12 Feb, ended 4 PM on the 18th (6d0h). Previous record 5d 20h (Dec 21-Dec 27 1983)

Date	Total Snowfall	Record Broken
15 Feb, 2021	5.4"	Record Snowfall breaks previous record of a Trace, 1978.
14 – 15 Feb, 2021	6.4"	Event total 6.4" is the 4th highest recorded at the site (data since 1898)



Broken Records for Climate Sites Continued

SAT - San Antonio International Airport

Date	MaxT/MinT	Records Broken
13 Feb, 2021	32, 29	Record low MaxT of 32 beat previous record of 35, 1905.
14 Feb, 2021	30, 13	Record low MaxT of 30 tied previous record of 30, 2014. Record low MinT of 13 beat previous record of 20, 1905.
15 Feb, 2021	28, 9	Record low MaxT of 28 beat previous record of 31, 1895. Record low MinT of 9 beat previous record of 21, 1909.
16 Feb, 2021	26, 12	Record low MaxT of 26 beat previous record of 37, 1903. Record low MinT of 12 beat previous record of 16, 1895.
18 Feb, 2021	32, 28	Record low MaxT of 32 beat previous record of 39, 2006.

Note...The San Antonio International Airport was below freezing for 4 days 12 hours during this event. This was 1 hour shy of the record set back in late Jan-early Feb 1951.

Date	Total Snowfall	Record Broken
15 Feb, 2021	2.5"	No other snowfall recorded on this date.
14 – 15 Feb, 2021	3.7″	Event total 3.7" is 5th highest all time 2-day total (data since 1895)
18 Feb, 2021	2.5"	No other snowfall recorded on this date.
Feb, 2021	6.2"	New monthly record for February

DRT - Del Rio, TX

Date	MaxT	/MinT	Records I	Records Broken				
13 Feb, 2021	38, 33	8	Record lo	Record low MaxT of 32 beat previous record of 35, 1905.				
14 Feb, 2021	34, 18	3		Record low MaxT of 30 tied previous record of 30, 2014. Record low MinT of 13 beat previous record of 20, 1905.				
*	*		*Incomp system.	*Incomplete data due to communication failure with observing system.				
Date		Total Sn	owfall Record Broken					
18 Feb, 2021		11.2"		NEW ALL-TIME SNOWFALL RECORD FOR THE SITE (prev Feb record 2.7" Feb 8, 1983, prev all-time 24 hr record was 8.6" Jan 12-13, 1985)				

Snowfall Reports

Public Information Statement - Feb 15, 2021

Public Information Statement National Weather Service Austin/San Antonio TX 630 PM CST Mon Feb 15 2021

...24 HOUR SNOWFALL REPORTS...

Location	Amount	Time/Date	Lat/Lon
Texas			
Atascosa County			
Poteet	3.0 in	1231 PM 02/15	29.04N/98.57W
Pandara County			
Bandera County 1 NNW Pipe Creek	5.0 in	0137 PM 02/15	29.72N/98.94W
5 NNE Hill Country State Nat		0313 AM 02/15	29.70N/99.16W
3 W Pipe Creek	4.0 in	0700 AM 02/15	29.72N/98.99W
Medina	3.0 in	0700 AM 02/15	29.80N/99.25W
1 N Medina	3.0 in	0800 AM 02/15	29.81N/99.25W
3 ENE Utopia	3.0 in	0700 AM 02/15	29.63N/99.49W
2 SSE Bandera	2.8 in	0900 AM 02/15	29.70N/99.06W
Bastrop County			
4 ESE Wyldwood	5.5 in	1140 AM 02/15	30.11N/97.41W
3 WNW Wyldwood	5.5 in	0949 AM 02/15	30.14N/97.52W
Bastrop	4.5 in	1048 AM 02/15	30.11N/97.31W
1 WSW Bastrop	4.3 in	1141 AM 02/15	30.11N/97.32W
1 WNW McDade	4.0 in	0700 AM 02/15	30.29N/97.25W
3 E Wyldwood	4.0 in	0854 AM 02/15	30.13N/97.42W
4 E Circle D-KC Estate	2.0 in	0700 AM 02/15	30.16N/97.17W
Bexar County			
1 N Sea World	6.0 in	1111 AM 02/15	29.48N/98.70W
2 SE Leon Valley	6.0 in	0952 AM 02/15	29.47N/98.59W
3 ESE Sea World	5.5 in	0925 AM 02/15	29.44N/98.66W
Leon Springs	5.5 in	0856 AM 02/15	29.67N/98.63W
2 W Olmos Park	5.0 in	1045 AM 02/15	29.47N/98.52W
Timberwood Park	5.0 in	0918 AM 02/15	29.71N/98.48W
2 NNW Helotes	5.0 in	0133 AM 02/15	29.59N/98.71W
2 SE Helotes	4.6 in	0943 AM 02/15	29.55N/98.67W
3 SSE Bulverde	4.5 in	0240 AM 02/15	29.70N/98.43W
2 WNW Castle Hills	4.5 in	0230 AM 02/15	29.54N/98.55W
3 N Hollywood Park China Grove	4.0 in	0228 AM 02/15	29.64N/98.49W
	4.0 in	0600 AM 02/15	29.40N/98.35W
1 NNE Universal City 4 SSE Timberwood Park	4.0 in 4.0 in	0905 AM 02/15 1225 PM 02/15	29.56N/98.30W 29.65N/98.46W
6 WSW Sea World	4.0 in 4.0 in	0928 AM 02/15	29.42N/98.78W
4 ENE Lackland AFB	4.0 in		/
1 S Balcones Heights	4.0 in	0903 AM 02/15 0837 AM 02/15	29.40N/98.56W 29.48N/98.55W
2 NE Saint Hedwig	3.5 in	0721 AM 02/15	29.44N/98.17W
1 E Hollywood Park	3.5 in	1026 AM 02/15	
Converse	3.5 in	0934 AM 02/15	
2 WSW Shavano Park	3.0 in		
Plance County			
Blanco County 3 NE Hye	4.0 in	0830 AM 02/15	30.28N/98.53W
3 SSE Blanco	4.0 in 4.0 in	0900 AM 02/15	
	··· · ±11		20.0000, 20.110



During the Country			
Burnet County 5 NNW Burnet	5.0 in	0700 AM 02/15	30.83N/98.26W
Granite Shoals	3.8 in	0930 AM 02/15	30.59N/98.38W
2 NE Bertram	3.5 in	0700 AM 02/15	30.77N/98.02W
Burnet	3.3 in	0700 AM 02/15 0700 AM 02/15	30.76N/98.23W
Marble Falls	3.0 in	0930 AM 02/15	30.58N/98.27W
Marbie Falls	J. 0 III	0550 AM 02/15	30.30N/ 90.2/W
Caldwell County			
2 SW Lockhart	4.8 in	1237 PM 02/15	29.86N/97.70W
6 SSE Dale	3.5 in	1142 AM 02/15	29.84N/97.54W
3 ENE Fentress	3.5 in	1223 PM 02/15	29.77N/97.72W
Lockhart	3.5 in	0915 AM 02/15	29.89N/97.67W
7 SE Dale	3.3 in	1238 PM 02/15	29.86N/97.47W
Comal County			
Canyon Lake	6.2 in	0944 AM 02/15	29.88N/98.26W
3 N Spring Branch	6.0 in	1011 AM 02/15	29.93N/98.40W
2 NNE Bulverde	5.8 in	0853 AM 02/15	29.76N/98.44W
New Braunfels	5.5 in	1227 PM 02/15	29.71N/98.13W
1 WNW New Braunfels	5.5 in	1037 AM 02/15	29.71N/98.14W
3 N Spring Branch	5.2 in	0900 AM 02/15	29.92N/98.41W
7 NNE New Braunfels	4.5 in	0331 AM 02/15	29.79N/98.07W
4 ENE New Braunfels	4.0 in	0105 PM 02/15	29.72N/98.06W
DeWitt County		0.000	0.0 0.000 /0.0 0.000
3 NNE Meyersville	1.7 in	0600 AM 02/15	28.97N/97.29W
Dimmit County	1	0000 716 00 /15	00 501 (00 017
3 E Carrizo Springs	1.5 in		28.52N/99.81W
2 SSW Carrizo Springs	1.3 in	0700 AM 02/15	28.49N/99.87W
Fayette County			
		1122 704 00/15	
WSW IS Crango			
1 WSW La Grange	5.5 in	1133 AM 02/15	
I WSW La Grange Muldoon	5.5 in 3.5 in	1042 AM 02/15	29.90N/96.89W 29.82N/97.07W
Muldoon			
Muldoon Frio County	3.5 in	1042 AM 02/15	29.82N/97.07W
Muldoon Frio County 9 S Frio Town	3.5 in 4.5 in	1042 AM 02/15 1158 AM 02/15	29.82N/97.07W 28.89N/99.34W
Muldoon Frio County 9 S Frio Town 6 ESE Frio Town	3.5 in 4.5 in 2.0 in	1042 AM 02/15 1158 AM 02/15 1000 AM 02/15	29.82N/97.07W 28.89N/99.34W 28.97N/99.23W
Muldoon Frio County 9 S Frio Town	3.5 in 4.5 in	1042 AM 02/15 1158 AM 02/15	29.82N/97.07W 28.89N/99.34W
Muldoon Frio County 9 S Frio Town 6 ESE Frio Town Dilley	3.5 in 4.5 in 2.0 in	1042 AM 02/15 1158 AM 02/15 1000 AM 02/15	29.82N/97.07W 28.89N/99.34W 28.97N/99.23W
Muldoon Frio County 9 S Frio Town 6 ESE Frio Town	3.5 in 4.5 in 2.0 in	1042 AM 02/15 1158 AM 02/15 1000 AM 02/15	29.82N/97.07W 28.89N/99.34W 28.97N/99.23W 28.66N/99.17W
Muldoon Frio County 9 S Frio Town 6 ESE Frio Town Dilley Gillespie County	3.5 in 4.5 in 2.0 in 1.0 in	1042 AM 02/15 1158 AM 02/15 1000 AM 02/15 0630 AM 02/15	29.82N/97.07W 28.89N/99.34W 28.97N/99.23W 28.66N/99.17W
Muldoon Frio County 9 S Frio Town 6 ESE Frio Town Dilley Gillespie County	3.5 in 4.5 in 2.0 in 1.0 in	1042 AM 02/15 1158 AM 02/15 1000 AM 02/15 0630 AM 02/15	29.82N/97.07W 28.89N/99.34W 28.97N/99.23W 28.66N/99.17W
Muldoon Frio County 9 S Frio Town 6 ESE Frio Town Dilley Gillespie County 4 W Fredericksburg	3.5 in 4.5 in 2.0 in 1.0 in	1042 AM 02/15 1158 AM 02/15 1000 AM 02/15 0630 AM 02/15	29.82N/97.07W 28.89N/99.34W 28.97N/99.23W 28.66N/99.17W 30.27N/98.94W 29.31N/97.41W
Muldoon Frio County 9 S Frio Town 6 ESE Frio Town Dilley Gillespie County 4 W Fredericksburg Gonzales County	3.5 in 4.5 in 2.0 in 1.0 in 2.5 in	1042 AM 02/15 1158 AM 02/15 1000 AM 02/15 0630 AM 02/15 0124 AM 02/15 0700 AM 02/15	29.82N/97.07W 28.89N/99.34W 28.97N/99.23W 28.66N/99.17W 30.27N/98.94W 29.31N/97.41W
Muldoon Frio County 9 S Frio Town 6 ESE Frio Town Dilley Gillespie County 4 W Fredericksburg Gonzales County 2 N Cheapside Gonzales	3.5 in 4.5 in 2.0 in 1.0 in 2.5 in 3.5 in	1042 AM 02/15 1158 AM 02/15 1000 AM 02/15 0630 AM 02/15 0124 AM 02/15 0700 AM 02/15	29.82N/97.07W 28.89N/99.34W 28.97N/99.23W 28.66N/99.17W 30.27N/98.94W 29.31N/97.41W
Muldoon Frio County 9 S Frio Town 6 ESE Frio Town Dilley Gillespie County 4 W Fredericksburg Gonzales County 2 N Cheapside Gonzales Guadalupe County	<pre>3.5 in 4.5 in 2.0 in 1.0 in 2.5 in 3.5 in 3.0 in</pre>	1042 AM 02/15 1158 AM 02/15 1000 AM 02/15 0630 AM 02/15 0124 AM 02/15 0700 AM 02/15 1110 AM 02/15	29.82N/97.07W 28.89N/99.34W 28.97N/99.23W 28.66N/99.17W 30.27N/98.94W 29.31N/97.41W 29.51N/97.45W
Muldoon Frio County 9 S Frio Town 6 ESE Frio Town Dilley Gillespie County 4 W Fredericksburg Gonzales County 2 N Cheapside Gonzales Guadalupe County 3 SE Kingsbury	<pre>3.5 in 4.5 in 2.0 in 1.0 in 2.5 in 3.5 in 3.0 in 6.0 in</pre>	1042 AM 02/15 1158 AM 02/15 1000 AM 02/15 0630 AM 02/15 0124 AM 02/15 0700 AM 02/15 1110 AM 02/15 1134 AM 02/15	29.82N/97.07W 28.89N/99.34W 28.97N/99.23W 28.66N/99.17W 30.27N/98.94W 29.31N/97.41W 29.51N/97.45W 29.63N/97.79W
Muldoon Frio County 9 S Frio Town 6 ESE Frio Town Dilley Gillespie County 4 W Fredericksburg Gonzales County 2 N Cheapside Gonzales Guadalupe County 3 SE Kingsbury 5 NW Geronimo	<pre>3.5 in 4.5 in 2.0 in 1.0 in 2.5 in 3.5 in 3.0 in 6.0 in 5.0 in</pre>	1042 AM 02/15 1158 AM 02/15 1000 AM 02/15 0630 AM 02/15 0124 AM 02/15 0700 AM 02/15 1110 AM 02/15 1134 AM 02/15 0335 AM 02/15	29.82N/97.07W 28.89N/99.34W 28.97N/99.23W 28.66N/99.17W 30.27N/98.94W 29.31N/97.41W 29.51N/97.45W 29.63N/97.79W 29.70N/98.03W
<pre>MuldoonFrio County 9 S Frio Town 6 ESE Frio Town DilleyGillespie County 4 W FredericksburgGonzales County 2 N Cheapside GonzalesGuadalupe County 3 SE Kingsbury 5 NW Geronimo 3 NNW Cibolo</pre>	<pre>3.5 in 4.5 in 2.0 in 1.0 in 2.5 in 3.5 in 3.0 in 6.0 in 5.0 in 5.0 in</pre>	1042 AM 02/15 1158 AM 02/15 1000 AM 02/15 0630 AM 02/15 0124 AM 02/15 0700 AM 02/15 1110 AM 02/15 1134 AM 02/15 0335 AM 02/15 1131 AM 02/15	29.82N/97.07W 28.89N/99.34W 28.97N/99.23W 28.66N/99.17W 30.27N/98.94W 29.31N/97.41W 29.51N/97.45W 29.63N/97.79W 29.70N/98.03W 29.61N/98.25W
<pre>MuldoonFrio County 9 S Frio Town 6 ESE Frio Town DilleyGillespie County 4 W FredericksburgGonzales County 2 N Cheapside GonzalesGuadalupe County 3 SE Kingsbury 5 NW Geronimo 3 NNW Cibolo 4 NE New Berlin</pre>	<pre>3.5 in 4.5 in 2.0 in 1.0 in 2.5 in 3.5 in 3.0 in 6.0 in 5.0 in 5.0 in 4.5 in</pre>	1042 AM 02/15 1158 AM 02/15 1000 AM 02/15 0630 AM 02/15 0124 AM 02/15 0700 AM 02/15 1110 AM 02/15 1134 AM 02/15 0335 AM 02/15 1131 AM 02/15 0700 AM 02/15	29.82N/97.07W 28.89N/99.34W 28.97N/99.23W 28.66N/99.17W 30.27N/98.94W 29.31N/97.41W 29.51N/97.45W 29.63N/97.79W 29.70N/98.03W 29.61N/98.25W 29.50N/98.04W
Muldoon Frio County 9 S Frio Town 6 ESE Frio Town Dilley Gillespie County 4 W Fredericksburg Gonzales County 2 N Cheapside Gonzales Guadalupe County 3 SE Kingsbury 5 NW Geronimo 3 NNW Cibolo 4 NE New Berlin 2 SSE New Braunfels	<pre>3.5 in 4.5 in 2.0 in 1.0 in 2.5 in 3.5 in 3.0 in 6.0 in 5.0 in 5.0 in 4.5 in 4.0 in</pre>	1042 AM 02/15 1158 AM 02/15 1000 AM 02/15 0630 AM 02/15 0124 AM 02/15 0700 AM 02/15 110 AM 02/15 1134 AM 02/15 131 AM 02/15 131 AM 02/15 1056 AM 02/15	29.82N/97.07W 28.89N/99.34W 28.97N/99.23W 28.66N/99.17W 30.27N/98.94W 29.31N/97.41W 29.51N/97.45W 29.63N/97.79W 29.70N/98.03W 29.61N/98.25W 29.50N/98.04W 29.67N/98.11W
<pre>MuldoonFrio County 9 S Frio Town 6 ESE Frio Town DilleyGillespie County 4 W FredericksburgGonzales County 2 N Cheapside GonzalesGuadalupe County 3 SE Kingsbury 5 NW Geronimo 3 NNW Cibolo 4 NE New Berlin 2 SSE New Braunfels 1 SSW Seguin</pre>	<pre>3.5 in 4.5 in 2.0 in 1.0 in 2.5 in 3.5 in 3.0 in 6.0 in 5.0 in 5.0 in 4.5 in 4.0 in 3.0 in</pre>	1042 AM 02/15 1158 AM 02/15 1000 AM 02/15 0630 AM 02/15 0124 AM 02/15 0700 AM 02/15 1110 AM 02/15 1134 AM 02/15 1131 AM 02/15 1131 AM 02/15 1056 AM 02/15 0700 AM 02/15	29.82N/97.07W 28.89N/99.34W 28.97N/99.23W 28.66N/99.17W 30.27N/98.94W 29.31N/97.41W 29.51N/97.45W 29.63N/97.79W 29.70N/98.03W 29.61N/98.25W 29.50N/98.04W 29.67N/98.11W 29.55N/97.97W
Muldoon Frio County 9 S Frio Town 6 ESE Frio Town Dilley Gillespie County 4 W Fredericksburg Gonzales County 2 N Cheapside Gonzales Guadalupe County 3 SE Kingsbury 5 NW Geronimo 3 NNW Cibolo 4 NE New Berlin 2 SSE New Braunfels 1 SSW Seguin 1 NNE Geronimo	<pre>3.5 in 4.5 in 2.0 in 1.0 in 2.5 in 3.5 in 3.0 in 6.0 in 5.0 in 5.0 in 4.5 in 4.0 in 3.0 in 3.0 in</pre>	1042 AM 02/15 1158 AM 02/15 1000 AM 02/15 0630 AM 02/15 0124 AM 02/15 0700 AM 02/15 1110 AM 02/15 1134 AM 02/15 0335 AM 02/15 1131 AM 02/15 0700 AM 02/15 1056 AM 02/15 0700 AM 02/15 0700 AM 02/15	29.82N/97.07W 28.89N/99.34W 28.97N/99.23W 28.66N/99.17W 30.27N/98.94W 29.31N/97.41W 29.51N/97.45W 29.63N/97.79W 29.70N/98.03W 29.61N/98.25W 29.50N/98.04W 29.67N/98.11W 29.55N/97.97W 29.68N/97.96W
<pre>MuldoonFrio County 9 S Frio Town 6 ESE Frio Town DilleyGillespie County 4 W FredericksburgGonzales County 2 N Cheapside GonzalesGuadalupe County 3 SE Kingsbury 5 NW Geronimo 3 NNW Cibolo 4 NE New Berlin 2 SSE New Braunfels 1 SSW Seguin</pre>	<pre>3.5 in 4.5 in 2.0 in 1.0 in 2.5 in 3.5 in 3.0 in 6.0 in 5.0 in 5.0 in 4.5 in 4.0 in 3.0 in</pre>	1042 AM 02/15 1158 AM 02/15 1000 AM 02/15 0630 AM 02/15 0124 AM 02/15 0700 AM 02/15 1110 AM 02/15 1134 AM 02/15 1131 AM 02/15 1131 AM 02/15 1056 AM 02/15 0700 AM 02/15	29.82N/97.07W 28.89N/99.34W 28.97N/99.23W 28.66N/99.17W 30.27N/98.94W 29.31N/97.41W 29.51N/97.45W 29.63N/97.79W 29.70N/98.03W 29.61N/98.25W 29.50N/98.04W 29.67N/98.11W 29.55N/97.97W 29.68N/97.96W
<pre>MuldoonFrio County 9 S Frio Town 6 ESE Frio Town DilleyGillespie County 4 W FredericksburgGonzales County 2 N Cheapside GonzalesGuadalupe County 3 SE Kingsbury 5 NW Geronimo 3 NNW Cibolo 4 NE New Berlin 2 SSE New Braunfels 1 SSW Seguin 1 NNE Geronimo 4 WNW Geronimo</pre>	<pre>3.5 in 4.5 in 2.0 in 1.0 in 2.5 in 3.5 in 3.0 in 6.0 in 5.0 in 5.0 in 4.5 in 4.0 in 3.0 in 3.0 in</pre>	1042 AM 02/15 1158 AM 02/15 1000 AM 02/15 0630 AM 02/15 0124 AM 02/15 0700 AM 02/15 1110 AM 02/15 1134 AM 02/15 0335 AM 02/15 1131 AM 02/15 0700 AM 02/15 1056 AM 02/15 0700 AM 02/15 0700 AM 02/15	29.82N/97.07W 28.89N/99.34W 28.97N/99.23W 28.66N/99.17W 30.27N/98.94W 29.31N/97.41W 29.51N/97.45W 29.63N/97.79W 29.70N/98.03W 29.61N/98.25W 29.50N/98.04W 29.67N/98.11W 29.55N/97.97W 29.68N/97.96W
<pre>MuldoonFrio County 9 S Frio Town 6 ESE Frio Town DilleyGillespie County 4 W FredericksburgGonzales County 2 N Cheapside GonzalesGuadalupe County 3 SE Kingsbury 5 NW Geronimo 3 NNW Cibolo 4 NE New Berlin 2 SSE New Braunfels 1 SSW Seguin 1 NNE Geronimo 4 WNW GeronimoHays County</pre>	<pre>3.5 in 4.5 in 2.0 in 1.0 in 2.5 in 3.5 in 3.0 in 6.0 in 5.0 in 5.0 in 4.5 in 4.0 in 3.0 in 3.0 in 2.5 in</pre>	1042 AM 02/15 1158 AM 02/15 1000 AM 02/15 0630 AM 02/15 0124 AM 02/15 1100 AM 02/15 1110 AM 02/15 1131 AM 02/15 131 AM 02/15 1056 AM 02/15 0700 AM 02/15 0700 AM 02/15 0700 AM 02/15 0700 AM 02/15 0700 AM 02/15	29.82N/97.07W 28.89N/99.34W 28.97N/99.23W 28.66N/99.17W 30.27N/98.94W 29.31N/97.41W 29.51N/97.45W 29.63N/97.79W 29.70N/98.03W 29.61N/98.25W 29.50N/98.04W 29.67N/98.11W 29.55N/97.97W 29.68N/97.96W 29.70N/98.03W
Muldoon Frio County 9 S Frio Town 6 ESE Frio Town Dilley Gillespie County 4 W Fredericksburg Gonzales County 2 N Cheapside Gonzales Guadalupe County 3 SE Kingsbury 5 NW Geronimo 3 NNW Cibolo 4 NE New Berlin 2 SSE New Braunfels 1 SSW Seguin 1 NNE Geronimo 4 WNW Geronimo Hays County 2 SSW Driftwood	<pre>3.5 in 4.5 in 2.0 in 1.0 in 2.5 in 3.5 in 3.0 in 6.0 in 5.0 in 5.0 in 4.5 in 4.0 in 3.0 in 3.0 in 2.5 in 7.5 in</pre>	1042 AM 02/15 1158 AM 02/15 1000 AM 02/15 0630 AM 02/15 0124 AM 02/15 0700 AM 02/15 1110 AM 02/15 1134 AM 02/15 135 AM 02/15 131 AM 02/15 1056 AM 02/15 0700 AM 02/15 0700 AM 02/15 0700 AM 02/15 0700 AM 02/15 0700 AM 02/15	29.82N/97.07W 28.89N/99.34W 28.97N/99.23W 28.66N/99.17W 30.27N/98.94W 29.31N/97.41W 29.51N/97.45W 29.63N/97.79W 29.70N/98.03W 29.61N/98.25W 29.50N/98.04W 29.55N/97.97W 29.55N/97.97W 29.68N/97.96W 29.70N/98.03W
Muldoon Frio County 9 S Frio Town 6 ESE Frio Town Dilley Gillespie County 4 W Fredericksburg Gonzales County 2 N Cheapside Gonzales Guadalupe County 3 SE Kingsbury 5 NW Geronimo 3 NNW Cibolo 4 NE New Berlin 2 SSE New Braunfels 1 SSW Seguin 1 NNE Geronimo 4 WNW Geronimo Hays County 2 SSW Driftwood 4 WNW Woodcreek	<pre>3.5 in 4.5 in 2.0 in 1.0 in 2.5 in 3.5 in 3.0 in 3.0 in 5.0 in 4.5 in 4.0 in 3.0 in 3.0 in 2.5 in 7.5 in 7.1 in</pre>	1042 AM 02/15 1158 AM 02/15 1000 AM 02/15 0630 AM 02/15 0124 AM 02/15 0700 AM 02/15 110 AM 02/15 1134 AM 02/15 135 AM 02/15 131 AM 02/15 1056 AM 02/15 1056 AM 02/15 0700 AM 02/15 0700 AM 02/15 0103 AM 02/15 0800 AM 02/15	29.82N/97.07W 28.89N/99.34W 28.97N/99.23W 28.66N/99.17W 30.27N/98.94W 29.31N/97.41W 29.51N/97.45W 29.63N/97.79W 29.70N/98.03W 29.61N/98.25W 29.61N/98.25W 29.65N/97.97W 29.68N/97.96W 29.70N/98.03W 30.09N/98.05W 30.06N/98.17W
Muldoon Frio County 9 S Frio Town 6 ESE Frio Town Dilley Gillespie County 4 W Fredericksburg Gonzales County 2 N Cheapside Gonzales Guadalupe County 3 SE Kingsbury 5 NW Geronimo 3 NNW Cibolo 4 NE New Berlin 2 SSE New Braunfels 1 SSW Seguin 1 NNE Geronimo 4 WNW Geronimo Hays County 2 SSW Driftwood 4 WNW Woodcreek 5 WNW San Marcos	<pre>3.5 in 4.5 in 2.0 in 1.0 in 2.5 in 3.5 in 3.0 in 6.0 in 5.0 in 5.0 in 4.5 in 4.0 in 3.0 in 3.0 in 2.5 in 7.5 in 7.1 in 7.0 in</pre>	1042 AM 02/15 1158 AM 02/15 1000 AM 02/15 0630 AM 02/15 0124 AM 02/15 0700 AM 02/15 110 AM 02/15 1131 AM 02/15 1035 AM 02/15 1056 AM 02/15 0700 AM 02/15 0700 AM 02/15 0700 AM 02/15 0103 AM 02/15 0103 AM 02/15 0103 AM 02/15	29.82N/97.07W 28.89N/99.34W 28.97N/99.23W 28.66N/99.17W 30.27N/98.94W 29.31N/97.41W 29.51N/97.45W 29.63N/97.79W 29.70N/98.03W 29.61N/98.25W 29.61N/98.25W 29.67N/98.11W 29.55N/97.97W 29.68N/97.96W 29.70N/98.03W 30.09N/98.05W 30.06N/98.17W 29.91N/98.02W
Muldoon Frio County 9 S Frio Town 6 ESE Frio Town Dilley Gillespie County 4 W Fredericksburg Gonzales County 2 N Cheapside Gonzales Guadalupe County 3 SE Kingsbury 5 NW Geronimo 3 NNW Cibolo 4 NE New Berlin 2 SSE New Braunfels 1 SSW Seguin 1 NNE Geronimo 4 WNW Geronimo Hays County 2 SSW Driftwood 4 WNW Woodcreek 5 WNW San Marcos 4 WSW Wimberley	<pre>3.5 in 4.5 in 2.0 in 1.0 in 2.5 in 3.5 in 3.0 in 3.0 in 5.0 in 5.0 in 4.5 in 4.0 in 3.0 in 3.0 in 2.5 in 7.5 in 7.1 in 7.0 in 6.0 in</pre>	1042 AM 02/15 1158 AM 02/15 1000 AM 02/15 0630 AM 02/15 0124 AM 02/15 0700 AM 02/15 110 AM 02/15 1134 AM 02/15 135 AM 02/15 135 AM 02/15 1056 AM 02/15 0700 AM 02/15 0700 AM 02/15 0700 AM 02/15 0103 AM 02/15 0700 AM 02/15	29.82N/97.07W 28.89N/99.34W 28.97N/99.23W 28.66N/99.17W 30.27N/98.94W 29.31N/97.41W 29.51N/97.45W 29.63N/97.79W 29.50N/98.03W 29.61N/98.25W 29.61N/98.25W 29.50N/98.04W 29.67N/98.11W 29.55N/97.96W 29.70N/98.03W 30.09N/98.05W 30.06N/98.17W 29.91N/98.02W 29.97N/98.16W
Muldoon Frio County 9 S Frio Town 6 ESE Frio Town Dilley Gillespie County 4 W Fredericksburg Gonzales County 2 N Cheapside Gonzales Guadalupe County 3 SE Kingsbury 5 NW Geronimo 3 NNW Cibolo 4 NE New Berlin 2 SSE New Braunfels 1 SSW Seguin 1 NNE Geronimo 4 WNW Geronimo Hays County 2 SSW Driftwood 4 WNW Woodcreek 5 WNW San Marcos 4 WSW Wimberley 4 SSE Buda	<pre>3.5 in 4.5 in 2.0 in 1.0 in 2.5 in 3.5 in 3.0 in 6.0 in 5.0 in 5.0 in 4.5 in 4.0 in 3.0 in 3.0 in 2.5 in 7.5 in 7.1 in 7.0 in 6.0 in 6.0 in 6.0 in</pre>	1042 AM 02/15 1158 AM 02/15 1000 AM 02/15 0630 AM 02/15 0124 AM 02/15 0124 AM 02/15 110 AM 02/15 1134 AM 02/15 135 AM 02/15 131 AM 02/15 1056 AM 02/15 1056 AM 02/15 0700 AM 02/15 0700 AM 02/15 0103 AM 02/15 0103 AM 02/15 1156 AM 02/15 1156 AM 02/15 1156 AM 02/15 1149 AM 02/15	29.82N/97.07W 28.89N/99.34W 28.97N/99.23W 28.66N/99.17W 30.27N/98.94W 29.31N/97.41W 29.51N/97.45W 29.63N/97.79W 29.70N/98.03W 29.61N/98.25W 29.50N/98.04W 29.55N/97.97W 29.68N/97.96W 29.70N/98.03W 30.09N/98.05W 30.06N/98.17W 29.91N/98.02W 29.97N/98.16W 30.04N/97.81W
Muldoon Frio County 9 S Frio Town 6 ESE Frio Town Dilley Gillespie County 4 W Fredericksburg Gonzales County 2 N Cheapside Gonzales Guadalupe County 3 SE Kingsbury 5 NW Geronimo 3 NNW Cibolo 4 NE New Berlin 2 SSE New Braunfels 1 SSW Seguin 1 NNE Geronimo 4 WNW Geronimo Hays County 2 SSW Driftwood 4 WNW Woodcreek 5 WNW San Marcos 4 WSW Wimberley 4 SSE Buda Dripping Springs	<pre>3.5 in 4.5 in 2.0 in 1.0 in 2.5 in 3.5 in 3.0 in 6.0 in 5.0 in 5.0 in 4.5 in 4.0 in 3.0 in 3.0 in 2.5 in 7.5 in 7.1 in 7.0 in 6.0 in 6.0 in 6.0 in 6.0 in </pre>	1042 AM 02/15 1158 AM 02/15 1000 AM 02/15 0630 AM 02/15 0124 AM 02/15 0124 AM 02/15 110 AM 02/15 1134 AM 02/15 1335 AM 02/15 131 AM 02/15 131 AM 02/15 1056 AM 02/15 1056 AM 02/15 0700 AM 02/15 0700 AM 02/15 0103 AM 02/15 1156 AM 02/15 1156 AM 02/15 1149 AM 02/15 1015 AM 02/15	29.82N/97.07W 28.89N/99.34W 28.97N/99.23W 28.66N/99.17W 30.27N/98.94W 29.31N/97.41W 29.51N/97.45W 29.63N/97.79W 29.70N/98.03W 29.61N/98.25W 29.50N/98.04W 29.55N/97.97W 29.68N/97.96W 29.70N/98.03W 30.09N/98.05W 30.06N/98.17W 29.91N/98.02W 29.97N/98.16W 30.04N/97.81W 30.19N/98.09W
Muldoon Frio County 9 S Frio Town 6 ESE Frio Town Dilley Gillespie County 4 W Fredericksburg Gonzales County 2 N Cheapside Gonzales Guadalupe County 3 SE Kingsbury 5 NW Geronimo 3 NNW Cibolo 4 NE New Berlin 2 SSE New Braunfels 1 SSW Seguin 1 NNE Geronimo 4 WNW Geronimo Hays County 2 SSW Driftwood 4 WNW Woodcreek 5 WNW San Marcos 4 WSW Wimberley 4 SSE Buda	<pre>3.5 in 4.5 in 2.0 in 1.0 in 2.5 in 3.5 in 3.0 in 6.0 in 5.0 in 5.0 in 4.5 in 4.0 in 3.0 in 3.0 in 2.5 in 7.5 in 7.1 in 7.0 in 6.0 in 6.0 in 6.0 in</pre>	1042 AM 02/15 1158 AM 02/15 1000 AM 02/15 0630 AM 02/15 0124 AM 02/15 0124 AM 02/15 110 AM 02/15 1134 AM 02/15 135 AM 02/15 131 AM 02/15 1056 AM 02/15 1056 AM 02/15 0700 AM 02/15 0700 AM 02/15 0103 AM 02/15 0103 AM 02/15 1156 AM 02/15 1156 AM 02/15 1156 AM 02/15 1149 AM 02/15	29.82N/97.07W 28.89N/99.34W 28.97N/99.23W 28.66N/99.17W 30.27N/98.94W 29.31N/97.41W 29.51N/97.45W 29.63N/97.79W 29.70N/98.03W 29.61N/98.25W 29.50N/98.04W 29.55N/97.97W 29.68N/97.96W 29.70N/98.03W 30.09N/98.05W 30.06N/98.17W 29.91N/98.02W 29.97N/98.16W 30.04N/97.81W



Martin Carlos and Carl						
6 ENE Dripping Springs 1 SSE Wimberley	5.0 4.0				02/15 02/15	30.22N/97.99W 29.98N/98.09W
Karnes County						
Falls City	1.5	in	1200	ΡM	02/15	28.98N/98.02W
Kendall County						
6 NW Boerne	7.0	in	0700	AM	02/15	29.86N/98.81W
1 W Boerne	6.0				02/15	29.79N/98.75W
4 NNW Spring Branch	5.5				02/15	29.93N/98.44W
1 SSE Sisterdale 4 NNE Boerne	5.2				02/15 02/15	29.95N/98.71W 29.85N/98.71W
1 ESE Boerne	4.5				02/15	29.79N/98.71W
6 NNW Bergheim	3.7				02/15	29.91N/98.60W
Comfort	2.5	in	0700	AM	02/15	29.96N/98.90W
Kerr County						
Ingram	3.4	in	0700	AM	02/15	30.07N/99.24W
1 N Ingram	3.4	in			02/15	30.09N/99.24W
2 SSW Kerrville-Schreiner Pa	3.2	in			02/15	29.98N/99.14W
1 NNE Hunt	2.5	in	0815	AM	02/15	30.09N/99.33W
Kinney County						
Brackettville	4.5	in	1000	AM	02/15	29.31N/100.42W
Lavaca County					/	
8 N Hallettsville	1.2				02/15	29.56N/96.94W
2 NNW Hallettsville	1.0	ın	0700	AM	02/15	29.47N/96.95W
Lee County						
Dime Box	6.0	in	0700	AM	02/15	30.36N/96.82W
6 SSW Giddings	5.5				02/15	30.10N/96.97W
5 ENE Paige	4.0	in	1230	ΡM	02/15	30.23N/97.03W
Llano County						
9 SSE Llano	5.0	in	0123	РM	02/15	30.62N/98.65W
1 W Inks Lake State Park	4.0	in			02/15	30.74N/98.39W
Llano	3.3	in	0730	AM	02/15	30.75N/98.67W
3 N Kingsland	3.0	in	0600	AM	02/15	30.70N/98.44W
Maverick County						
3 NNW Elm Creek	5.0	in	1141	AM	02/15	28.81N/100.50W
Eagle Pass		in			02/15	28.71N/100.50W
Medina County 7 W Castroville	C 0	4.00	0700	7 1 4	02/15	20 2EN /00 00M
/ w Castroville Hondo		in in			02/15	29.35N/99.00W 29.35N/99.14W
nondo	0.0	±11	1010	1111	02/10	29.0011, 99.111
Real County						
Leakey	3.0	in	0929	AM	02/15	29.72N/99.76W
Travis County						
Lakeway	7.5	in	0800	AM	02/15	30.37N/97.98W
5 NNE Austin	6.6	in	0947	AM	02/15	30.34N/97.71W
4 N Austin	6.5				02/15	30.34N/97.74W
1 S Lakeway	6.5				02/15	30.35N/97.98W
Lakeway	6.5 6.5				02/15 02/15	30.36N/97.98W 30.24N/97.86W
4 WNW Sunset Valley 1 S McKinney Falls State Par					02/15	30.16N/97.72W
6 NNE West Lake Hills	5.9				02/15	30.36N/97.76W
3 SSW Jollyville	5.8				02/15	30.41N/97.76W
2 SSE Jollyville	5.8				02/15	30.42N/97.74W
2 ESE Lakeway	5.6				02/15	30.36N/97.95W
Lago Vista 2 NNW Tanglowood Forest	5.5				02/15	30.46N/97.99W
2 NNW Tanglewood Forest 3 NNW Austin	5.3 5.1				02/15 02/15	30.21N/97.86W 30.31N/97.76W
J ININN INCOLLI	J•1		5152	1,11,1	J L / L J	55.511/J/./OW



3 SW Pflugerville 3 SSE Wells Branch 7 SW Briarcliff 4 NE Austin 3 S Jollyville Manor 1 SW Anderson Mill	5.0 in 5.0 in 5.0 in 5.0 in 4.4 in 4.0 in 4.0 in	1004 AM 02/15 1001 AM 02/15 0914 AM 02/15 0204 AM 02/15 0206 AM 02/15 1257 AM 02/15 0815 AM 02/15	30.40N/97.65W 30.41N/97.67W 30.34N/98.13W 30.32N/97.69W 30.41N/97.76W 30.35N/97.56W 30.44N/97.82W
Uvalde County Sabinal 8 S Montell	5.0 in 3.0 in	1227 AM 02/15 0900 AM 02/15	29.32N/99.47W 29.42N/100.02W
Val Verde County 1 NNW Del Rio	3.0 in	0138 PM 02/15	29.37N/100.90W
<pre>Williamson County 1 WSW Leander 1 WNW Cedar Park Cedar Park Round Rock 1 N Brushy Creek 1 NE Round Rock 2 WSW Jollyville Anderson Mill 6 ESE Coupland Georgetown 1 S Round Rock Brushy Creek 2 NNW Georgetown Dam 1 SW Round Rock</pre>	8.0 in 8.0 in 7.5 in 7.0 in 7.0 in 6.0 in 6.0 in 5.6 in 5.5 in 5.2 in 5.0 in 4.8 in 3.0 in	1107 AM 02/15 1225 PM 02/15 1144 AM 02/15 0500 AM 02/15 0134 PM 02/15 1146 AM 02/15 0850 AM 02/15 0940 AM 02/15 0600 AM 02/15 1033 AM 02/15 1007 AM 02/15 1009 AM 02/15	30.56N/97.87W 30.52N/97.85W 30.51N/97.83W 30.52N/97.67W 30.53N/97.74W 30.53N/97.66W 30.44N/97.78W 30.46N/97.80W 30.42N/97.29W 30.65N/97.69W 30.50N/97.67W 30.51N/97.73W 30.51N/97.73W
Wilson County 5 N Floresville 3 ENE Calaveras Lake 2 N Sutherland Springs 3 E La Vernia	3.5 in 3.0 in 2.8 in 2.3 in	1143 AM 02/15 0700 AM 02/15 1234 PM 02/15 0108 PM 02/15	29.21N/98.16W 29.29N/98.25W 29.30N/98.06W 29.35N/98.06W
Zavala County La Pryor Crystal City	5.5 in 4.0 in	1012 AM 02/15 0700 AM 02/15	28.94N/99.85W 28.69N/99.82W

Observations are collected from a variety of sources with varying equipment and exposures. We thank all volunteer weather observers for their dedication. Not all data listed are considered official.



Public Information Statement - Feb 19, 2021

Public Information Statement National Weather Service Austin/San Antonio TX 1027 AM CST Fri Feb 19 2021

...SNOWFALL REPORTS...

Location	Amount	Time/Date	Provider
Texas			
Bandera County 2 ESE Lake Medina Shores Pipe Creek 6 ESE Medina 5 SSE Camp Verde	4.0 in 3.0 in 2.0 in 1.3 in	0400 PM 02/18 0232 PM 02/18 1049 AM 02/18 0200 PM 02/18	Amateur Radio Public Public Emergency Mngr
<pre>Bexar County 1 N Leon Springs 3 NW Helotes 3 SE Helotes 1 W Balcones Heights 1 WSW Timberwood Park 2 WNW Castle Hills 2 SW Timberwood Park 3 E Castle Hills 7 SW China Grove 3 WSW Sea World Shavano Park Converse Hollywood Park 4 SE San Antonio</pre>	4.5 in 3.5 in 3.0 in 3.0 in 2.8 in 2.8 in 2.5 in 2.3 in 2.1 in 2.0 in 2.0 in 2.0 in 2.0 in 1.9 in	0230 PM 02/18 0117 PM 02/18 0330 PM 02/18 0606 PM 02/18 0330 PM 02/18 0530 PM 02/18 0105 PM 02/18 1220 PM 02/18 1220 PM 02/18 1119 AM 02/18 1228 PM 02/18 0135 PM 02/18 0140 PM 02/18	Public Trained Spotter Trained Spotter Broadcast Media Public Broadcast Media Public Other Federal Public Public Public Public Trained Spotter Trained Spotter
3 NNW Live Oak Boerne 5.8 SSE	1.9 in 1.5 in 1.5 in	1246 PM 02/18 0600 AM 02/19	Trained Spotter COCORAHS
Blanco County	1.9 111	0000 AM 02/19	COCONAIIS
Johnson City	0.5 in	0500 PM 02/18	Emergency Mngr
Caldwell County 5 SSW Lockhart	1.5 in	0205 PM 02/18	Trained Spotter
Comal County 3 N Canyon Lake 2 S Canyon Lake Spring Branch 2 NNE Bulverde New Braunfels 0.1 ENE 3 WNW New Braunfels 5 WNW New Braunfels 8 WSW San Marcos 7 NNE New Braunfels	5.3 in 3.5 in 2.7 in 2.6 in 2.5 in 2.4 in 2.0 in 1.5 in 1.5 in	0356 PM 02/18 0330 PM 02/18 1257 PM 02/18 1127 AM 02/18 0700 AM 02/19 0402 PM 02/18 0400 PM 02/18 1227 PM 02/18 0300 PM 02/18	Public Public Public NWS Employee COCORAHS NWS Employee NWS Employee Emergency Mngr NWS Employee
Frio County Moore Pearsall Dilley	2.5 in 2.0 in 0.1 in	0259 PM 02/18 0258 PM 02/18 0256 PM 02/18	Emergency Mngr County Official Emergency Mngr
Guadalupe County New Braunfels 3.3 S 3 NNW Cibolo Zorn 5 NW Geronimo Seguin	2.6 in 2.5 in 1.5 in 1.5 in 1.0 in	0805 AM 02/19 0418 PM 02/18 0342 PM 02/18 0413 PM 02/18 0322 PM 02/18	COCORAHS NWS Employee County Official NWS Employee Emergency Mngr



Hays County	2 0 1	0040 704 00/10	000000100
Wimberley 4.4 E San Marcos	3.0 in 2.5 in	0840 AM 02/19	COCORAHS Public
4 W San Marcos	2.5 in 2.0 in	0155 PM 02/18 0430 PM 02/18	
	2.0 IN 1.5 in		Trained Spotter
3 SSW Kyle		1257 PM 02/18	NWS Employee
Woodcreek 0.5 SSW	1.0 in	0800 AM 02/19	COCORAHS
Dripping Springs 4.7 ENE	0.7 in	0700 AM 02/19	COCORAHS
Kendall County			
Boerne	3.5 in	0227 PM 02/18	Emergency Mngr
Boerne 6.5 N	3.5 in	0700 AM 02/19	COCORAHS
Boerne 1.2 E	1.8 in	0700 AM 02/19	COCORAHS
Boerne 1.6 E	1.5 in	0608 AM 02/19	COCORAHS
Comfort 0.9 WSW	0.4 in	0700 AM 02/19	COCORAHS
Comfort 0.5 wow	0.4 11	0700 AM 02719	COCOIMID
Kinney County			
Brackettville	7.8 in	0830 PM 02/18	Emergency Mngr
Madine County			
Medina County	4 0 1	0000 314 00/10	
Devine 0.4 S	4.0 in	0800 AM 02/19	COCORAHS
3 W Rio Medina	3.9 in	0300 PM 02/18	Cocorahs
Mico 22 W	3.0 in	0855 AM 02/19	COOP
Hondo	2.5 in	1140 AM 02/18	Public
Real County			
4 NNW Leakey	4.5 in	0400 PM 02/18	Cocorahs
Leakey 1.5 ENE	2.5 in	0638 AM 02/19	COCORAHS
Travis County			
3 SSW Jollyville	0.1 in	0417 PM 02/18	CO-OP Observer
Uvalde County			
4 NNE Uvalde	5.0 in	0425 PM 02/18	Emergency Mngr
2 E Uvalde	3.5 in	0141 PM 02/18	Emergency Mngr
8 SSW Concan	3.5 in	0425 PM 02/18	Emergency Mngr
Concan	3.5 in	0630 PM 02/18	Public
Concan	3.3 III	0000 111 02,10	100110
Val Verde County			
3 SSE Lake View	11.2 in	0530 PM 02/18	CO-OP Observer
3 NW Del Rio	8.5 in	1200 PM 02/18	Trained Spotter
Wilson County			
La Vernia 3.0 E	0.8 in	0800 AM 02/19	COCORAHS
Stockdale 8.4 N	0.8 in 0.5 in	0800 AM 02/19 0800 AM 02/19	COCORAHS
6 NW Pandora	0.3 in	0300 PM 02/18	Emergency Mngr
Floresville	0.1 in	0300 PM 02/18	Emergency Mngr
Stockdale	0.1 in	0300 PM 02/18	Emergency Mngr

Observations are collected from a variety of sources with varying equipment and exposures. We thank all volunteer weather observers for their dedication. Not all data listed are considered official.



Event Photos

















