
GDOT: Ready for Winter Weather

December 10, 2013





January 2011 Winter Weather Event





Primary Winter Weather Goals

- Achieve and maintain two "passable" lanes (interstates 1st, state routes 2nd)
- Focus on assets like bridges and overpasses
- Coordinate and communicate with city, county officials, and the public
- Be mindful of the severe weather impact on commerce and the environment.



Georgia Department of Transportation Georgia Department of Transportation

- Location and how widespread
- Temperature durations at or below freezing
- Type of precipitation
- Wind velocity
- Amount of traffic expected based on day of week, time of day





Georgia Department of Transportation

- Staff assignments for a 1st and 2nd shift
- Specific State Route Priorities
 (Interstates, primary multi-lane highways, secondary multi-lane highways, two lane highways)
- Listing of priority routes to be handled by local governments.
- Contact information for coordination with all local governments in the district




- List of equipment that would be utilized from other Districts
- Stockpile locations with a current inventory (this includes joint use facilities with local governments)

(bulk salt, 89 stone, calcium chloride and liquid de-icing material)

District Dry Runs



Preparing for the Next Storm





- Level 1 Storm Minor snow fall predicted isolated icing, short duration (24 hours or less).
- Level 2 Storm Moderate Snow fall (<2 inches) and/or icy conditions with 25 48 hour duration.
- Level 3 Storm Heavy snow fall (>2 inches) and/or major icing conditions, with over 48 hour duration.



New Salt Storage Facilities



Snow and Ice Materials

- 89 Stone
- Salt
- Calcium Chloride
- Liquid De-icers





Liquid De-Icer Equipment





Liquid De-Icer: Pre-treating Roads

- It is our intention to pre-treat our bridges and interchanges prior to an event
- This will depend on the event
- Our events typically come in as "rain" which makes pre-treating ineffective



Preparing for the Next Storm

- Shifting Crews
 - Additional Plows and Spreaders from South GA
 - Crews from Middle GA
 - Utilize all State Resources
- Dry Run in all Districts
- Inviting Local Governments to participate



Preparing for the Next Storm

Agreements with several contractors

Safety focus

 Statute 32-6-5(a) – Closure or limiting access to roads

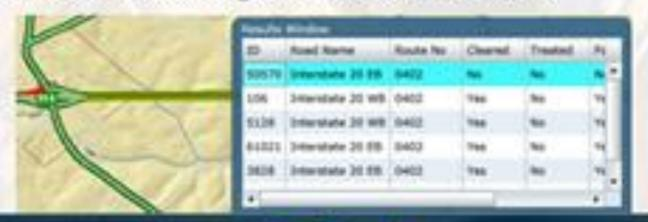


Communications

Web-Based Program - Emergency Operations Center Map:

As a result of lessons learned from the 2011 Winter Storm, we have implemented a web-based program to track our roadway conditions.

It is also available to local governments in the area.





Communications

- 24/7 communications crews
- Issue press releases every shift change
- Coordinate with GEMA & GSP

Winter Weather Web Page



- Traveling in Georgia
 - Bicycle & Pedestrian Programs

 - Hurricane Information Interstate Exit Numbers
 - ⊞ Rail
 - Ramp Meters Rest Areas

Park & Ride

- Scenic Byways
- ★ Traffic Control

Transit Services Travel Information Welcome Centers

Severe Weather

Georgia DOT is ready and equipped to manage the impact of winter winter, hurricanes. floods and other instances of severe weather on our state highway system. This site will help keep travelers informed about Georgia DOT's efforts to keep our roadways safe and operational during severe weather.



Georgia DOT is prepared and equipped to handle any winter weather conditions that impact our state highway system. Visit Georgia Navigator 511 or dial 5-1-1 for free realtime traffic and travel information during a winter weather event.

Winter Weather

Georgia DOT is ready to handle any winter weather conditions that impact our state highway system.

» Learn More

Hurricanes

GDOT provides evacuation maps and tips for travelers and residents during hurricane season.

» Learn More

Floods/Wildfires

Georgia DOT has the latest information on the impact of floods and wildfires have on our state highway system.

» Learn More

Quick Links

Active Projects Drivers License

Employment

Georgia Navigator/511 Peach Pass

Permits

Roundahouts

Tag and Title

Traffic Data

Transportation Explorer (TREX)

Work Zone Safety





Get Real-Time Travel Information

Visit Georgia Navigator 511 for the latest information on travel and road conditions. Travelers can also dial 5-1-1 to receive travel information or request assistance.

Stay Connected!

Access travel information on your terms.

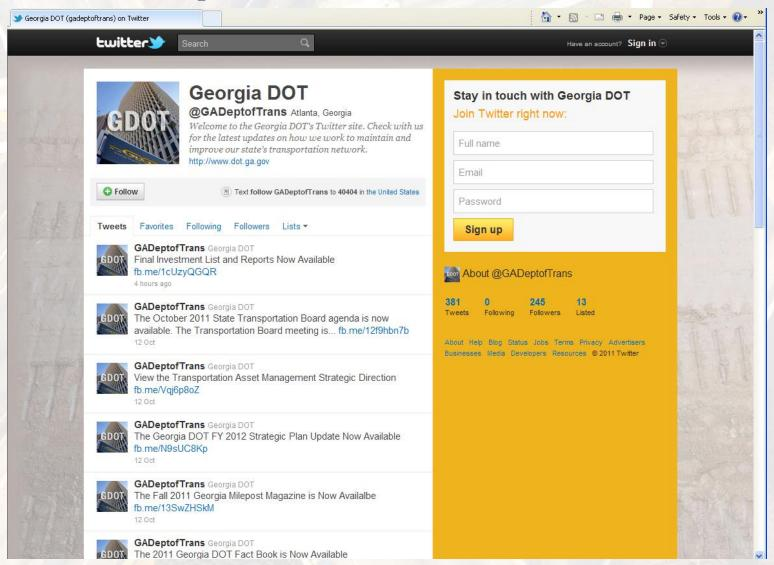




Updates on Facebook



Updates on Twitter



Communications

Variable Message Signs (VMS)



Changeable Message Signs (CMS)



We will use VMS to alert traveling public of roadway conditions.



"There's only so much man can do to control Mother Nature, and ultimately Mother Nature will always win,"

First Sgt. Dave Bursten Indiana State Police

Questions

