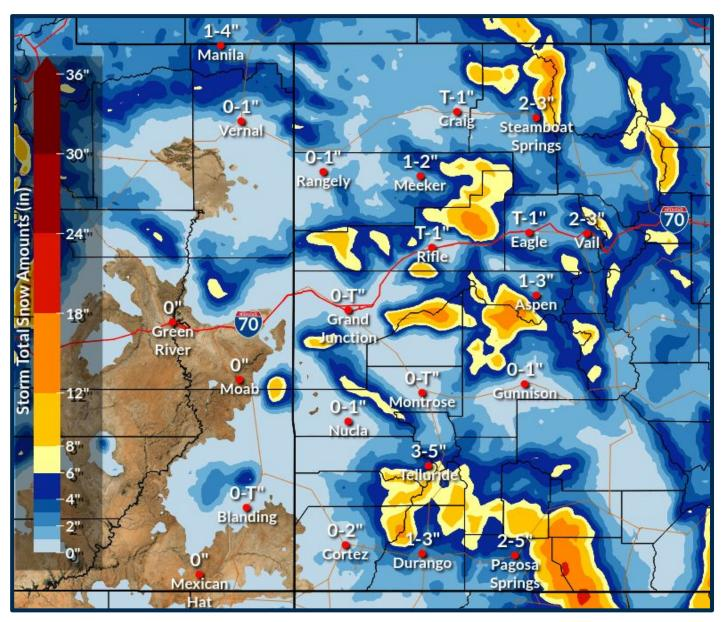


Winter Storm Continues

Scattered Snow Showers Continue Through Friday Night

Key Messages

- A winter storm will continue moving through tonight and tomorrow. Snow showers become more scattered with longer lulls in precipitation after this evening.
- Periods of hazardous travel are anticipated. Use extra caution while driving and stay alert for rapidly changing conditions.



Additional Forecast Snowfall



March 6, 2025 5:43 PM

National Weather Service Grand Junction, CO



Winter Storm Continues

Precipitation Type and Timing

		· ·											
	3/6 Thu		3/7									3/8	
			Fri								Sat		
	6pm	9pm	12am	3am	6am	9am	12pm	3pm	6pm	9pm	12am	3am	6am
Aspen	3075%	70%	865%	355%	35%	30%	845%	40%	825%	25%	10%	10%	5%
Blanding	835%	25%	15%	10%	20% C	830%	8 40%	35%	8 15%	15%	5%	5%	0%
Cortez	840%	00 _{30%}	25%	20%	20%	30%	40%	99 _{35%}	830%	30%	15%	15%	5%
Craig	8 40%	35%	8 35%	100 C	and the second se		and the second se	100 T 100	0%	0%	0%	0%	0%
Delta	845%	35%	30%	30% S	25%	3 15%	20%	15%	5%	5%	0%	0%	0%
Durango	860%	850%	8 45%	69 45%	@9 _{30%}	35%	8 45%	6 045%	8 45%	8 45%	830%	30%	15%
Eagle	60%	60%	69 50%	3 40%	25%	830%	8 45%	40%	815%	15%	0%	0%	0%
Grand Junction	45%	30%	830%	99 _{35%}	30%	30%	30%	△ 25%	5%	5%	0%	0%	0%
Gunnison	55%	45%	40%	835%	20%	15%	25%	25%	25%	25%	15%	815%	5%
Hayden	45%	35%	3 40%	3 50%	65%	65%	6 55%	35%	5%	5%	0%	0%	0%
Meeker	3 50%	00 _{35%}	35%	40%	50%	850%	45%	30%	5%	5%	0%	0%	0%
Moab	۵ 35%		20% C						10%	10%	0%	0%	0%
Montrose	△ 50%	2 40%	35%	30%	20%	815%	20%	15%	10%	10%	5%	5%	0%
Pagosa Springs	60%	860%	55%	55%	35%	30%	* 40%	55%	8 55%	\$ 55%	45%	8 45%	8 15%
Rangely	and the second se	30% C		30%	45%	60 _{45%}	35%	00 _{25%}	5%	5%	0%	0%	0%
Rifle	355%	3 50%					30%		5%	5%	0%	0%	0%
Steamboat Springs	00 <mark>50%</mark>	50%					65%		10%	10%	0%	0%	0%
Telluride	75%	** 70%	60%	50%	30%	35%	60%	55%	40%	8 40%	20%	20% (Constant)	10%
Vernal	860%	40%	30%	69 _{30%}	35%	835%	^{30%}	25% C	5%	5%	0%	0%	0%
Created: 5 pm MST Thu 3/6/20	25. Shows	most impac	ctful weathe	er for the pe	eriod begini	ning at the	time shown	. Weather s	symbols dis	splay where	Probability	of Precipit	ation \geq 0%.

- Rain +

- Wintry Mix + - Snow +

National Oceanic and Atmospheric Administration

March 6, 2025 5:43 PM

National Weather Service Grand Junction, CO

Issued: 5:39 PM | March 6, 2025

NIE

UT | CO

EAST

Green River

INTERSTATE

WEST

iver U T U T Grand Junction

NWS Grand Junction

1 to **3**"

Glenwood Springs-

Rifle

0 to 1"

WEATHER.GOV/GJT



Eagle-

T to 1"

2 to 5" Vail Pass ---2 to 3" Vail ----

L WEATHER SERVICE ATMOSPHERIC ADMINISTRATION

Issued: 5:39 PM | March 6, 2025





NWS Grand Junction

WEATHER.GOV/GJT



5 to 7" Rabbit Ears Pass

Issued: 5:39 PM | March 6, 2025

1 ₀ 2″ Cerro Summit Crested Butte

U to T" --- Gunnison

Montrose

WEST

50

EAST

NWS Grand Junction

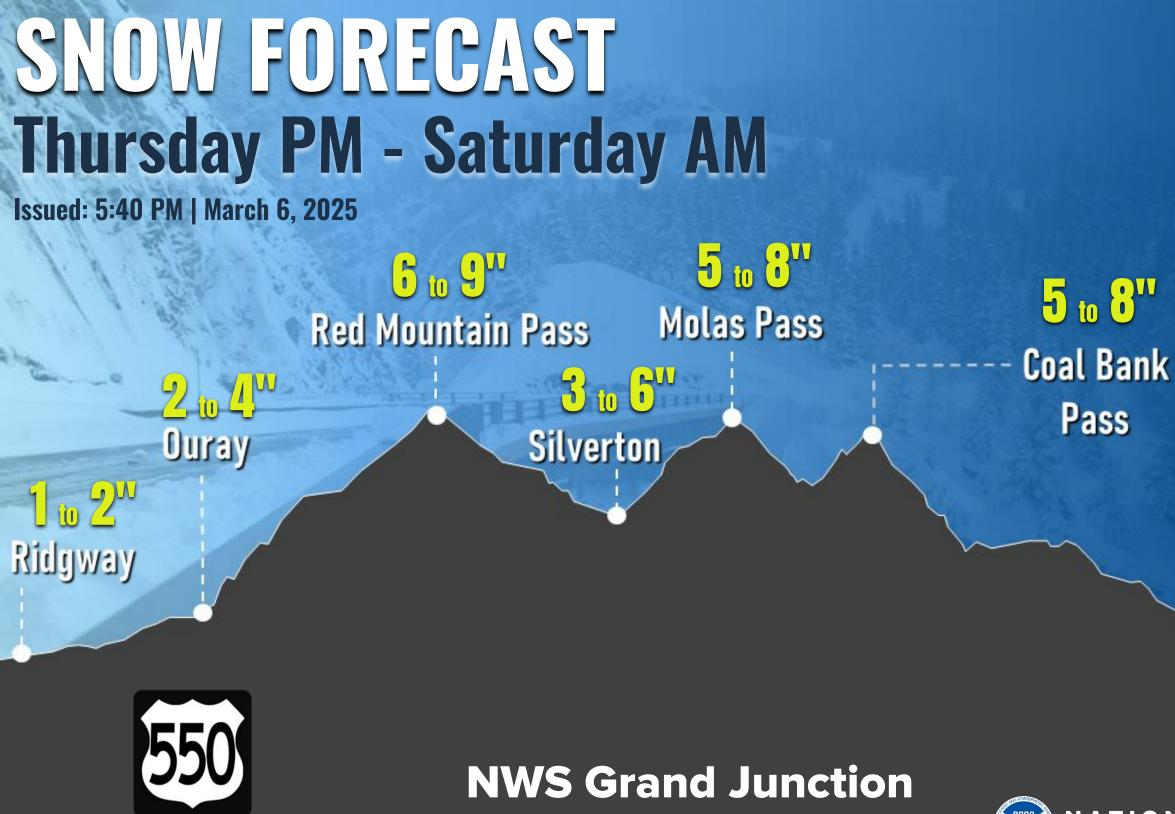
T to 1"

Blue Mesa

WEATHER.GOV/GJT



3 to 6" Monarch Pass



NORTH

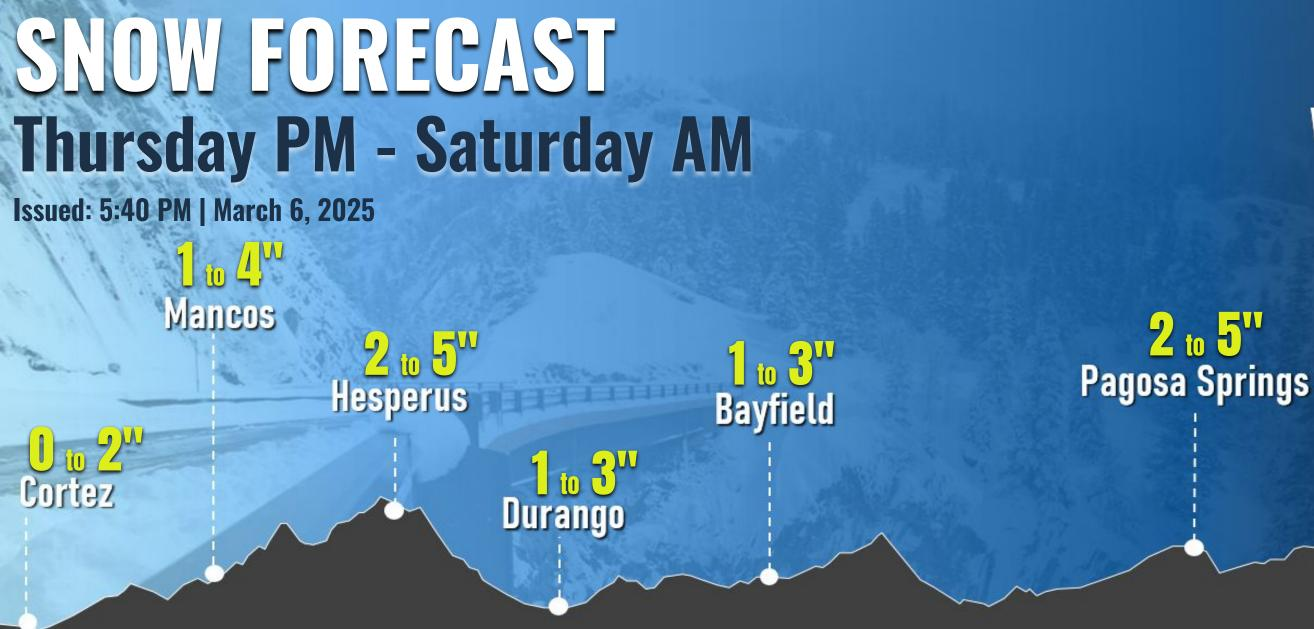
SOUTH

WEATHER.GOV/GJT



2 to 4" Hermosa 1 to 3" Durango

TIONAL WEATHER SERVICE





NWS Grand Junction

WEATHER.GOV/GJT



9 to 14" Wolf Creek Pass



Issued: 5:40 PM | March 6, 2025

65

7 to 13" County Line

U w 1^W I w 2^W Orchard Cedaredge City

U w T^w Delta

SOUTH

NWS Grand Junction

WEATHER.GOV/GJT





T to 3" Collbran

T w 2"

Paonia

Issued: 5:40 PM | March 6, 2025

5 to 7" McClure Pass





Hotchkiss

NWS Grand Junction

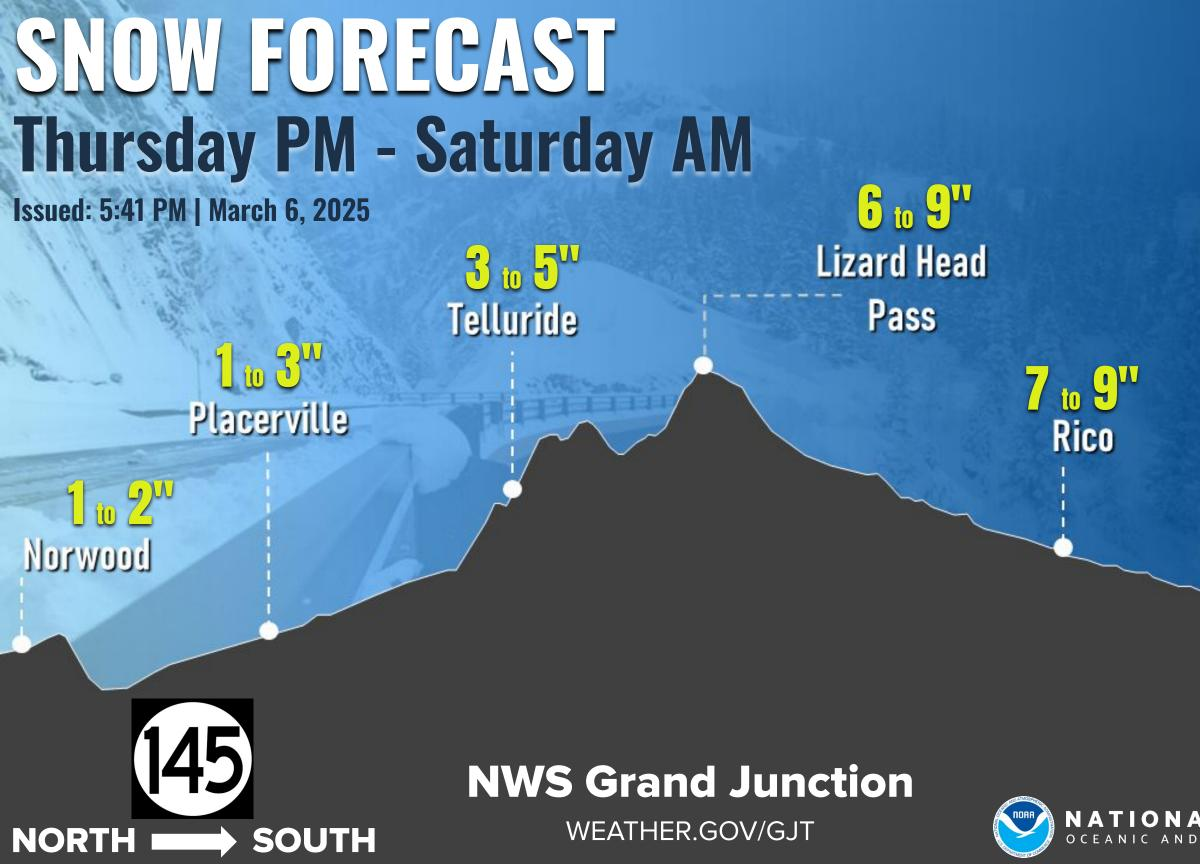
WEATHER.GOV/GJT



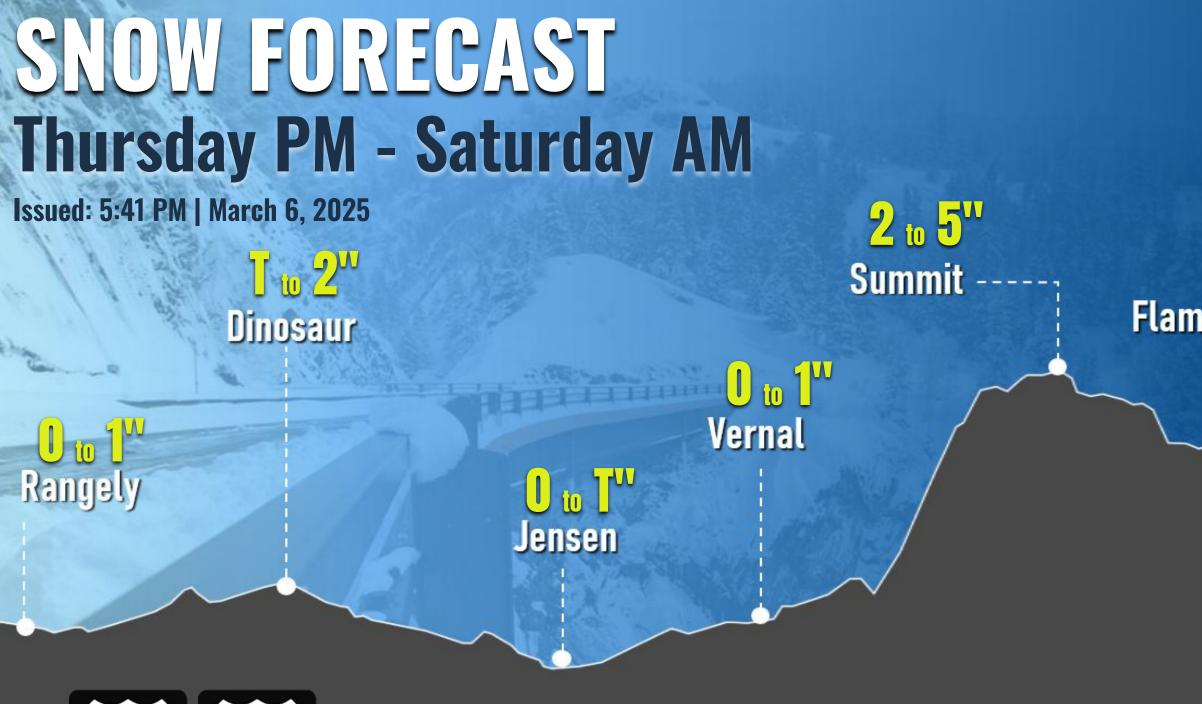
3 to **4**" Redstone

T to 2" Carbondale

NATIONAL WEATHER SERVICE OCEANIC AND ATMOSPHERIC ADMINISTRATION



1 to 3" Dolores





NWS Grand Junction

WEATHER.GOV/GJT



1 to 4" Flaming Gorge

1 to 4" Manila



Winter Weather Essentials

Click Any of These Helpful Winter Weather Resources (*Denotes Not Maintained by NWS)



Atmospheric Administration U.S. Department of Commerce

March 6, 2025 5:43 PM

National Weather Service Grand Junction, CO