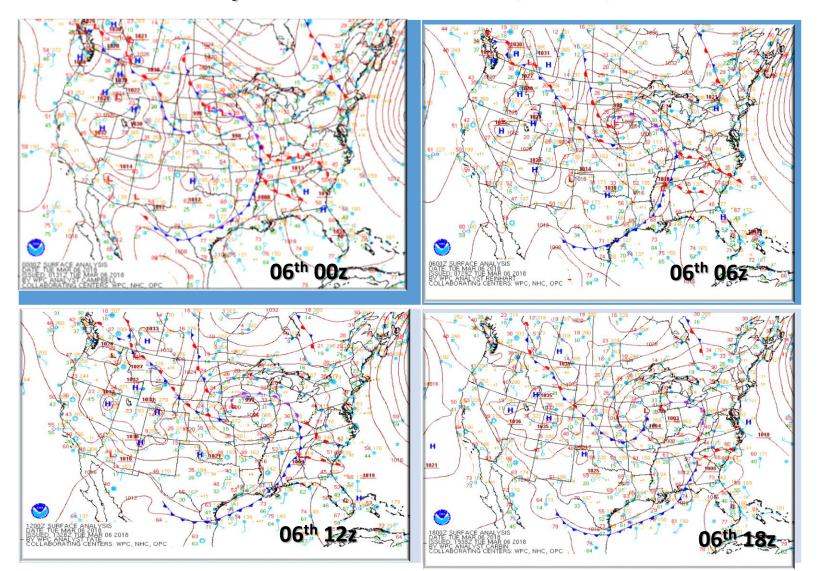
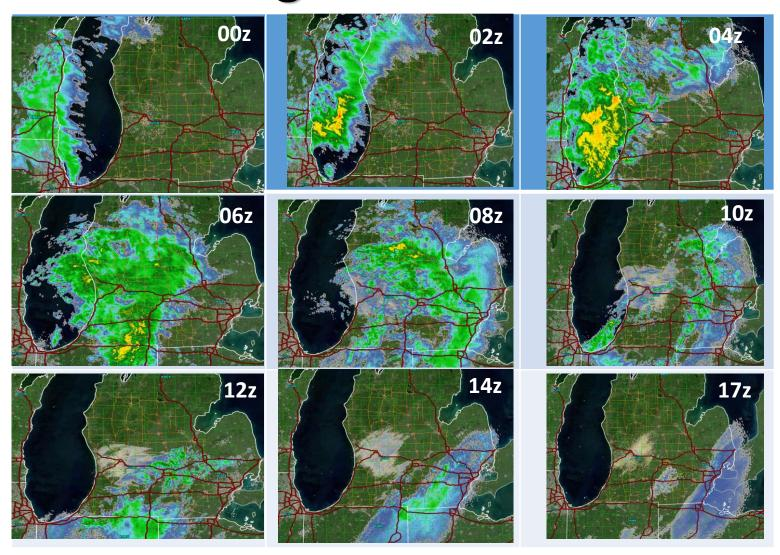
#### Two Event Ice Storm #1 -Tue Feb. 5<sup>th</sup> 2019, 8 pm to Wed 6th 1 pm #2 Wed Feb. 7<sup>th</sup> 2019, 7 am to 1 pm



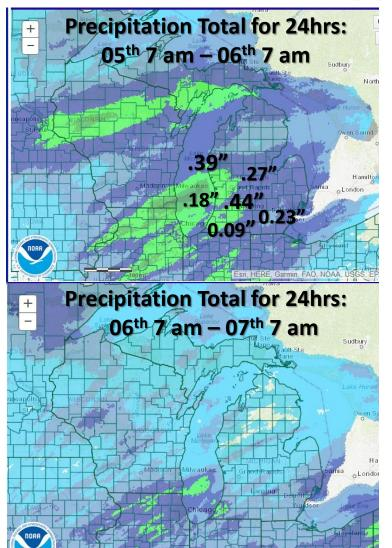
# Surface Weather Maps for 1<sup>st</sup> Event February 06<sup>th</sup> 2019 00z, 06z, 12z & 18z

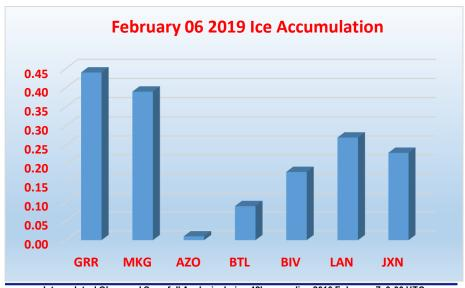


### Radar Images Feb 06th 2019



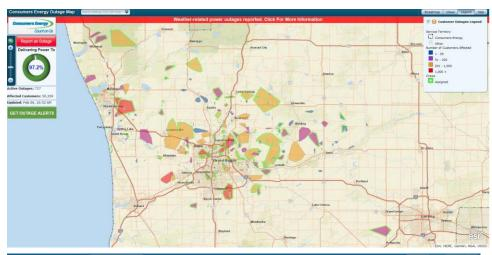
# 24 hours Rainfall and Snowfall 7AM to 7AM 5<sup>th</sup> >07<sup>th</sup>



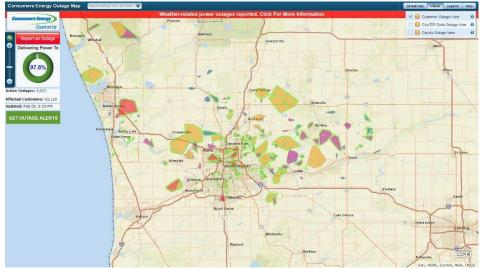




### Power Outages During the Ice Storm on Feb 6<sup>th</sup> 2019

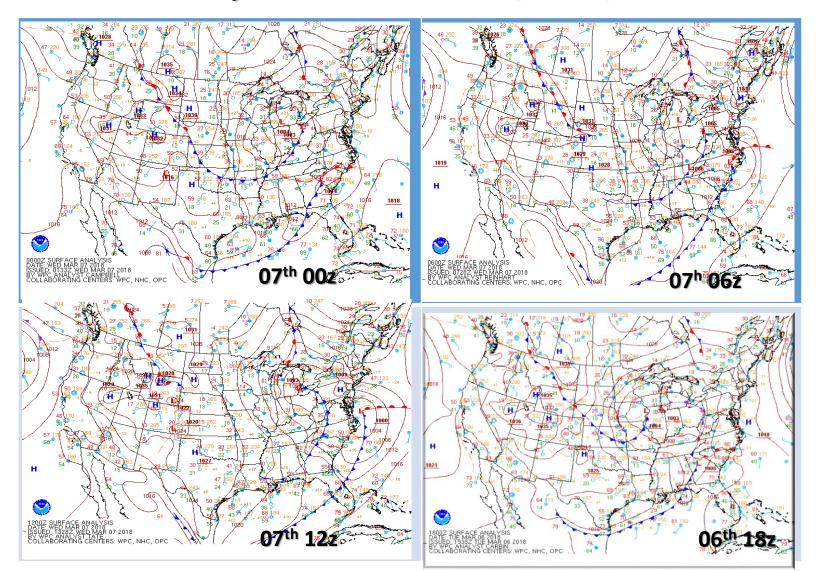


10:32 am 2/6/19

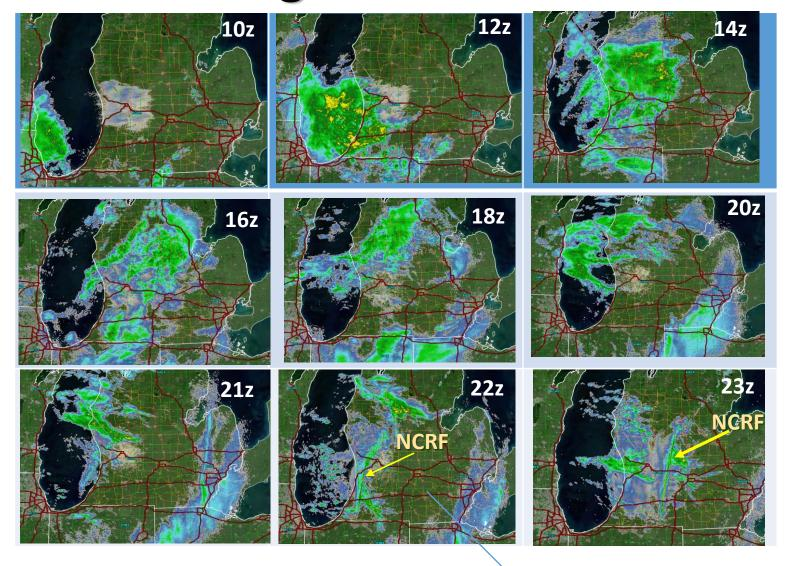


3:33 PM 2/6/19

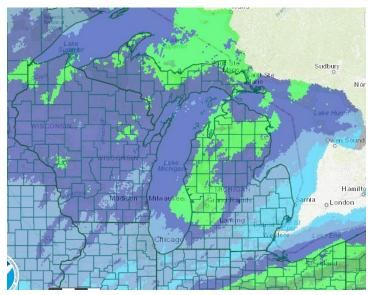
# Surface Weather Maps for 2<sup>nd</sup> Event February 07<sup>th</sup> 2019 00z, 06z, 12z & 18z



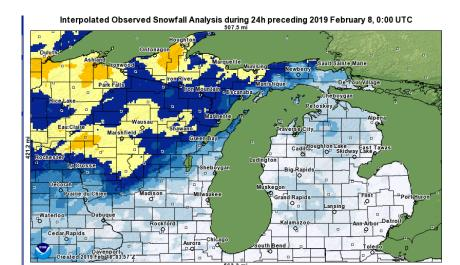
## Radar Images Feb 07th 2019



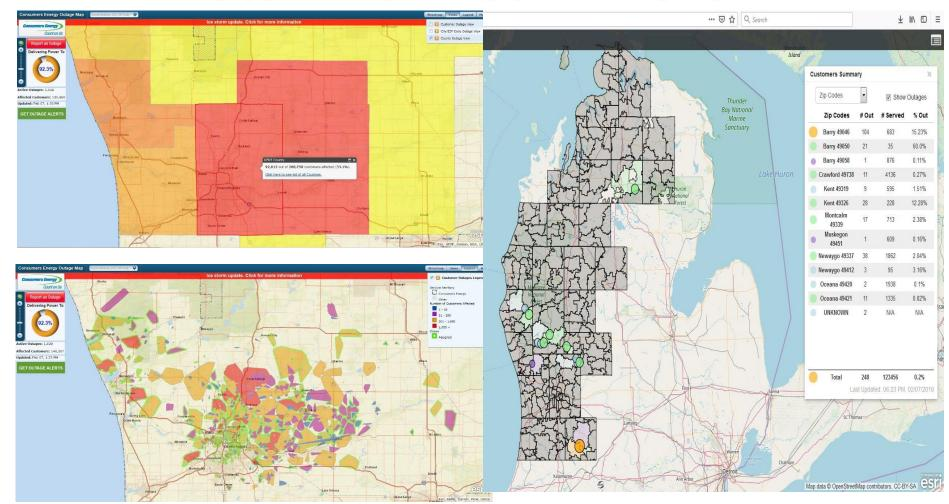
# 24 hours Rainfall and Snowfall 7AM to 7AM 7<sup>th</sup> >08<sup>th</sup>







### Power Outages During the Ice Storm on Feb 7<sup>th</sup> 2019



#### Schools Closed

#### Closings & Delays



Updated Feb 6, 5:29 AM

ALLEGAN (1)

BARRY (1)

BRANCH (1)

CALHOUN (1)

EATON (5)

GRATIOT (1)

IONIA (10)

**KENT (19)** 

MECOSTA (1)

MONTCALM (14)

MUSKEGON (16)

# NWS GRR Office Ice Accumulation

Images








NWS GRR Office Ice Accumulation Images







#### Other Pictures of the Ice Storm



