



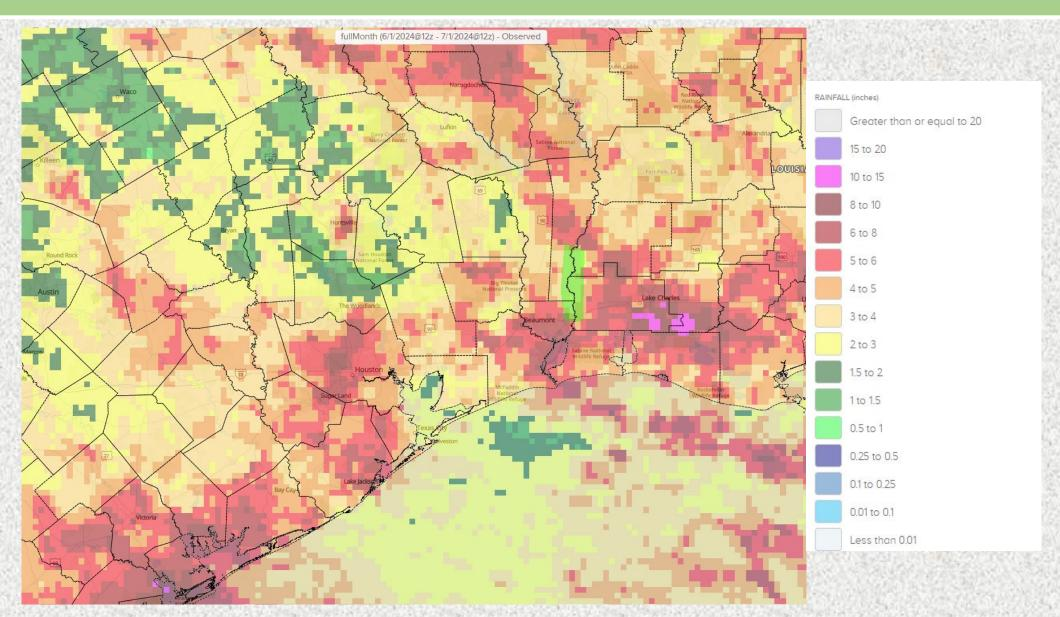
NWS Houston/Galveston Monthly Hydrologic Report June 2024

Produced by: Cameron Batiste

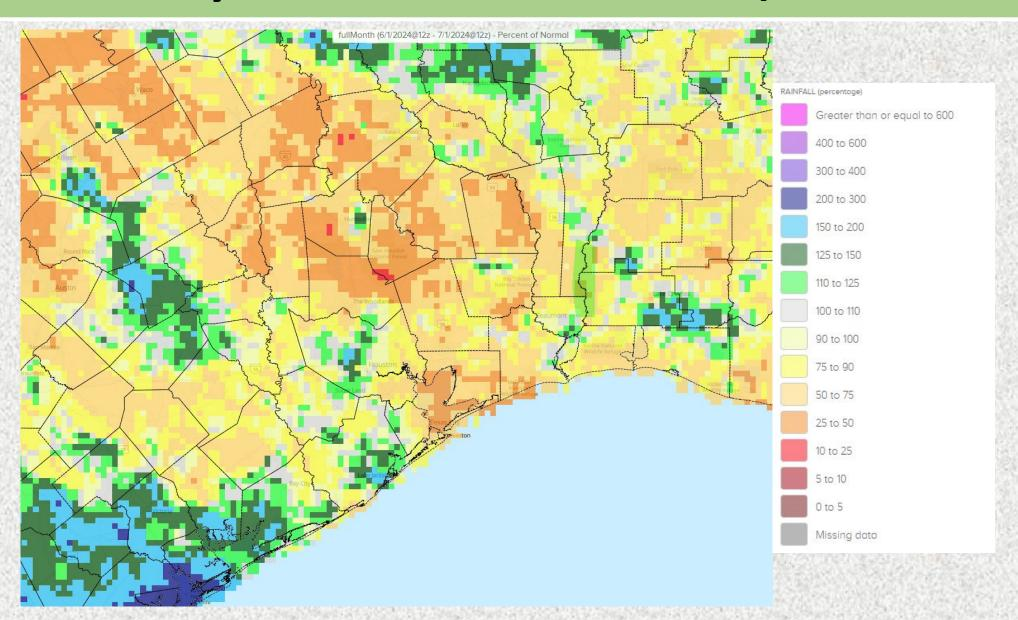
Date: 07/05/2024

Additional rounds of rainfall throughout the month contributed to the continuing river flooding mainly along the Trinity River throughout the month of June. There are currently no areas of drought within Southeast Texas.

Monthly Precipitation

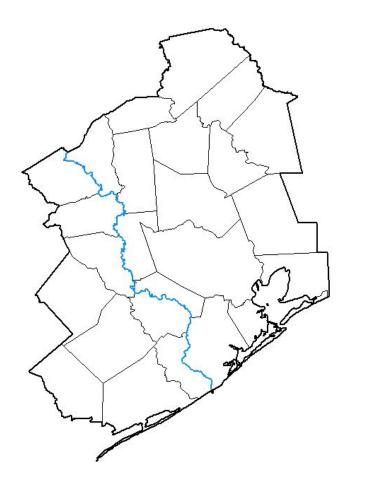


Monthly Percent of Normal Precipitation



U.S. Drought Monitor

U.S. Drought Monitor Houston/Galveston, TX WFO



June 25, 2024

(Released Thursday, Jun. 27, 2024) Valid 8 a.m. EDT

Drought Conditions (Percent Area)

	None	D0-D4	D1-D4	D2-D4	D3-D4	D4
Current	100.00	0.00	0.00	0.00	0.00	0.00
Last Week 06-18-2024	98.77	1.23	0.00	0.00	0.00	0.00
3 Month's Ago 03-26-2024	100.00	0.00	0.00	0.00	0.00	0.00
Start of Calendar Year 01-02-2024	26.21	73.79	57.44	11.02	0.00	0.00
Start of Water Year 09-26-2023	0.00	100.00	100.00	100.00	99.98	55.82
One Year Ago 06-27-2023	54.29	45.71	0.00	0.00	0.00	0.00

- 17	ni	1	n	C	m	L

None D2 Severe Drought
D0 Abnormally Dry D3 Extreme Drought
D1 Moderate Drought D4 Exceptional Droug

The Drought Monitor focuses on broad-scale conditions.

Local conditions may vary. For more information on the

Drought Monitor, go to https://droughtmonitor.unl.edu/About.aspx

Author:

Adam Hartman NOAA/NWS/NCEP/CPC







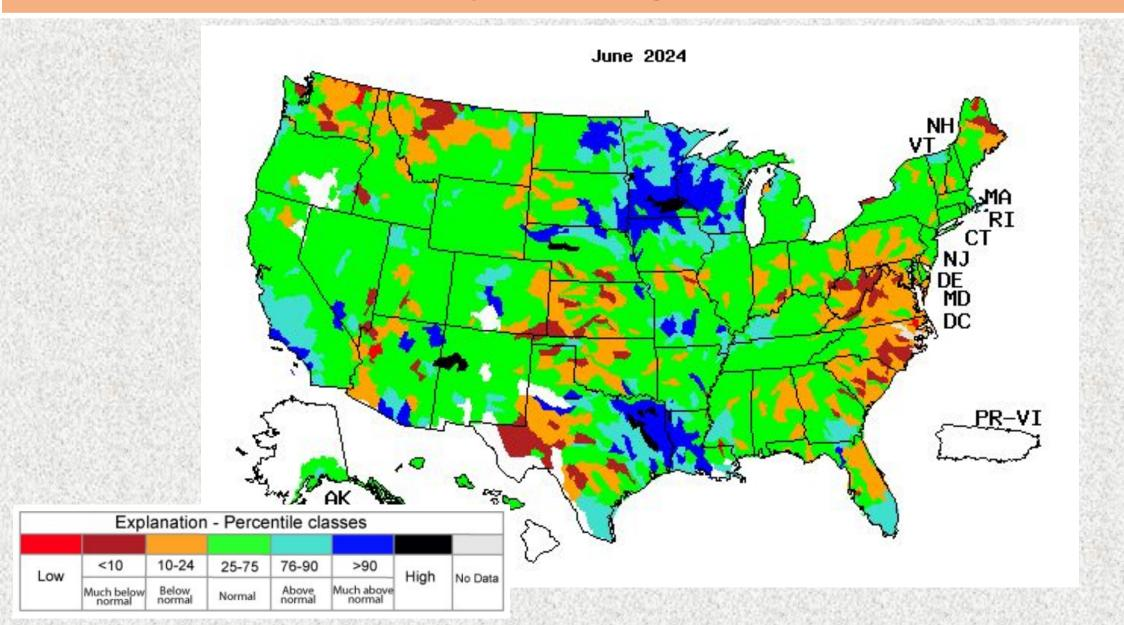


droughtmonitor.unl.edu

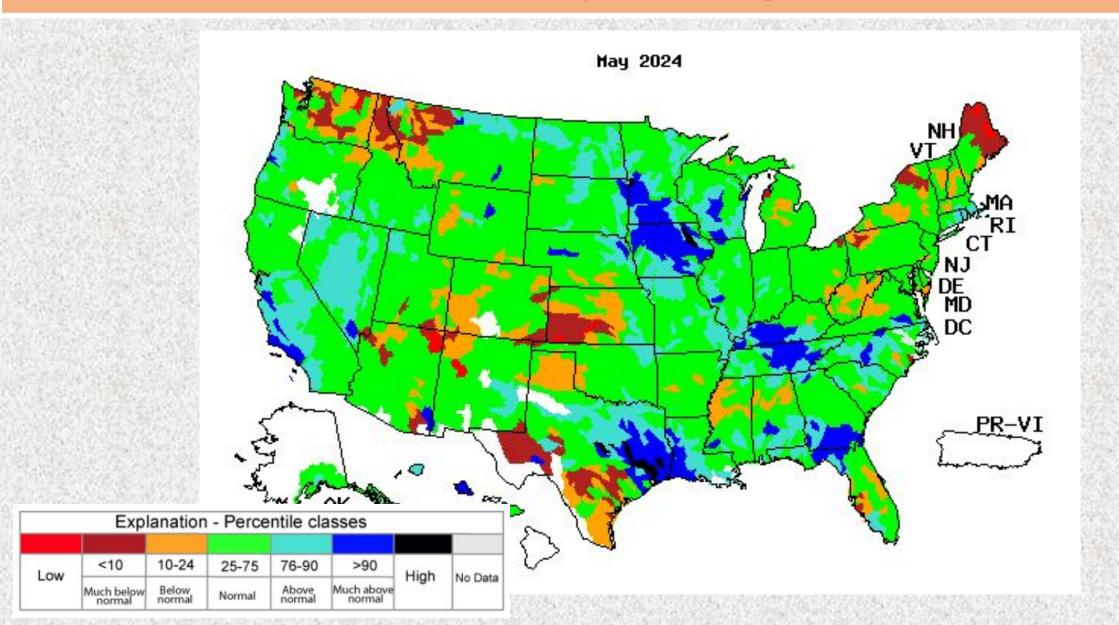
River Flooding

River and Station	Flood Stage (feet)	Crest Stage (feet)	Crest Date
Navasota River at Normangee (NGET2)	15.0	19.52	06/02 20:45Z
Trinity River at Crockett (CRKT2)	41.0	45.80	06/11 08:15Z
Trinity River at Liberty (LBYT2)	26.0	28.88	06/21 14:45Z
Trinity River at Moss Bluff (MBFT2)	12.2	18.36	05/07 14:45Z
Trinity River at Riverside (RVRT2)	133.5	137.67	06/15 17:15Z

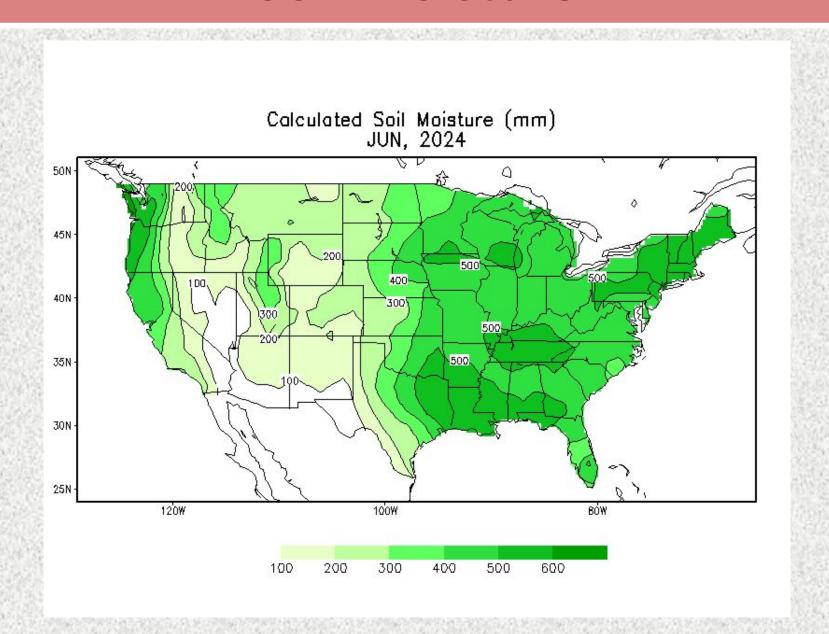
Monthly Average Streamflow



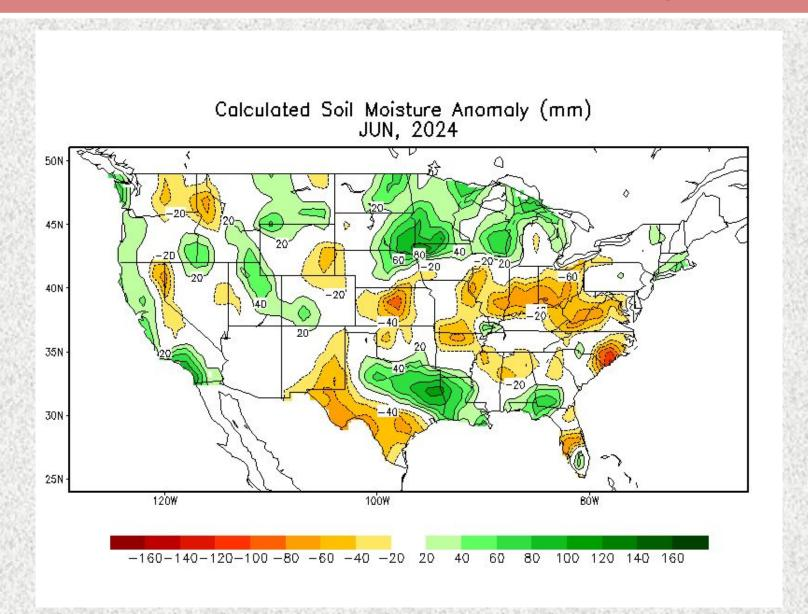
Previous Monthly Average Streamflow



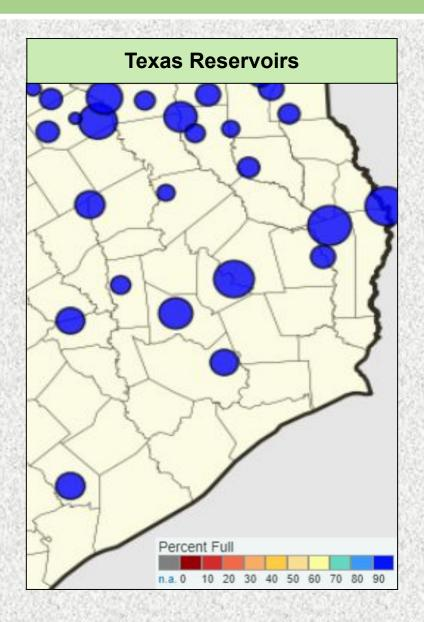
Soil Moisture



Soil Moisture Anomaly



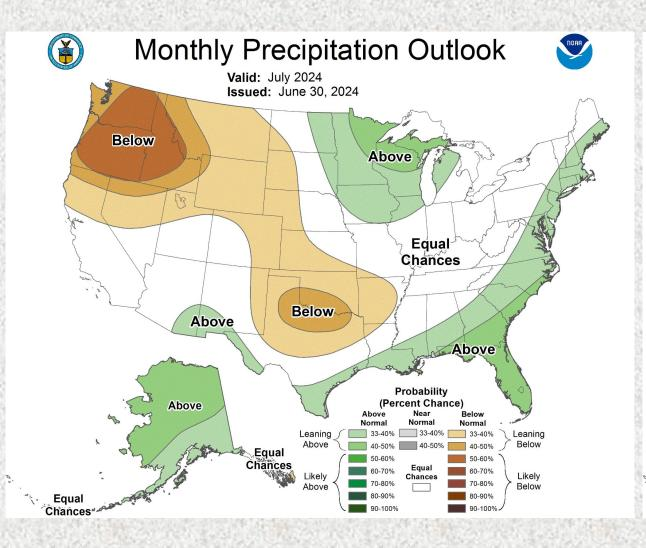
Reservoir Status

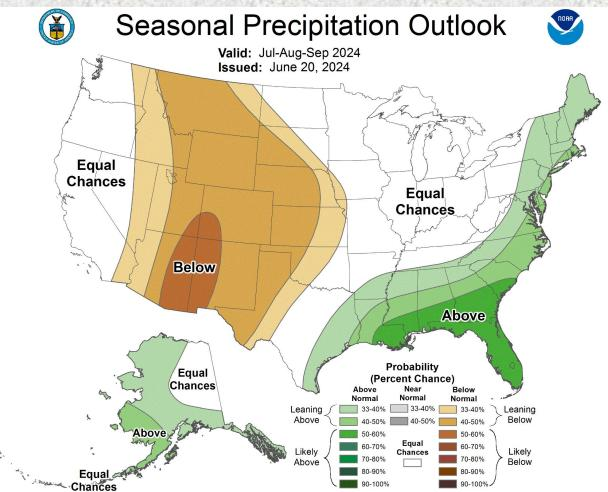


Reservoir	Percent Full Conservation Storage	
Houston County Lake	100.0%	
Lake Livingston	100.0%	
Lake Conroe	96.6%	
Lake Houston	100.0%	
Gibbons Creek Reservoir	94.4%	
Lake Somerville	100.0%	
Lake Texana	94.3%	

Data added on: July 5, 2024 at 4:00 am CDT

Precipitation Outlooks





Flood Products Issued

Product	Number Issued
Flash Flood Watch (FFA)	1 (ETN: 007)
Flash Flood Warning (FFW)	2 (ETN: 048-049)
Flash Flood Statement (FFS)	1
Areal Flood Warning	0
River Flood Warnings (FLW)	2 (ETN: 108-109)
River Flood Statements	91
Flood Advisories (FLS)	12 (ETN: 075-086)
Probabilistic Hydrologic Outlook (ESF)	6