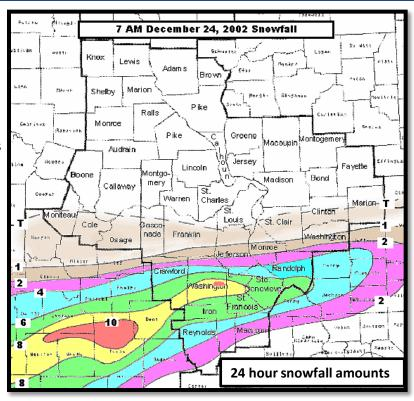


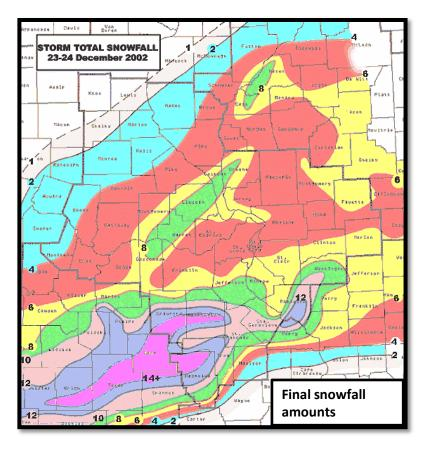
White Christmas December 23rd-24th, 2002

Overview

An upper-level trough of low pressure ejected out of the southwestern United States on December 23rd and lifted northeastward through the mid-Mississippi Valley by Christmas Day, 2002. As a result, an area of surface low pressure developed on the evening of the 22nd and moved across the southern Rockies, deepened over southern Texas through the Gulf Coast by the evening of the 23rd, and lifted northeastward into the eastern Ohio on the 24th.

The combination of the storm moving through the southern United States and into Ohio Valley, along with cold air plunging southward out of Northern Plains, resulted in a swath of snow from southeast Colorado and the north Texas Panhandle, across southern Kansas, northern Oklahoma, northwest Arkansas, southern and eastern Missouri, central and southern Illinois through portions of Indiana, Ohio and southern Lower Michigan. Hardest hit were portions of northeast Oklahoma, northwest Arkansas and southeastern Missouri where up to 12 to 16 inches of snow was observed.



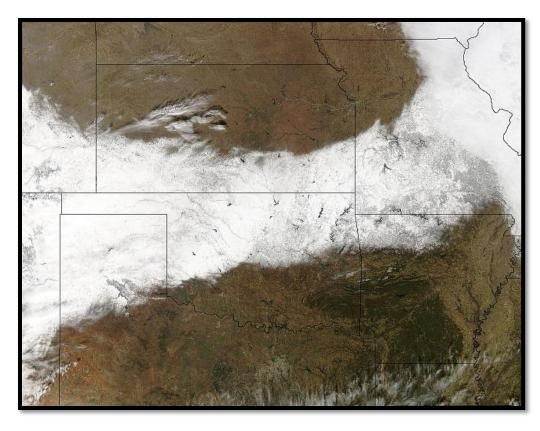


Snowfall Reports Ending Dec. 24th (evening):

Location:	County:	Snowfall Total:
Missouri		
FESTUS FARMINGTON HERMANN DESOTO	WASHINGTON JEFFERSON ST. FRANCOIS GASCONADE JEFFERSON LINCOLN	12.0 9.0 9.0 8.0 8.0 7.0
HOUSE SPRINGS LINN RICHWOODS COLUMBIA	JEFFERSON OSAGE WASHINGTON BOONE FRANLIN	6.0 6.0 5.5 5.0
MONTGOMERY CITY WARRENTON FULTON ST. PETERS PACIFIC	MONTGOMERY WARREN CALLAWAY ST. CHARLES FRANKLIN	5.0 5.0 4.4 4.3 4.0
OWENSVILLE CHESTERFIELD MIDDLETOWN WELDON SPRING LAMBERT FIELD JEFFERSON CITY LOUISANA CLARKSVILLE MEXICO	ST. LOUIS MONTGOMERY ST. CHARLES	4.0 4.0 3.6 3.5 3.0
PALMYRA CALIFORNIA SAVERTON	PIKE PIKE AUDRAIN MARION MONITEAU RALLS KNOX SHELBY	3.0 3.0 2.0 2.0 2.0 0.5 T

Snowfall Reports Ending Dec. 24th (evening):

Location:	County:	Snowfall Total:
Illinois		
NASHVILLE SPARTA TILDEN FARMERSVILLE JERSEYVILLE GIRARD GRANITE CITY MILLSTADT BELLEVILLE NASHVILLE CARLYLE VIRDEN SALEM ALTON VANDALIA OUINCY	WASHINGTON RANDOLPH RANDOLPH MONTGOMERY JERSEY MACOUPIN MADISON ST. CLAIR ST. CLAIR WASHINGTON CLINTON MACCOUPIN MARION MARION MADISON FAYETTE	9.0 8.0 8.0 6.0 5.0 5.0 5.0 5.0 4.0 4.0 4.0 3.0 2.8 2.0
~	ADAMS	∠.∪



Satellite Image of the South-Central Plains on December 25th, 2002.

