Climate Review for the month of February 2011

Presented by: BelMel Publishing

# Summary

After having two months of cold temperatures across Eastern NC, we finally started to have milder temperatures after the second half of the month. Temperatures have reached into the 70s while some locations inland reached into the 80s. Overall, there was an average of 3 degree above normal for the month of February.

We continue to be below normal for precipitation, but not as bad as the previous month. In January, we generally ranged between 1-3 inches below normal while in February we ranged from half of inch to 1.50 inch below normal. Our inland counties continue to be under a D0 Abnormally Dry.

We did have one winter storm (Feb. 10) that brought snow across Eastern North Carolina. Heaviest snowfall accumulation were along the Hwy 264 and 64 corridor where 2 to 4 inches fell.

#### Average Temperatures within our CWA

	Avg_ Max	Avg_Max Normal	Avg_ Min	Avg_Min Normal
Beaufort	57.5	na	40.2	na
Cape Hatteras	56.8	54.6	43.2	39.0
New Bern	61.8	57.4	37.3	35.5
Greenville	60.6	55.2	35.5	33.5
Kinston AG	64.4	59.9	37.7	34.5
Williamston	57.0	55.0	32.8	33.6
Plymouth	62.4	57.6	36.0	34.4
Aurora	57.8	56.8	37.2	36.3
Bayboro	59.9	58.9	37.4	35.1

Average Max Temperature (Avg. Min Temperature) were 1 to 5 degrees (1 to 4 degrees) ABOVE NORMAL. Overall, ABOVE NORMAL for the month.

### Max and Min Temperature within our CWA

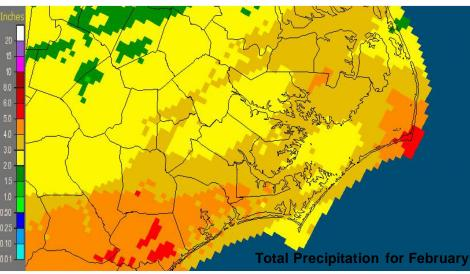
	MAX	MIN
Beaufort	71	28
Cape Hatteras	68	32
New Bern	81	21
Greenville	82	20
Kinston AG	82	23
Williamston	78	22
Plymouth	81	19
Aurora	79	29
Bayboro	78	28

Finally, we broke into the 70s & 80s as for Highs. We did have some cold nights, especially after Feb.10's snowfall event.

#### February's Rain versus Normal

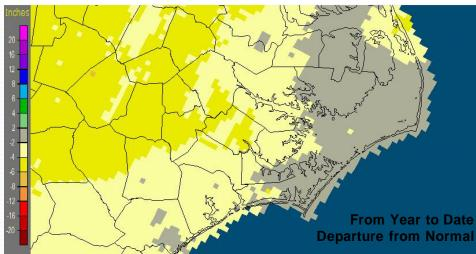
	Precipitation (inches)	Normal	Differences
Beaufort	3.37	na	na
Cape Hatteras	4.41	3.94	0.47
New Bern	3.23	3.8	-0.57
Greenville	2.9	3.45	-0.55
Kinston AG	2.17	3.53	-1.36
Williamston	2.23	3.34	-1.11
Plymouth	2.6	3.45	-0.85
Aurora	2.3	3.07	-0.77
Bayboro	3.2	3.25	-0.05

Newport/Morehead City, NC (MHX): February, 2011 Monthly Observed Precipitation Valid at 3/1/2011 1200 UTC- Created 3/3/11 21:39 UTC



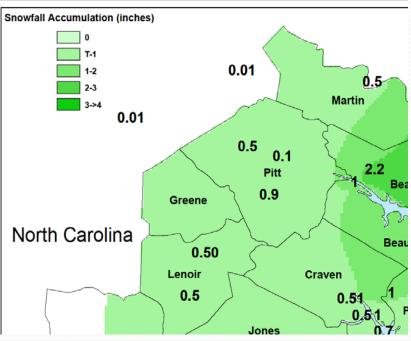
Newport/Morehead City, NC (MHX): Current Year to Date Departure from Normal Precipitation Valid at 3/13/2011 1200 UTC- Created 3/13/11 23:52 UTC

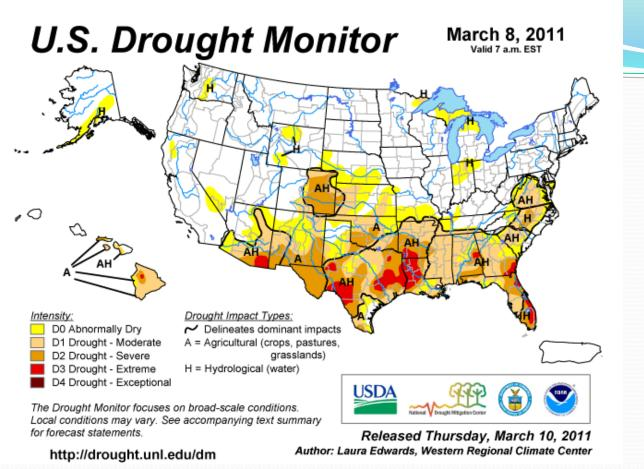
We continue to be BELOW NORMAL for precipitation across over our CWA. Precipitation totals generally ranged from 2 to 4 inches over the area with the higher precipitation totals nearest to the coast. Cape Hatteras was the only station to be ABOVE NORMAL.



## February 10th Snowfall Accumulation







Before
Now

February 1, 2011

Valid 8 a.m. EDT

Valid 8 a.m. EDT

