Climate Review for the month of January 2011

Presented by: BelMel Publishing

Summary

January 2011 was not as extreme as last month, but continue to have snow events. Overall, temperatures were 3 to 5 degrees below normal for the month. Even though we had two snow storms within our CWA, precipitation values are still below average for the month.

Average Temperatures within our CWA

	Avg_ Max	Avg_Max Normal	Avg_ Min	Avg_Min Normal
Beaufort	49.2	na	32.2	na
Cape Hatteras	49.3	53.6	34.7	38.6
New Bern	49.3	54.4	29.0	33.9
Greenville	47.9	51.6	28.1	31.3
Kinston AG	51.1	55.9	30.3	33.2
Williamston	46.8	52.0	27.3	31.9
Plymouth	47.8	54.0	29.3	33.1
Aurora	47.5	53.2	31.0	31.4
Bayboro	51.6	55.6	31.9	33.8

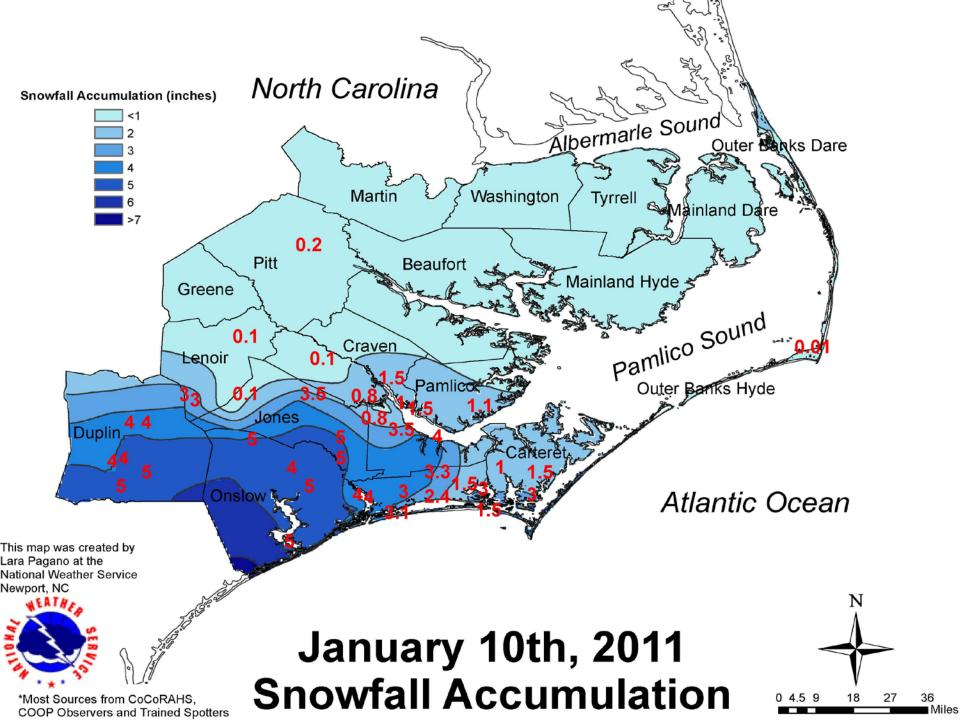
Average Max Temperature was 4 to 6 degrees BELOW NORMAL, while average Min Temperature was 1 to 5 BELWO NORMAL.

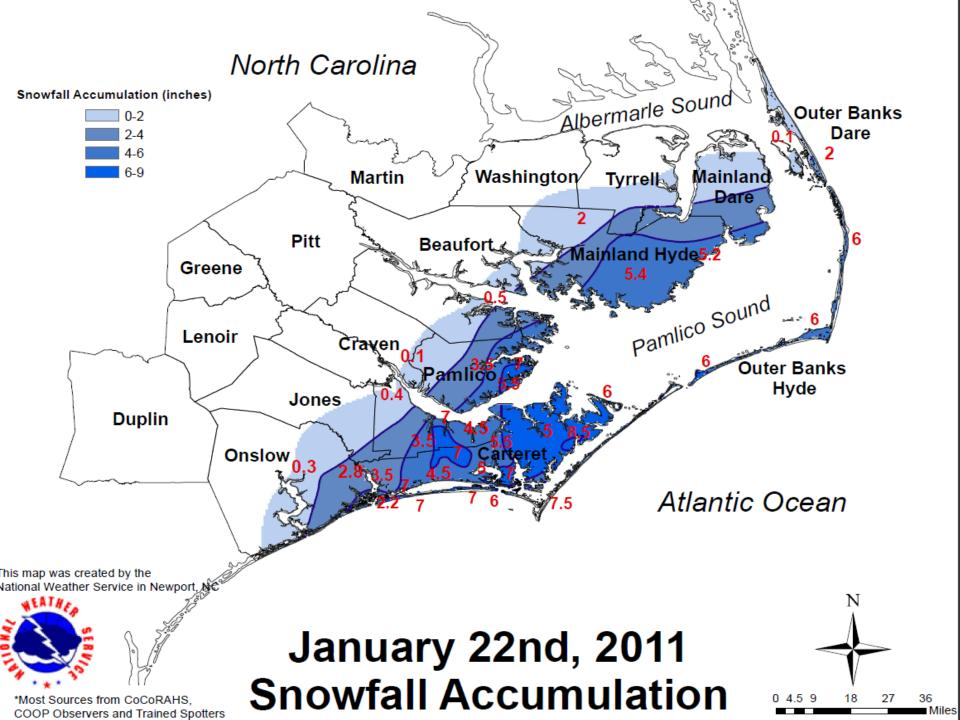
Max and Min Temperature within our CWA

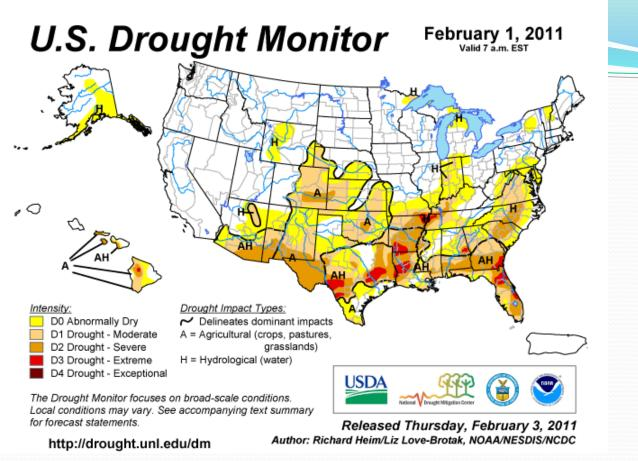
	MAX	MIN
Beaufort	65	16
Cape Hatteras	61	23
New Bern	69	17
Greenville		
	69	13
Kinston AG	68	14
Williamston	67	16
Plymouth	67	16
Aurora	70	20
Bayboro	69	18

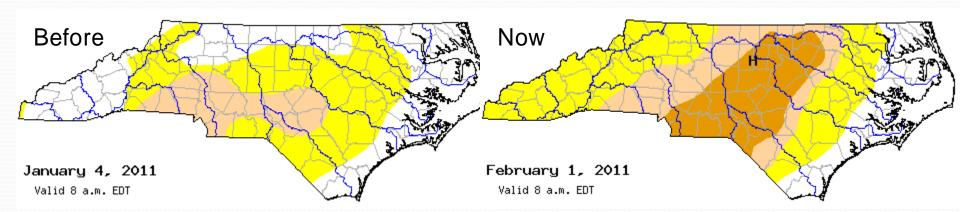
January's Rain versus Normal

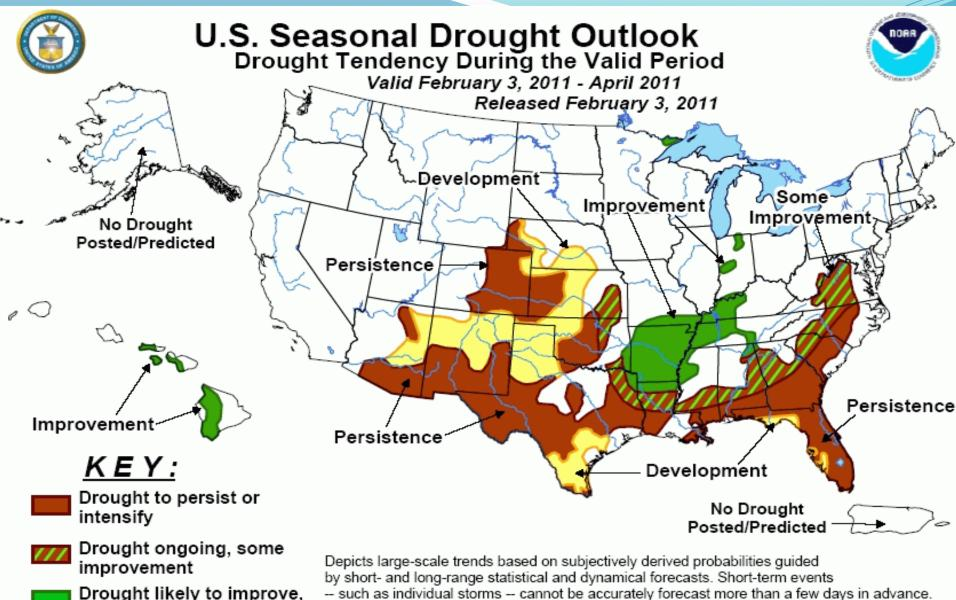
	Precipitation (inches)	Normal	Differences
Beaufort	4.86	na	na
Cape Hatteras	4.71	5.84	-1.13
New Bern	2.85	4.77	-1.92
Greenville	2.39	4.43	-2.04
Kinston AG	1.49	4.3	-2.81
Williamston	2.34	4.36	-2.02
Plymouth	3.43	4.54	-1.11
Aurora	3.23	4.26	-1.03
Bayboro	4.38	4.52	-0.14











impacts ease

likely

Drought development

Depicts large-scale trends based on subjectively derived probabilities guided by short- and long-range statistical and dynamical forecasts. Short-term events -- such as individual storms -- cannot be accurately forecast more than a few days in advance. Use caution for applications -- such as crops -- that can be affected by such events. "Ongoing" drought areas are approximated from the Drought Monitor (D1 to D4 intensity). For weekly drought updates, see the latest U.S. Drought Monitor. NOTE: the green improvement areas imply at least a 1-category improvement in the Drought Monitor intensity levels, but do not necessarily imply drought elimination.