

Drought Information Statement for Central and Southern Minnesota and Western Wisconsin **Valid April 17, 2025**

Issued By: NWS Twin Cities / Chanhassen, MN **Contact Information:**

- This product will be updated May 15, 2025 or sooner if drought conditions change significantly.
- Please see all currently available products at https://drought.gov/drought-information-statements.
- Please visit https://www.weather.gov/MPX/DroughtInformationStatement for previous statements.
- Please visit https://www.drought.gov/drought-status-updates/ for regional drought status updates.
- Wet pattern going back through March continues to slowly chip away at drought conditions across the region



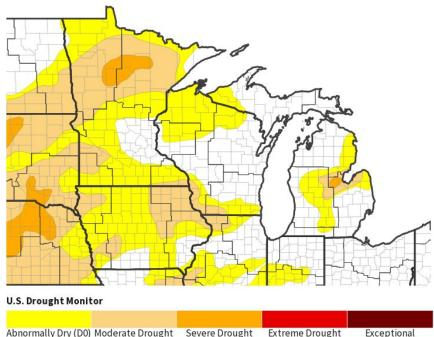




Link to the latest U.S. Drought Monitor

- Drought intensity and Extent
 - D1 (Moderate Drought): Small portions of west central Minnesota continue to be in Moderate Drought
 - **D0** (Abnormally Dry): Central and south central Minnesota and northwest Wisconsin

U.S. Drought Monitor







(D3)

Exceptional Drought (D4)

Source(s): NDMC, NOAA, USDA; image courtesy of Drought.gov

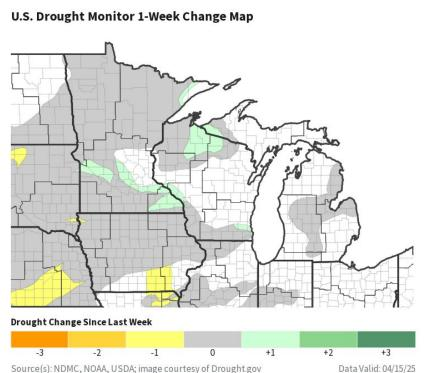
Data Valid: 04/15/25

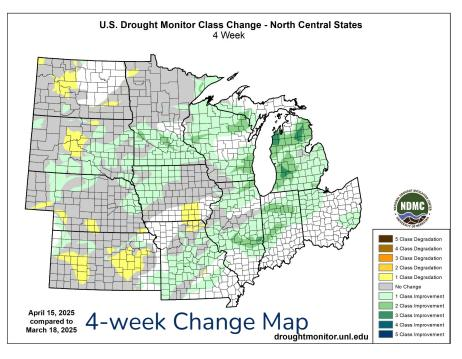


Recent Change in Drought Intensity

Link to the latest 1-week change map and 4-week change map for the NWS Twin Cities Region

 A mix of wet and continued dry conditions over the last month has a resulted in a mix of degradation and improvement across central and southern Minnesota



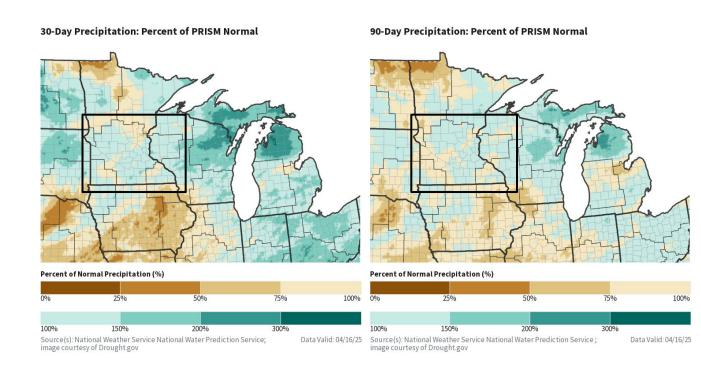




Precipitation Departures

1-month and 3-month percent of normal precipitation

 Recent wet weather from March into April has nearly removed all precipitation deficits going back the last 30 and 90 days

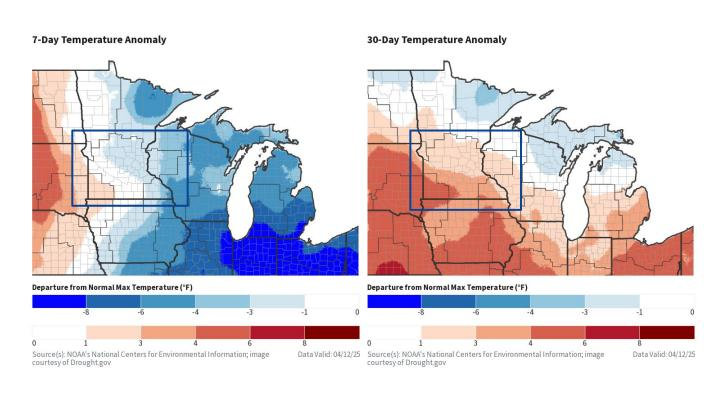




Temperature Departures

1-week and 1-month temperature departure

- Though the last week has been cooler, over the last 30 days, temperatures have run slightly above normal
- These warmer temperatures have not been warm enough though to provide water stress across the region





Links: See/submit Condition Monitoring Observer Reports (CMOR) and view the Drought Impacts Reporter

Hydrologic Impacts

• A lack of snow to melt this Spring has resulted in rivers generally running near to a little below normal for what is our typical high flow time of year (<u>USGS Streamflow</u>).

Agricultural Impacts

• We are just beginning to see field work starting for the season, so it is still too early to see agriculture impacts (State USDA Crop Reports).

Fire Hazard Impacts

- We are in heart of the Spring fire season until sufficient green-up of the grasses occur (MN Fire Danger, WI Fire Danger).
- Some portions of southern Minnesota currently have burn restrictions for all but recreational fires

Other Impacts

• No known additional impacts.

Mitigation Actions

None Currently in place.





Hydrologic Conditions and Impacts

Average streamflow for the past 7 days

- A lack of a deep snowpack to melt has resulted in no snow melt flooding this Spring
- Rivers across southern Minnesota and western Wisconsin are generally running near normal

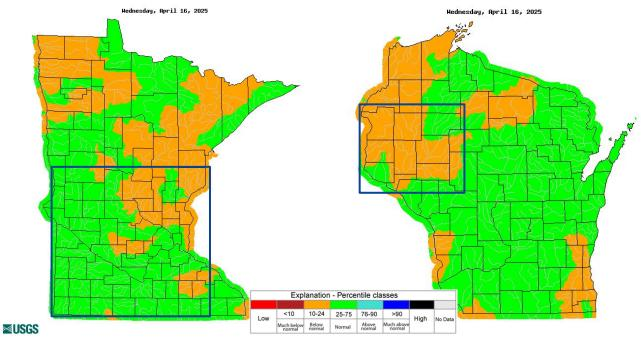


Image Caption: USGS 7-day Streamflow departure from normal for MN. Valid December April 16, 2025

Image Caption: USGS 7-day Streamflow departure from normal for WI. Valid April 16, 2025





Fire Danger ratings valid for the date listed ONLY. Wildfire Danger for MN

Wildfire Danger for WI

 With the snow gone and grasses still not green, fire danger remains high as we are in the peak of the Spring fire season

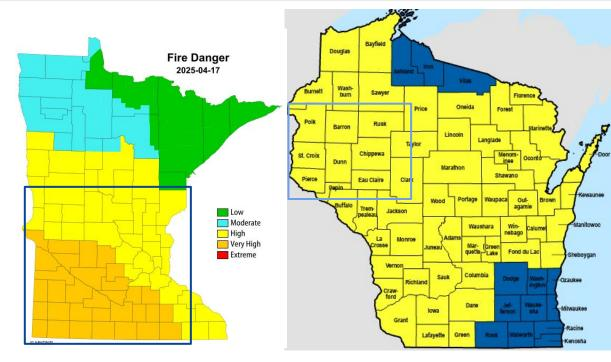


Image Caption: Wildfire Danger for MN. Valid April 17, 2025

Image Caption: Wildfire Danger for WI. Valid April 17, 2025

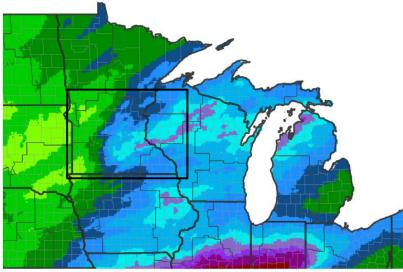


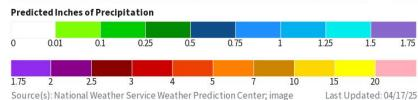


Seven Day Precipitation Forecast

- The heaviest precipitation over the next 7 days is expected across the eastern half of Minnesota and Wisconsin, where 1 to 1.5 inches of rain are possible
- Forecast amounts over the next 7 days falls to under a quarter of an inch in western Minnesota

7-Day Quantitative Precipitation Forecast for April 17, 2025-April 24, 2025





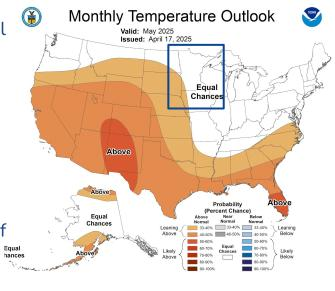
courtney of Drought gov

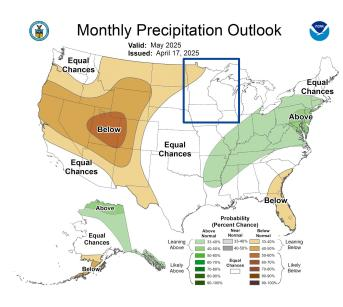


May Outlooks

The latest weekly to seasonal outlooks can be found on the CPC homepage

- The May outlook is a low confidence one.
- There is no strong signal for above or below normal temperatures for the entire month of May, with all of MN and WI with Equal Chances in the temperature outlook.
- An active storm track is expected across the Ohio River valley.
- There is Equal Chances of above or below normal precipitation across most of MN & WI in May.

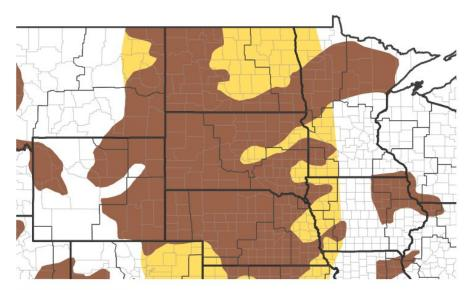




Drought Outlook

The latest monthly and seasonal outlooks can be found on the CPC homepage

 Going through the rest of Spring, some expansion in drought conditions is possible in western Minnesota where the greatest long-term precipitation linger back into the Fall of 2024 Seasonal (3-Month) Drought Outlook for April 17, 2025–July 31, 2025



Links to the latest:

Climate Prediction Center Monthly Drought Outlook Climate Prediction Center Seasonal Drought Outlook



Drought Is Predicted To...



Source(s): Climate Prediction Center; image courtesy of Drought.gov

ght.gov Last Updated: 04/17/25 National Weather Service

Twin Cities / Chanhassen



Drought Definitions and State Resources

What do those categories mean?

Drought Category Definitions:

-		
DO	Abnormally Dry	Going into drought: Short-term dryness slowing planting, growth of crops or pastures Coming out of drought: Some lingering water deficits Pastures or crops not fully recovered
D1	Moderate Drought	Some damage to crops, pastures Streams, reservoirs, or wells low, some water shortages developing or imminent Voluntary water-use restrictions requested
D2	Severe Drought	Crop or pasture losses likely Water shortages common Water restrictions imposed
D3	Extreme Drought	 Major crop/pasture losses Widespread water shortages or restrictions
D4	Exceptional Drought	 Exceptional and widespread crop/pasture losses Shortages of water in reservoirs, streams, and wells creating water emergencies

Comprehensive Drought Information for Minnesota: http://www.drought.gov/state/minnesota
Comprehensive Drought Information for Wisconsin: http://www.drought.gov/state/wisconsin

These sites contain links to resources from each state, to help you dive into drought information in more detail.

