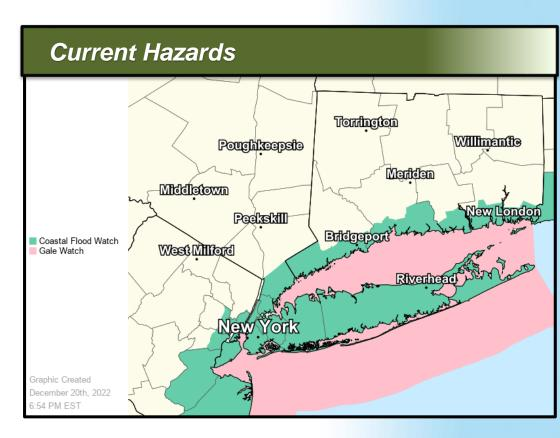




### Decision Support Briefing #2 As of: 6:00 PM Dec 20, 2022

#### What Has Changed?

- Coastal Flood Watches have been issued for the Friday Morning high tide for all coastal areas....
- Gale Watches have been issued for all waters Thursday Night through early Saturday Morning









Presentation Created 12/20/2022 7:04 PM

۲







## **Main Points**

| Hazard   | Impacts   | Location  | Timing  |
|--|---|---|---|
| Heavy Rain<br>1.5 to 2 inches,<br>locally 3 inches.                      | <ul> <li>Minor Flooding of Urban Areas,<br/>Low-lying Roads, and Small<br/>Streams and Creeks.</li> </ul>   | Entire Tri-State Region   | Thursday Evening through<br>Friday Afternoon  |
| Strong Winds<br>25 to 35 MPH with<br>gusts to 50 to 55<br>mph            | <ul> <li>Strong winds will blow down<br/>scattered tree limbs and blow<br/>around unsecured objects.</li> <li>Power outages possible.</li> </ul>                              | Coastal Areas including<br>NYC  | Late Thursday night through<br>Friday evening   |
| Coastal<br>Impacts<br>1 to 2 ft, locally<br>3 ft of flooding AGL         | <ul> <li>Widespread moderate to locally major<br/>flooding possible Fri am high tide.</li> <li>Areas of dune erosion and scattered<br/>overwashes along oceanfront</li> </ul> | Greatest threat along<br>Jamaica Bay, S and E<br>Bays of LI, coastal<br>Westchester and SW CT | Friday Am high tides  |
| Mixed<br>Precip.   | <ul> <li>Little, if any, accumulation expected.</li> </ul>  | NE NJ, NYC, Lower Hud<br>Valley and SW CT   | Briefly at onset Thursday<br>afternoon/evening (well NW<br>of city). Then with scattered<br>snow showers late Friday<br>afternoon/evening |
| Cold<br>Temperatures<br>Min windchills in<br>single digits and<br>teens. | <ul> <li>Potential for localized flash<br/>freezing of bridges and elevated<br/>surfaces with snow showers Fri<br/>Eve.</li> <li>Scattered areas of black ice</li> </ul>      | Entire Tri-State Region   | Late Friday aft into Fri Night  |
| Weather Forecast Office  |   |   | Presentation Created  |



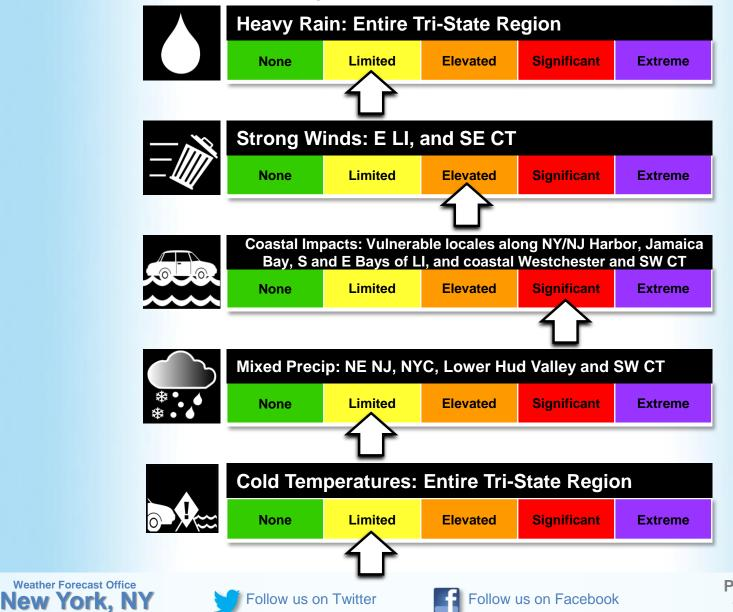








### **Summary of Greatest Impacts**



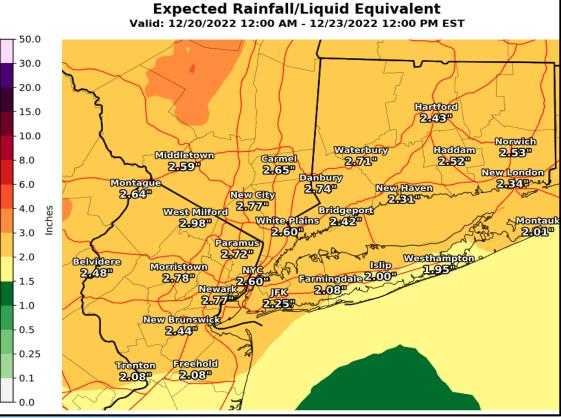




۲

### **Heavy Rain**

ONAL WEATHER SERVICE



### **Forecast Challenges:**

Confidence is increasing in forecast rainfall amounts. Flood impacts may be locally enhanced due to combo of rain and coastal flood inundation.







### Hazards:

- Rainfall of 1.5" to 2.5" with locally 3 inches
- ✓ Rainfall rates of 0.25 to 0.5"/hr

### Impacts -

- Minor urban flooding of low-lying Roads, and Small Streams and Creeks
- Minor river flooding possible on fast responding creeks/rivers

### Timing:

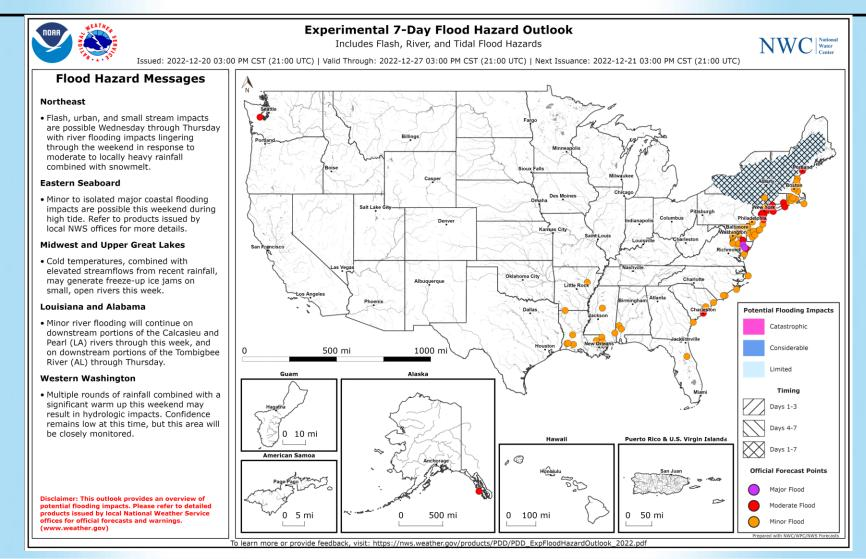
 Heaviest rain from 7pm Thursday through 7am Friday.





۲

### **Flood Hazard Outlook**











## **Strong/Damaging Winds**

NAL WEATHER SERVICE



### **Forecast Challenges:**

Confidence is increasing in the magnitude of the forecast winds, through timing of peak winds may change based on storm track and intensity.

### Hazards and Impacts:

#### Location – Eastern Long Island

- Peak Winds: SE/S winds of 25 to 35 mph with gusts 45 to 55 mph, across much of the area. Highest gusts across eastern Long Island and southeastern CT.
- Winds will shift to the SW/W Friday afternoon/evening with the same speed. Wind advisories may be needed in subsequent forecast updates.
- There is a low probability of SE/S winds of 40 mph with gusts to 60 mph, particularly across eastern Long island and southeastern CT.
- Impacts: Strong winds will blow down scattered tree limbs and blow around unsecured objects.

#### Timing:

 Strongest winds from 11pm Thursday through 5pm Friday.







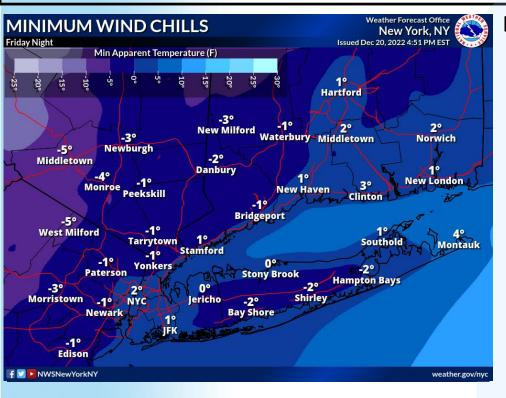






۲

### **Cold Temperatures / Flash Freeze Potential**



#### **Forecast Challenges:**

 Depending on how quickly temperatures plummet Friday evening, there is potential for a flash freeze of slushy surfaces across the Interior especially on bridges and elevated surfaces.

#### Hazards:

- Temperatures plummet to 10 to 20F, with wind chills of -5 to 5F.
  - ✓ Friday Night:
    - ✓ Low Temps: Low to mid teens interior and Mid to upper teens coast.
    - ✓ Min wind chills: -5 to 5 F
  - ✓ Saturday:
    - High Temps: Low 20s interior and Mid 20s coast.
    - ✓ Wind chills: 5 15F
  - ✓ Saturday Night:
    - Low Temps: Low teens interior, Mid to upper teens coast
    - ✓ Wind chills: -5 to 10F
  - ✓ Sunday:
    - High Temps: Mid 20s interior and Upper 20s to 30 coast.
    - ✓ Wind chills: 10 to 20F

### Impacts:

Localized Flash freeze potential across Interior, causing hazardous travel conditions especially on bridges and elevated surfaces Friday night through Saturday morning.











## **Coastal Flooding**

ATIONAL WEATHER SERVICE

### Marine / Coastal Hazards

Threat areas for locally major coastal flooding during Friday morning high tide (3 ft above ground level)



For the latest coastal flood forecasts (hydrographs and tables) and the tools to visualize the potential coastal impacts (zoomable potential inundation map, impact catalogs, climatology, etc.) in your area of concern please go to the NWS New York, NY Coastal Flooding Page

**Coastal Flood Hazards and Impacts:** 

- Widespread Moderate to Major (2 to 3 ft flooding above ground) coastal flooding potential for S Nassau, S Queens, SW Suffolk as well as Twin Forks of LI, S Westchester and coastal SW CT.
- ✓ Potential Impacts Numerous low-lying and shoreline roads will be closed in the area, with adjacent properties taking on water. Cars may be destroyed if not moved to higher ground. Some flooding into areas that normally don't experience flooding.
- Widespread moderate potential (around 2 ft above  $\checkmark$ ground) coastal flooding along NY/NJ harbor, Newark bay and tidally affected portions of Hackensack and Passaic Rivers, SE Suffolk, SE CT, and sound front communities of LI.

#### Shoreline Hazards and Impacts:

- ✓ 10-15' breaking waves along the oceanfront, resulting in widespread dune erosion and scattered overwashes.
- ✓ 3 to 5' along coastal CT and Orient Point shoreline resulting in beach erosion, localized overwashes, and possible damage to shoreline structures.

#### Timing:

Around and near the times of high tide Fri AM  $\checkmark$ 

Forecast Challenge: The extent of major coastal flooding (3 ft above ground) will depend on strong southeast winds continuing right through the time of high tide Fri AM. Low prob for minor flooding with Thu eve high tide. Potential for residual minor to moderate coastal flooding in the great South Bay with Friday Evening High Tide.

Follow us on Facebook





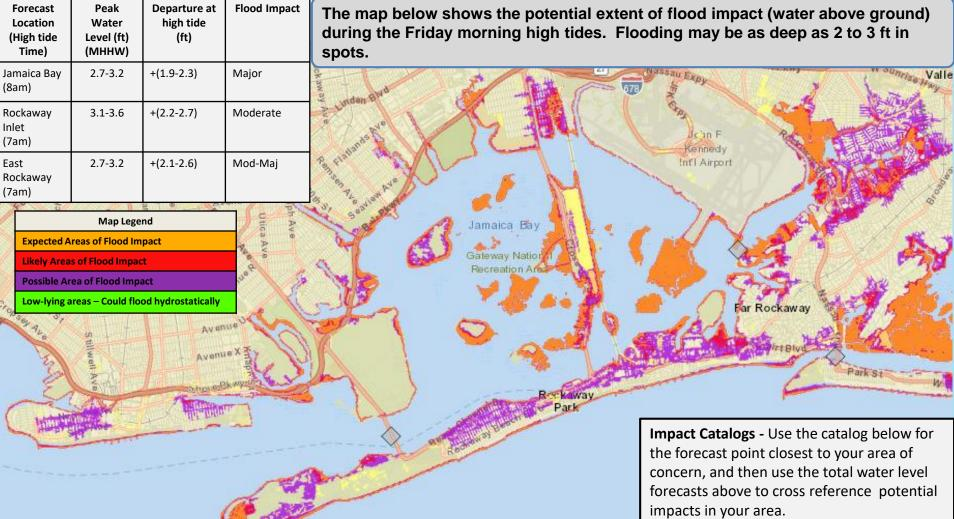








## **Coastal Flooding – Potential Flood Impact Areas**



For the latest coastal flood forecasts (hydrographs and tables) and the tools to visualize the potential coastal impacts (zoomable potential flood impact map, impact catalogs, climatology, etc.) in your area of concern please go to the NWS New York, NY Coastal Flooding Page

- Jamaica Bay at Inwood •
- East Rockaway •
- **Rockaway Inlet**

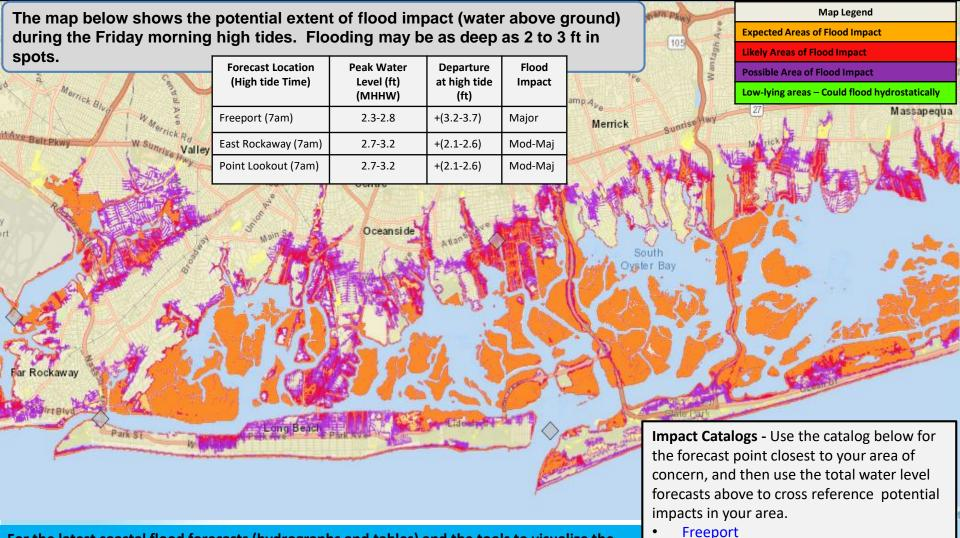




East Rockaway

**Point Lookout** 

## **Coastal Flooding – Potential Flood Impact Areas**



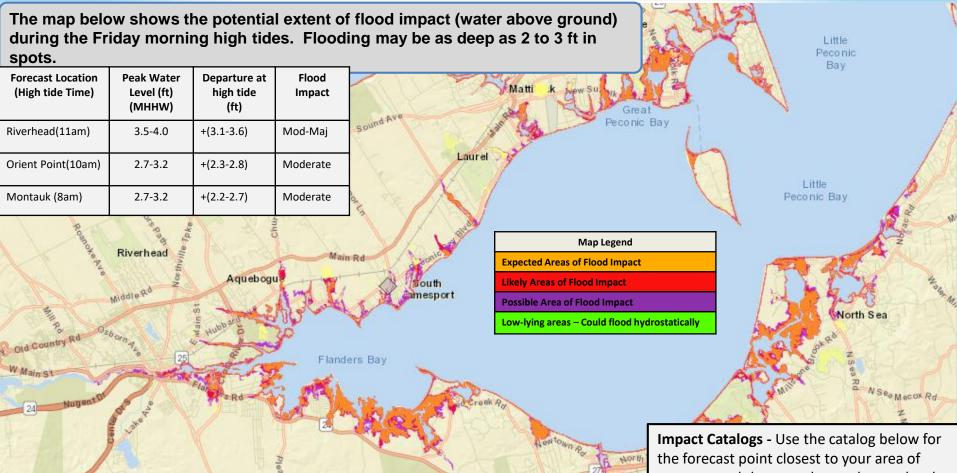
For the latest coastal flood forecasts (hydrographs and tables) and the tools to visualize the potential coastal impacts (zoomable potential flood impact map, impact catalogs, climatology, etc.) in your area of concern please go to the <u>NWS New York, NY Coastal Flooding Page</u>



NATIONAL OCEANIC AND ATMOSPHERIC ADMINISTRATION



## **Coastal Flooding – Potential Flood Impact Areas**



For the latest coastal flood forecasts (hydrographs and tables) and the tools to visualize the potential coastal impacts (zoomable potential flood impact map, impact catalogs, climatology, etc.) in your area of concern please go to the <u>NWS New York, NY Coastal Flooding Page</u>

**Impact Catalogs** - Use the catalog below for the forecast point closest to your area of concern, and then use the total water level forecasts above to cross reference potential impacts in your area.

- <u>Riverhead</u>
- Orient Point
- <u>Montauk</u>

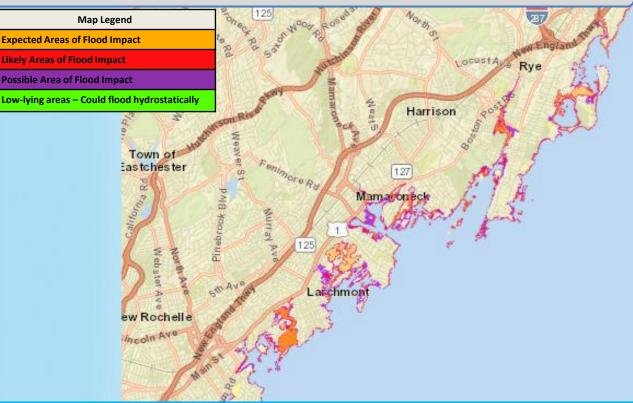


NATIONAL OCEANIC AND ATMOSPHERIC ADMINISTRATION



## **Coastal Flooding – Potential Flood Impact Areas**

The map below shows the potential extent of flood impact (water above ground) during the Friday morning high tides. Flooding may be as deep as 2 to 3 ft in spots.



For the latest coastal flood forecasts (hydrographs and tables) and the tools to visualize the potential coastal impacts (zoomable potential flood impact map, impact catalogs, climatology, etc.) in your area of concern please go to the <u>NWS New York, NY Coastal Flooding Page</u>

| Forecast<br>Location<br>(High tide<br>Time) | Peak Water<br>Level (ft)<br>(MHHW) | Departure<br>at high tide<br>(ft) | Flood<br>Impact |
|---|------------------------------------|-----------------------------------|-----------------|
| Stamford<br>(11am)                          | 3.6-4.1                            | +(2.5-3.0)                        | Mod-Maj         |
| Kings<br>Point<br>(11am)                    | 3.2-3.7                            | +(2.3-2.8)                        | Moderate        |

# Wave action of 2 to 3 ft along shoreline

**Impact Catalogs** - Use the catalog below for the forecast point closest to your area of concern, and then use the total water level forecasts above to cross reference potential impacts in your area.

- <u>Stamford</u>
- <u>King Point</u>

Weather Forecast Office New York, NY



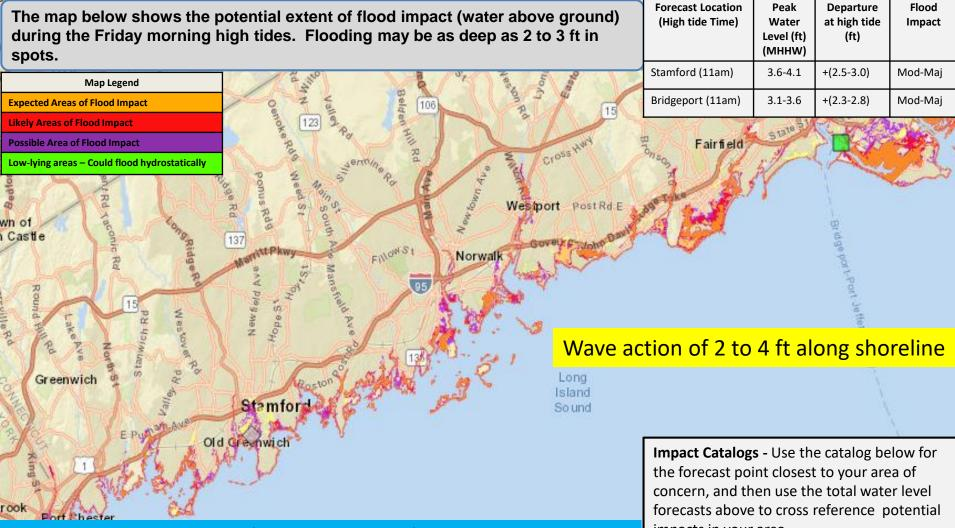


Follow us on Facebook





## **Coastal Flooding – Potential Flood Impact Areas**



For the latest coastal flood forecasts (hydrographs and tables) and the tools to visualize the potential coastal impacts (zoomable potential flood impact map, impact catalogs, climatology, etc.) in your area of concern please go to the NWS New York, NY Coastal Flooding Page

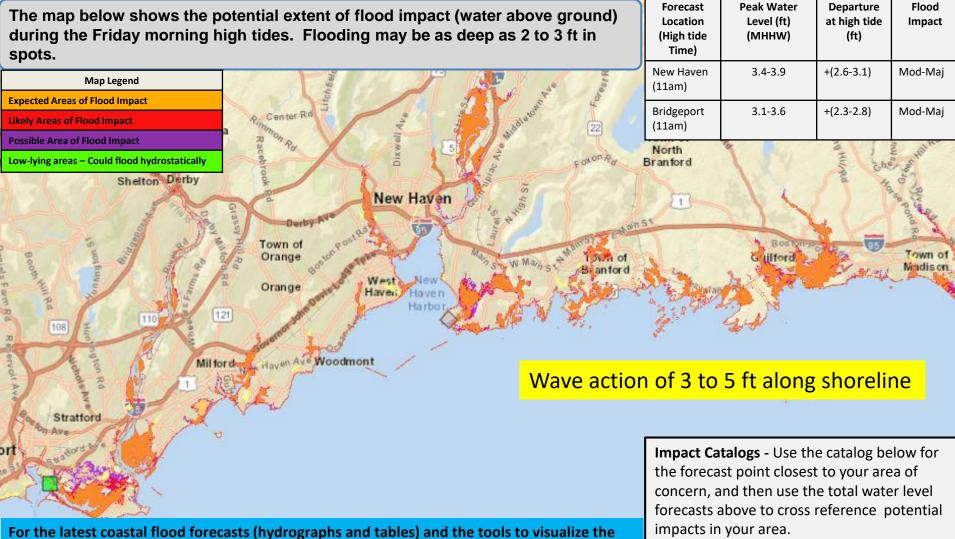
- impacts in your area.
- Stamford
- Bridgeport



NATIONAL OCEANIC AND ATMOSPHERIC ADMINISTRATION



## **Coastal Flooding – Potential Flood Impact Areas**



For the latest coastal flood forecasts (hydrographs and tables) and the tools to visualize the potential coastal impacts (zoomable potential flood impact map, impact catalogs, climatology, etc.) in your area of concern please go to the <u>NWS New York, NY Coastal Flooding Page</u>

- New Haven
- <u>Bridgeport</u>

•





## **Event Summary**

### A potent low pressure system will affect the area through Saturday morning.

 Heavy rainfall of 1.5" to 2.5", with locally 3" for the Tri State may lead to local urban and poor drainage flooding late Thursday into Friday afternoon.

ONAL WEATHER SERVICE

- Southeasterly to southerly winds 25-35 mph with gusts up to 55 mph likely over coastal areas and the waters Thursday Night into midday Friday. Winds then shift to the SW/W during the afternoon on Friday with similar speeds through Friday Evening.
- Widespread moderate to locally major coastal flooding along the south shore bays of southern Nassau, SW Suffolk, S Queens, Twin Forks of LI, coastal Westchester and CT for Friday am high tide cycles.
- ✓ Widespread dune erosion and scattered overwashes from breaking surf potentially peaking at 10-15 during the Fri into Fri Night period along the oceanfront.
- Areas of Black Ice and Cold temperatures Fri Eve/Night, with sub freezing temperatures continuing through Monday.





