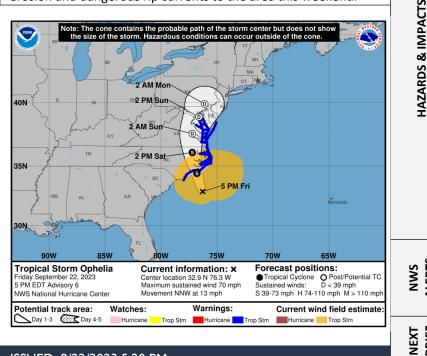
# Coastal Storm to Affect the Area this Weekend



### **OVERVIEW**

Tropical Storm Ophelia will track north into North Carolina on Saturday, weakening across the Mid Atlantic states this weekend. Meanwhile an associated warm front will approach the region Tonight and stall south of the area this weekend. This system will bring a chilly, wind swept and soaking rain, coastal flooding, beach erosion and dangerous rip currents to the area this weekend.

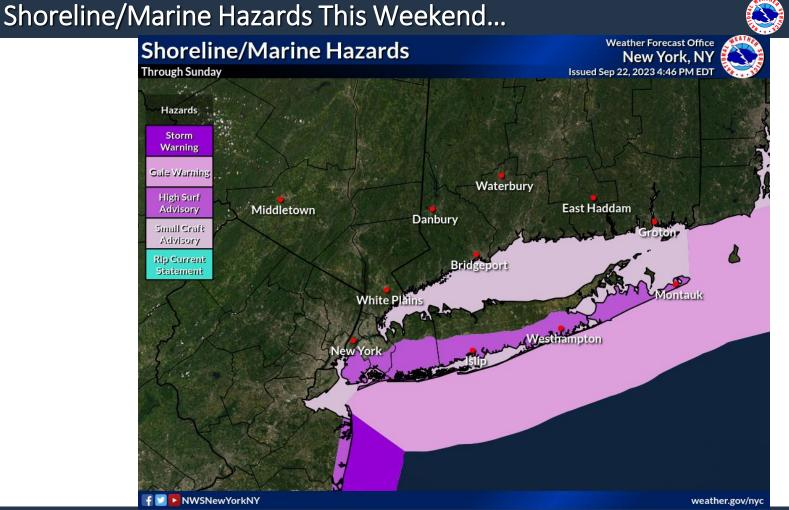


#### High surf and dangerous rip currents for ocean beaches through the weekend. Peak breaking surf of 6 to 10 ft Saturday into Sunday morning causing beach erosion/flooding and scattered areas of dune erosion during times of high tide. Localized overwash potential is low, relegated to compromised dune system. Breaking surf will subside, but continue at 4 to 7 ft Sun into early next week.

- Storm Total Rainfall: 2-3" Tonight through Sunday night (1-2" of the total falling Saturday 8am thru 8pm). Isolated higher amounts possible.
  - Peak Rainfall rates: 1/4 to 1/2"/hr possible 10am-6pm Saturday
  - Impacts: Minor urban and poor drainage flood threat, as well as along quick responding rivers and streams. Flash Flood threat is low and isolated.
- **Peak Winds:** Winds increasing to 25 to 30 mph w/gusts 40 mph across coastal locations Sat 8am thru 8pm. Gusts subsiding to 30 mph Sat Night into Mon.
  - Impacts: Potential for scattered downed tree branches due to full foliage on Saturday. A few power outages are possible.
- Minor coastal flooding (Up to 1 1/2 ft of inundation AGL) expected along vulnerable locations of NY/NJ Harbor, Jamaica Bay, southern bays of Nassau County, and coastal Westchester and Fairfield counties with the Saturday aft/eve high tidal cycle. Elsewhere across LI/NYC a localized minor coastal flood threat.
  - Localized minor coastal flooding is possible for these locations with the Sunday aft/eve high tide. Then possibly a more widespread minor coastal flooding threat for the early next week aft/eve high tides.
- Coastal Flood Advisories/Statements for Saturday aft/eve high tide
- High Surf Advisory Sat thru Sun AM
- Rip Current Statement thru Sun
- Gale Warning for ocean waters Sat into Sat Night
- By 6am Saturday

ALERTS

BRIEF

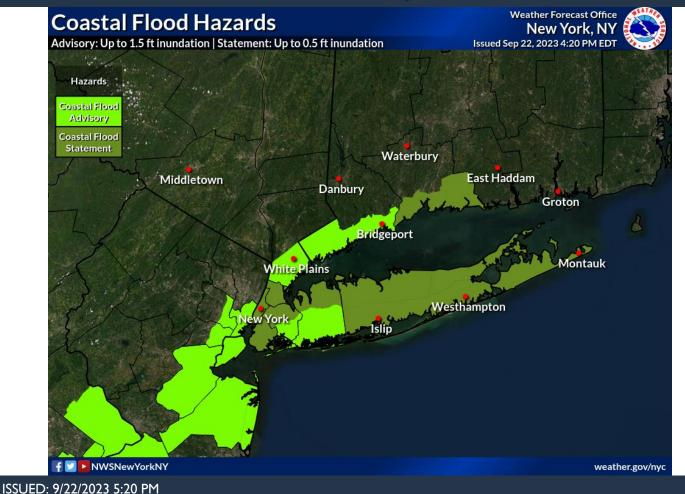


#### ISSUED: 9/22/2023 5:20 PM

www.weather.gov/nyc

### New York, NY WEATHER FORECAST OFFICE

## Coastal Flood Hazards for Saturday...





See <u>Coastal Hazard Message</u> for more hazard/impact details for your area of concern.

Additional rounds of minor coastal flooding are possible Sunday into early next week for this area.

www.weather.gov/nyc

# Total Rainfall Through Sunday Night...

ISSUED: 9/22/2023 5:20 PM

Expected Rainfall/Liquid Equivalent - Official NWS Forecast





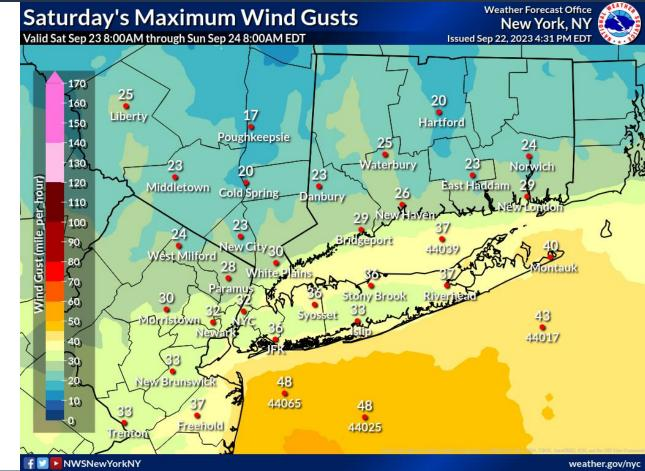
New York, NY Valid Sat 2:00AM through Mon 2:00PM EDT Issued Sep 22, 2023 3:17 PM EDT 30" -15' Hartford -10" Poughkeepsie 2.19 -6" Storm Total Precipitation (in) Vaterbury Norwich 2.48" -3" Michellerown Deleta Cold/Spring. 2.04 Danbury 1.5" New Haven -1" 2.2 -0.5" dgepor 2.52" West Milford Montauk 0.25" Plains -0.1" Westhampton Islip -0.01" NWSNewYorkNY weather.gov/nyc

1-2" of this rainfall total falling 8am to 8pm Saturday, with peak rainfall rates of 1/4 to 1/2"/hr.

www.weather.gov/nyc

## Maximum Expected Wind Gusts...





ISSUED: 9/22/2023 5:20 PM

www.weather.gov/nyc