



This is a Live Virtual Class

- Voice in Computer no phone needed - headphones helpful
- All are in listen mode until the end

New to GoToWebinar? Here's the basics



the Menu bar

- Audio tests your volume
- Attendees all in attendance
- Poll answer poll questions
- Questions type in a question for the speaker to answer
- Handouts download & print
- Chat speaker's comments
- Click on the Hand to raise
- Click orange arrow to collapse window



Objectives

- Understand the roles & importance of the Weather Spotter
- Provide accurate and timely reports of severe weather
- Describe your community's severe weather threats
- Properly define a severe thunderstorm and basic thunderstorm structure
- Learn how to prepare and be safe during severe weather

Concentration on Basic weather spotting and the Checklist

Now let's look back to last year.....



Wind & Tornado Damage - May 3, 2022



Spokane, WA



Flooding - June 13-14, 2022

Palouse River, St. Joe River and the Pend Oreille River





Flash Flooding - July 4, 2022

Conconully, WA







Large Hail - August 11, 2022



Otis Orchards, Rockford to Newman Lake



National Weather Service - Spokane, WA

To our current Weather Spotters....



THANK YOU!









Eyes and Ears of the National Weather Service with a count of over 1200 across the Inland NW!

www.weather.gov/spokane

New to the program? What is a Weather Spotter?

- Weather enthusiast who volunteers time to report severe or hazardous weather
 - As needed basis
 - No weather equipment necessary
 - Simply call, email or send a report online
 - Become the eyes and ears of the National Weather Service



National Weather Service (NWS)

- •Part of the Federal Government Dept of Commerce NOAA
- •Responsible for all weather/water Watches & Warnings
- Works with local agencies
- Observe & Forecast
- "Behind the Scenes"
- Decision Support
- Preparedness & Education







NWS Spokane Forecast & Warning Area



Includes 2 states

- 13 counties in eastern WA
- 8 counties in north Idaho

Elevations range

- 9500+ ft in the north Cascades
- 170 ft along the mid Columbia River




NWS Observations & Tools







Doppler Weather Radar





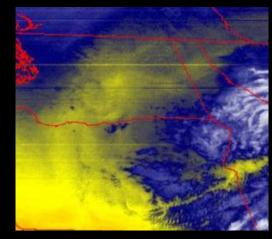


Weather Balloon - Radiosonde




Weather Satellites

IR, Water Vapor & Visible
New images every 5 minutes
Aids in early detection
Thunderstorms & Wildfires








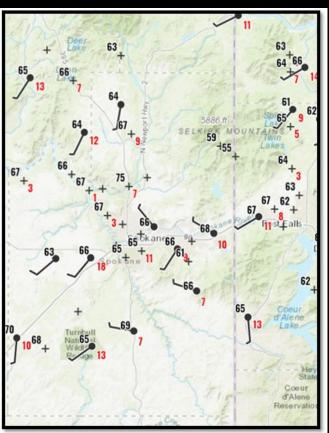




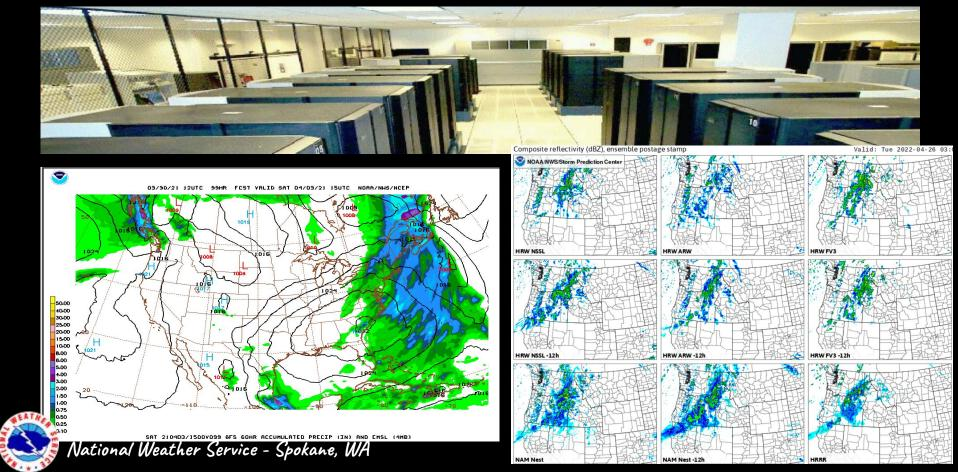
Surface Observations & Web Cams



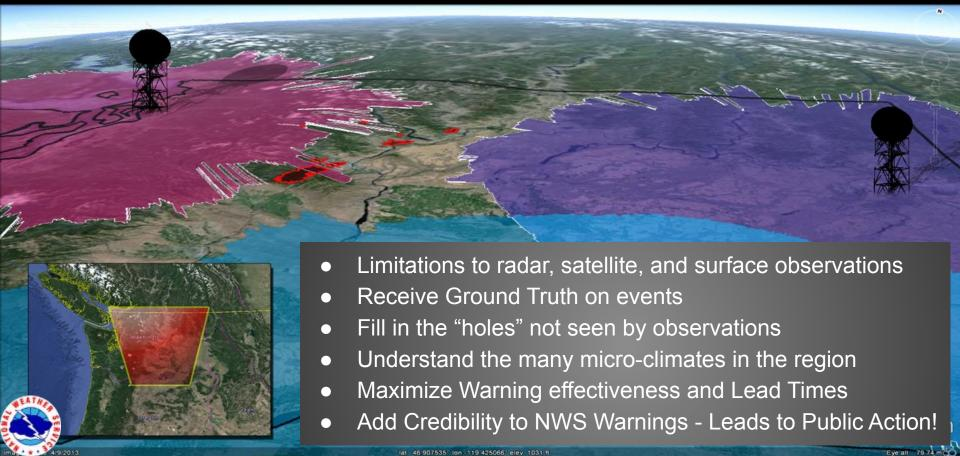




Supercomputers & High Resolution Models



We need weather spotters! Why?



#1 Poll Question

What is the role of a weather spotter?



What's in a Spotter Report?



- Specifics...Tell us the story!
 - Who...What...and Where

- Spotter ID & Location
- When the event began and/or ended
- Estimate of wind speed and/or hail size
- · Damage and injury reports
- If unsure report your uncertainty
- Include reports while traveling & any delayed or second hand reports

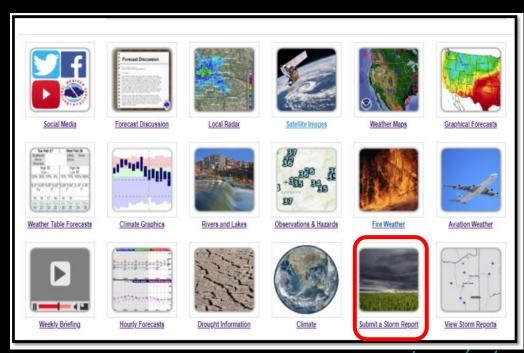
How Spotters Report - Easiest Phone Call



How Spotters Report – Just as easy Online Reports

www.weather.gov/Spokane





Share weather data - Social Media

Twitter



- @NWSSpokane
- #wawx & #idwx
- Share reports & pictures
- Monitored 24/7

Facebook

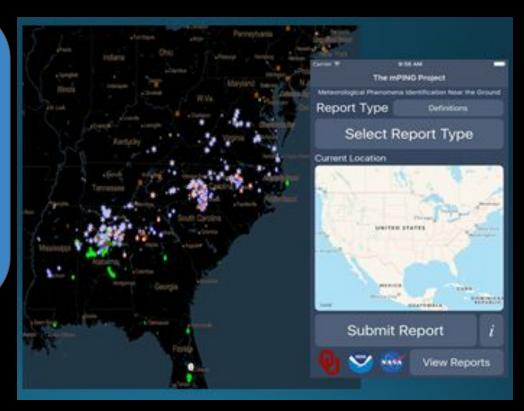


- NWS Spokane
- Send reports & pictures
- Monitored 24/7

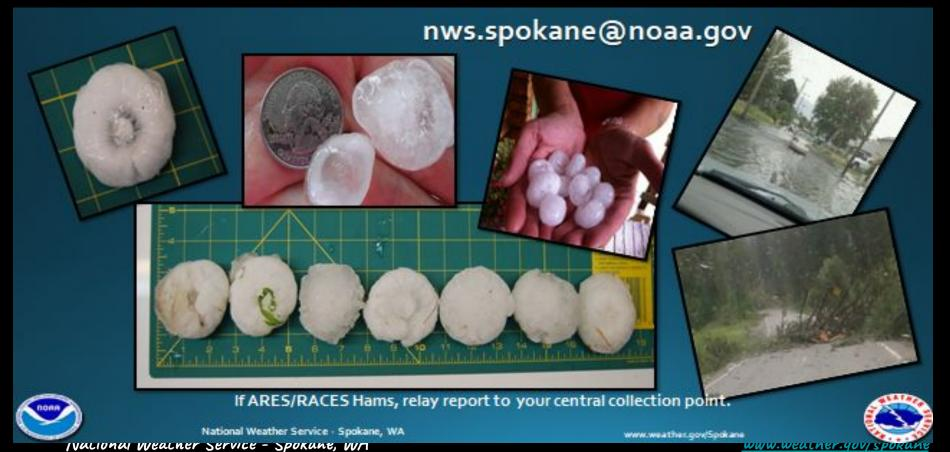


Share weather data - mPING

- Smartphone App
- Available on IOS and Android
- Reports sent to NWS
- Reports are anonymous
- Crowdsourcing
- Very easy to use
- https://mping.nssl.noaa.gov




Share your weather photos



Examples of Spotter Reports

Good Spotter Report

This is Tom Smith, Spotter Spokane #25 calling from my home on the South Hill. There is currently large hail falling. I measured one stone and it's about the size of a quarter. It began about 30 minutes ago.



Needs Improvement

Hi there, how are you doing? Who is this?Well hi Steve! I'm a spotter in Okanogan County. I see lightning to the north and it rained here a little bit ago. The news is saying it's much worse to the south. Are we going to get another thunderstorm?How long is it supposed to last? How's your evening going?



Mational Weather Service , Spokane Wil

NWS may Contact You!

As a registered weather spotter, you'll share your phone number with the NWS.

If we see severe or hazardous weather near your location....

We will likely try to call and get information on what you are experiencing (ground truth) based on what is seen on radar





Emails are Important

Besides a phone number, it's important to keep emails current.

You will likely be notified the day before/day of by email when there is a WIDESPREAD Severe Weather Risk/Thunderstorm Outbreak

We send periodic emails to alert you of the quarterly newsletter and upcoming training opportunities.





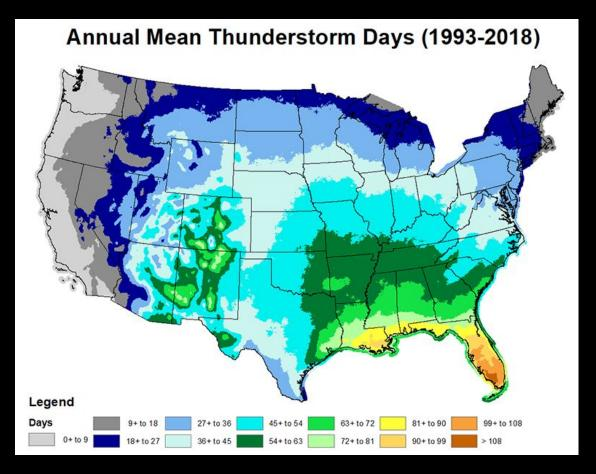


#2 Poll Question

What is necessary to give in a spotter report?



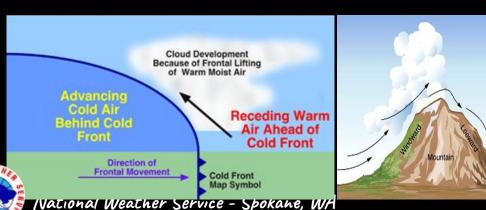
U.S. Thunderstorm Distribution

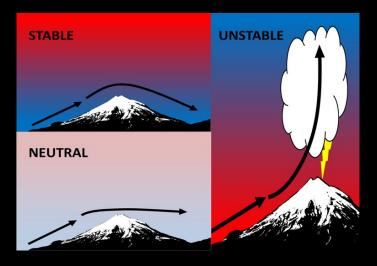


Thunderstorm Ingredients



Moisture





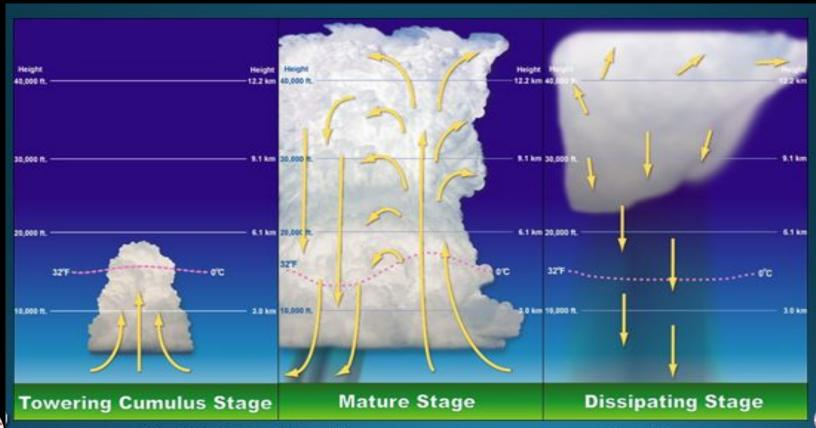
Instability



Llft




Stages of a Thunderstorm





Anatomy of Thunderstorm



What is a Severe Thunderstorm?

Winds \geq 58 mph





Hail ≥ 1" in diameter

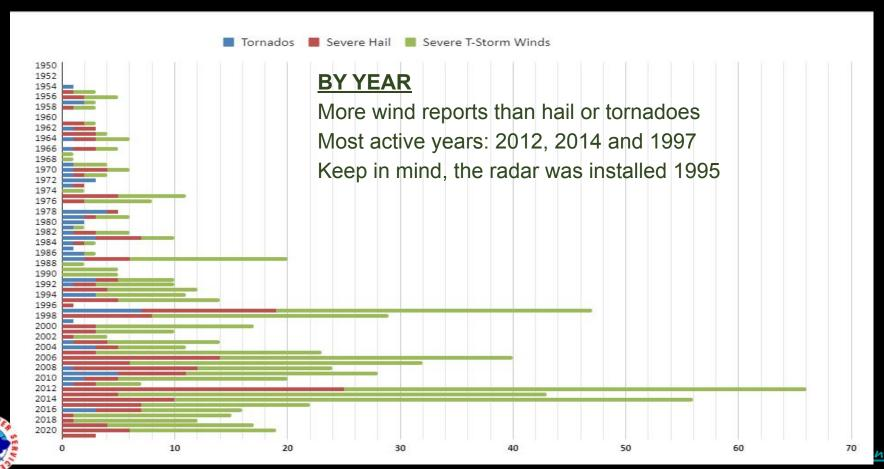


Tornado

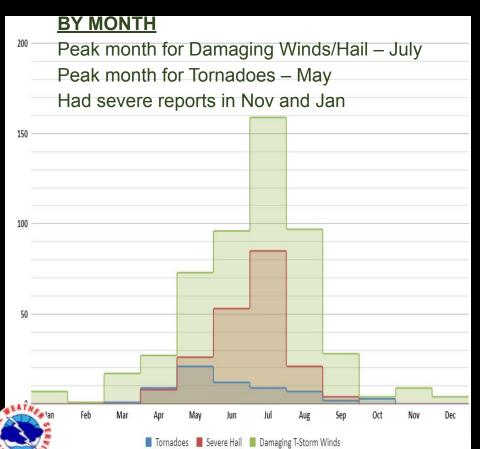


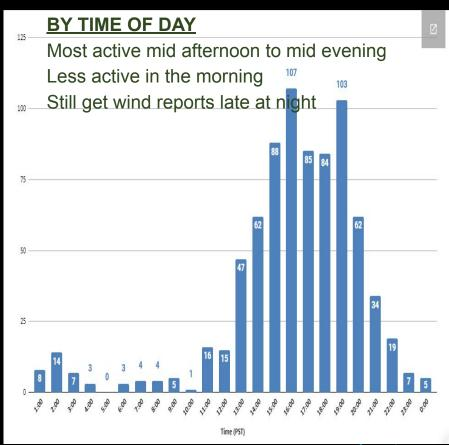
- Less than 10% of all thunderstorms are Severe
- Though Lightning is ALWAYS extremely dangerous, the amount of lightning does not make a storm SEVERE.

Local Severe Weather Climatology



More Local Severe Weather Climatology





#3 Poll Question

What makes a thunderstorm severe?



Tornado

A violently rotating column of air, attached to a thunderstorm and touching the ground.

Typical Inland NW Tornado

- Less than 5 minutes on the ground
- ½ mile track
- Max wind speeds of 80-110 mph
- Mostly EF0 to EF1

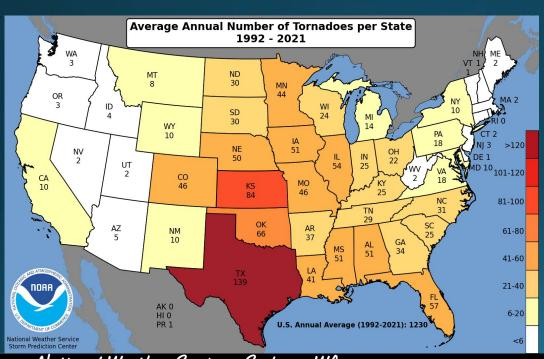






How are tornadoes measured?

The Enhanced Fujita Scale

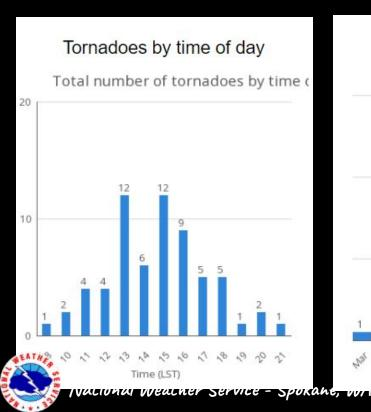


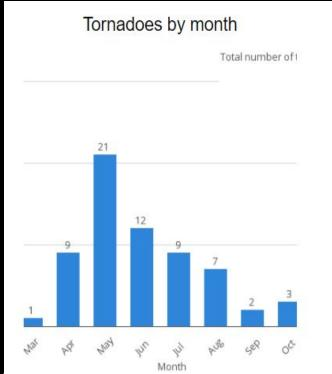
EF-Scale	Speed
EFo	65-85 mph
EF1	86-110 mph
EF2	111-135 mph
EF ₃	136-165 mph
EF4	166-200 mph
EF ₅	>200 mph

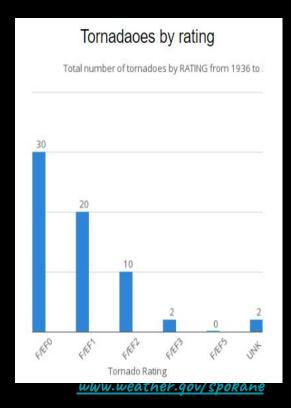
Inland NW Tornado Stats ~ 64 reports

(1936-2016)

In Spokane metro area: last time tornado spotted was 2022 There have been 15 tornadoes in the metro area.







What about Funnel Clouds & Dust Devils?

- Funnel clouds stay aloft attached to storm cloud
- Dust devils start at the ground and extend upward
- Tornadoes extend from storm cloud to the ground
- In doubt, check for cloud cover and debris on ground
- Take a picture and share!









#1 Tornado - May 6, 2022 - West Plains



#2 Tornado - May 6, 2022 - Spokane



Cloud Types







www.wcwcrior.gov/spokw







National Weather Service Spokane

#4 Poll Question

Identify this image.



Strong or Damaging Winds

- Strong downburst winds or straight line winds
- Can be convective or sustained strong winds
- Report any winds estimated to be over 40 mph
- Winds that produce any damage
 - Downed trees, power lines, structure damage
- Remember, severe/high winds > 58 mph

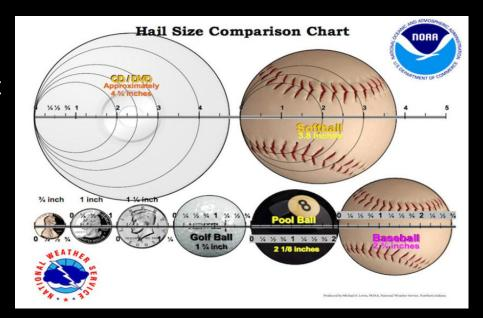




Beaufort Number	Range	H Average	Terminology	Description
0	0	0	Calm	Calm. Smoke rises vertically.
1	1-3	2	Light air	Wind motion visible in smoke.
2	4-7	6	Light breeze	Wind felt on exposed skin. Leaves rustle.
3	8-12	11	Gentle breeze	Leaves and smaller twigs in constant motion.
4	13-18	15	Moderate breeze	Dust and loose paper is raised. Small branches begin to move.
5	19-24	22	Fresh breeze	Smaller trees sway.
6	25-31	27	Strong breeze	Large branches in motion. Whistling heard in overhead wires. Umbrella use becomes difficult.
7	32-38	35	Near gale	Whole trees in motion. Some difficulty when walking into the wind.
8	39-46	42	Gale	Twigs broken from trees. Cars veer on road.
9	47-54	50	Severe gale	Light structure damage.
10	55-63	60	Storm	Trees uprooted. Considerable structural damage.
11	64-73	70	Violent	Widespread structural damage.

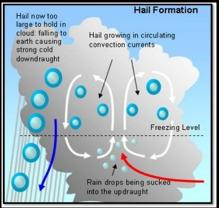
Hail

- Strong updraft keeps chunks of ice aloft
- Circulated within a storm and collects layers of water and freezes
- Can fall to the ground at > 100 mph
- Severe hail ≥ 1" diameter
- Always report the largest Hailstone you see in the pile.









Heavy Rain

Report heavy downpours or long periods of steady rain Give specific locations - streets and creeks

- 0.50"+ in 1 hour convective
- 1.0" in 12 hours or 1.5"+ in 24 hours stratiform





Flooding & Flash Flooding

Rising water on rivers, streams & low spots Give specific locations of streams & streets











www.weather.gov/spokane

Mud & Debris Flows

National Weather Service - Spokane, was

Water-saturated rock, mud and debris moving down a slope Give specific locations, roadways or intersections

Post-fire Floods

Harts Pass - August







Dust Storms

- Prolonged dry spell + strong winds + plowed fields
- Sudden reduction in visibility
- Give locations of roads and intersections
- Also called Haboobs
- If widespread, can lead to air quality issues
- Keep in mind Smoke can limit visibilities as well.









Lightning

- Lightning can strike as far as 10 miles from the thunderstorm.
- More than 50% of lightning deaths occur AFTER the storm has passed

When Thunder Roars, Go Indoors



Seek Safe Shelter indoors - or vehicle if needed Stay away from windows & doors Don't use a corded phone or take a bath/shower





#5 Poll question

Identify this image.



Spotter Safety

- Personal Safety is the Primary Objective of every spotter
- Protect You and Your Family First
- Do NOT put yourself in harm's way
 - Don't walk or drive over obstructions as flooded roads or downed power lines
 - o Don't put yourself under objects that have the potential to fall or be blown over
- ACES Awareness, Communication, Escape Route and Safe Zones







Lightning Safety

1. Be Aware of your Surroundings!



Lightning Safety Tips

When Thunder Roars



Go Indoors!

STOP All Activities.

Seek shelter in a substantial building or hard-topped vehicle.

Wait 30 minutes after the storm to resume activities.

SAFEST

Go indoors and stay inside until 30 minutes after the last clap of thunder





NOT SAFE

Do not take shelter under a tree, on a hilltop or in an open field





Take shelter in a hard-topped vehicle



If you cannot get indoors or in a vehicle, go to the lowest area nearby and make yourself as small a target as possible



Tornado Safety Tips



OUTSIDE

- People in open rural areas may be able to drive away from a distant approaching tornado
- If tornado is unavoidable, seek shelter in strong building or ditch
- Do not ride out tornado in auto!

Treat Severe Thunderstorm or High Wind Warnings Seriously! Straight line winds can be as Destructive as a Tornado

INSIDE

- Seek shelter in a strong building
- Underground shelter & "safe room" is the best
- Otherwise small interior room on lowest floor (bathroom or closet, cover yourself)
- Stay away from windows!!!Abandon mobile homes!



Flash Flood Safety Tips



- Do not cross a flooded roadway!!!
- Do not walk/hike/stand near flood waters!
- Be patient, wait for water to recede, or find an alternate route.
- Are you in a low-lying area that is flood prone? Seek higher ground.
- 2 Feet of Flowing water will carry away most vehicles
- Keep in mind, flooding may occur many miles away from the thunderstorm/source

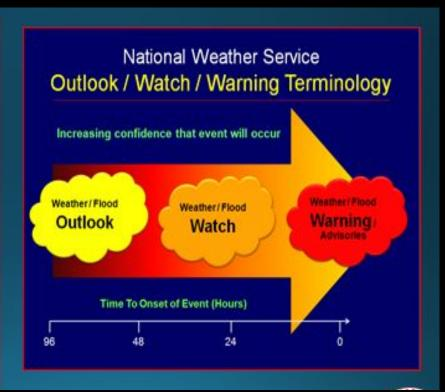
#6 Poll question

Where is a safe place to go during a thunderstorm?



Stay Informed - NWS Terminology

- Watch: Conditions are favorable, but not imminent, for severe weather or flooding
- Warning: Severe weather or flooding is imminent or already occurring
- Advisory: Minor nuisance or inconvenient weather or flooding is expected, but in most cases not anticipated to adversely affect plans.



Short fused

Tornado

Flash Flood

Severe Thunderstorm

Long fused

High Wind

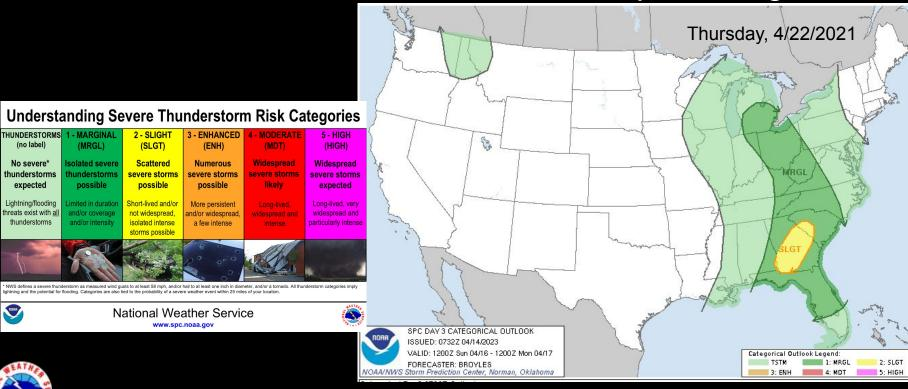
Flood

Winter Storm

Red Flag



National Storm Prediction Center www.spc.noaa.gov



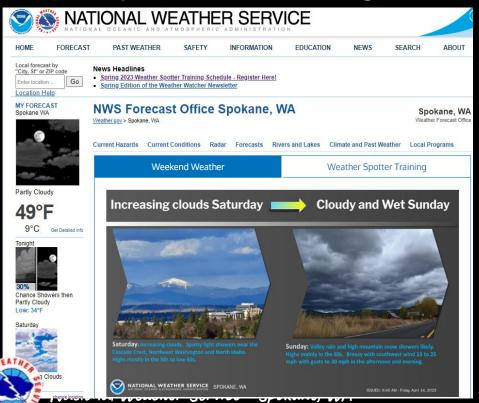
Watch, Warning, Advisory

TYPE	DEFINITION	THREAT	ACTION
WARNING	Hazard is occurring, imminent, or very likely	Threat to life & property	Take protective action
WATCH	Conditions are <u>favorable</u> for hazard to occur	Threat to life & property	Have a plan of action
ADVISORY	Hazard is occurring, imminent, or very likely	Threat of significant inconvenience	Use caution

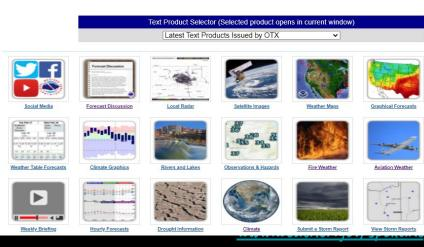


NWS Spokane Web Page

www.weather.gov/Spokane







On your Smartphone

mobile.weather.gov





conditions, hazards, and

forecast

Hit 'Go'

Smart Phone Enabled

Home Screen

your 'Home' screen for

quick access

Wireless Emergency Alerts (WEA)



Alert Categories

- Presidential
- Imminent threat to life and property (e.g., severe weather, HazMat, earthquake)
- AMBER Alert/child abduction

Alert Message Content (90 characters)

- · What is happening
- Area affected
- Til time
- Recommended action
- · Alert originator





Smartphone Apps

- FEMA
 - ALL NWS alerts for up to 5 locations
 - · Android, Apple, and BlackBerry
- Red Cross Apps
 - Two apps with alerts and safety information (Android and Apple)
 - Emergency App: 35 different severe weather and emergency alerts
 - Tornado App: Tornado Watch and Warning Alerts
 - Audible siren for Tornado Warnings





NOAA Weather Radio

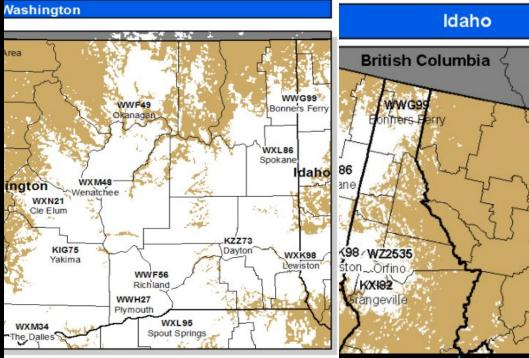
Continuous operation.

Battery backup capable.

Handheld device great for outdoor activities.

Can drive across the country and get info anywhere along path.





www.weather.gov/spokane

Be Prepared - Disaster Kits and Disaster Plans

- Water, one gallon of water per person per day for at least three days
- Food & medicine/prescriptions, at least a three-day supply
- Radio, battery-powered or hand crank radio and a NOAA Weather Radio with tone alert and extra batteries for both
- Flashlight and extra batteries
- First aid kit
- Whistle to signal for help
- Dust mask to help filter contaminated air and plastic sheeting and duct tape to shelter-in-place
- Moist towelettes, garbage bags and plastic ties for personal sanitation
- Wrench or pliers to turn off utilities
- · Manual can opener for food
- Local maps
- · Cell phone with chargers, inverter or solar charger





Other Ways to Get Involved

- Weather Spotter
- ☐ Join the Community
 Collaborative Rain, Hail, and
 Snow Network

Join the Citizens Weather Observers Program





Community Collaborative Rain, Hail and Snow Network - CoCoRaHS

Help Observe Precipitation in your Community www.cocorahs.org
Volunteer take readings once a day - transmit on mobile device






Community Collaborative Rain, Hail and Snow Network - CoCoRaHS

Five easy steps

- 1. Sign-up at on the CoCoRaHS web site www.cocorahs.org
- 2. Obtain a 4" plastic rain gauge
- 3. View the online "training slide show"
- 4. Set up the gauge in a "good" location in your yard away from trees
- 5. Start observing precipitation and report online daily





Citizen Weather Observer Program - CWOP



www.wxqa.com

- Have a weather station and want to share data online
- Has a PC and Internet access
- Register Online & Receive a weather station ID
- Transmits data every 15 mins

Different programs - All useful to the NWS

Spotter

Severe Weather

No instruments required

Event driven

Weather.gov

CoCoRaHS

Precipitation only

Rain gauge required

Daily commitment

Cocorahs.org

CWOP

Weather data

Weather station

Daily commitment

Wxqa.com



Weather Spotter Resources Online

www.weather.gov/spokane

- Latest radar & satellite images
- Current watches, warnings & forecasts
- Latest NWS Storm Reports
- Maps of NOAA Weather Radio frequencies
- Current & Past Newsletters
- Spotter Guide
- Additional training resources -

MetEd



What about Weather Spotter Training?

Spotter training sessions are important and needed to stay current on severe weather spotting. The sessions are conducted by the National Weather Service in the spring and fall. It's an opportunity for spotters to review basic spotter techniques and weather safety concerns.

- Spotter Training Schedule will be posted when and where classes are offered.
- Recorded Spotter training is available locally and nationally

Locally Recorded Spotter Training

Fall Spotter Training 2022	Snow Measurement Training 2022	
Notes	Notes	
Basic Spotter Training 2022	Advanced Spotter Training 2022	
Notes	Notes	
Fall Spotter Training 2021	Snow Measurement Training 2021	
Notes	Notes	
Basic Spotter Training 2021	Advanced Spotter Training 2021	
Notes	Notes	

National Spotter and Observer Training

COMET MetEd	CoCoRaHS
SKYWARN Spotter Training - Basic	CoCoRaHS slide shows
Role of the SKYWARN Spotter	CoCoRaHS videos
SKYWARN Spotter Convective Basics	Wx Talks Webinars



#7 Poll question

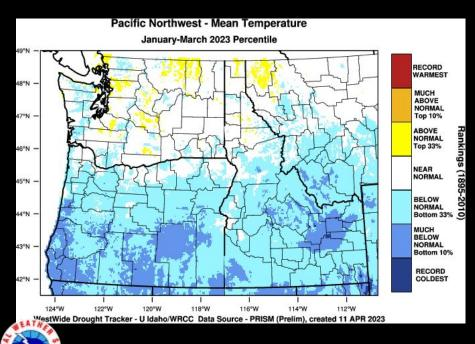
What is a good way to stay informed about severe weather?

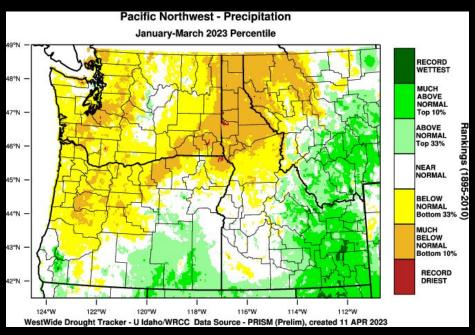


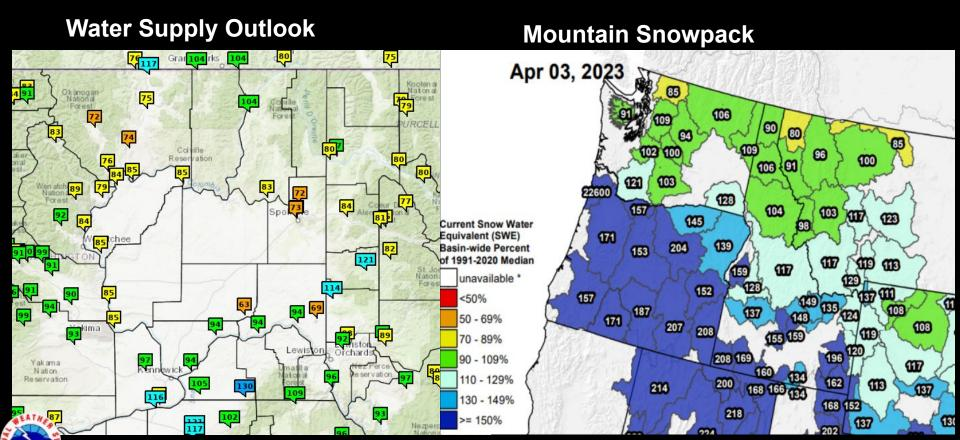
So far this year...

wrcc.dri.edu/

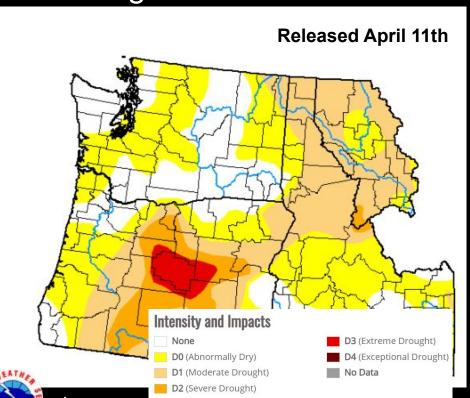
January -Mild & Unsettled February - Cool & dry March - Cool & Dry April so far - Cool & Wet

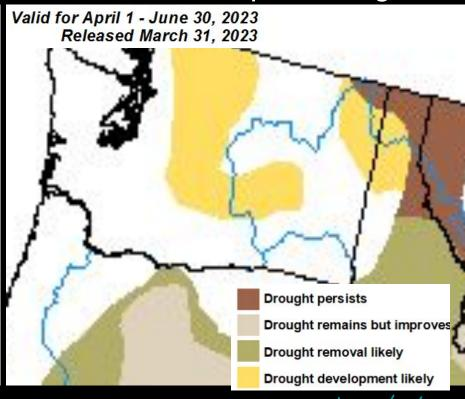




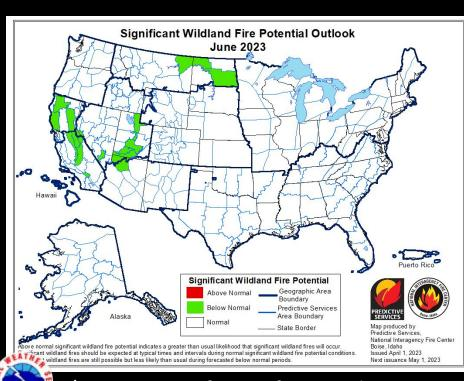


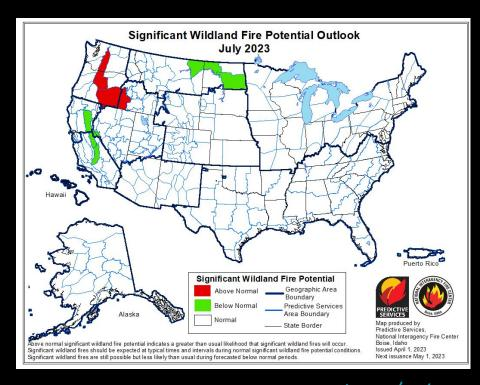
US Drought Monitor & Seasonal Outlook <u>www.cpc.noaa.gov</u>





Wildland Fire Potential <u>www.nifc.gov</u>

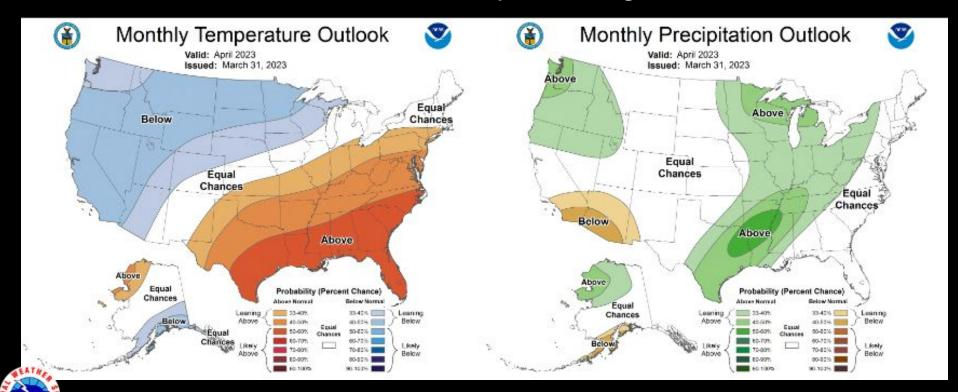




Seasonal Outlook 2023 - April

One Month Outlook

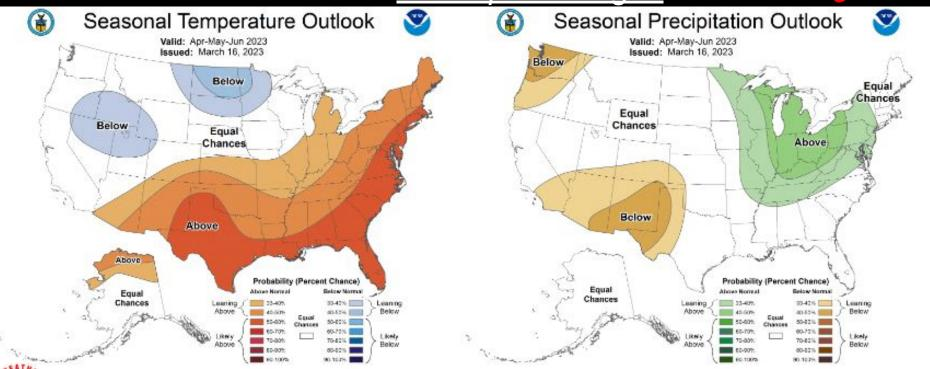
www.cpc.noaa.gov



Seasonal Outlook 2022 - April thru June

3 Month Outlook

www.cpc.noaa.gov



NWS + Weather Spotters = Saved Lives

nws.spokane@noaa.gov

THANK YOU!

What's Next?

You will receive a follow-up email

- register as a weather spotte
- Spotter ID
- Spotter training certificate

Any Questions?

I will unmute you - then you unmute yourself to talk.

CERTIFICATE OF ACHIEVEMENT

The oriflator is awarded to

XXX XXX

Latah #XXX

SKYWARN

Is asseption for the related around-most and to the aroun well-asset of the remarks of the related around-most of the around well-asset of the remarks of the r

View from Steptoe Butte, May 2018

