...PRELIMINARY DAMAGE SURVEY RESULTS FOR JEFFERSON COUNTY ILLINOIS...

THE FOLLOWING IS A PRELIMINARY DAMAGE ASSESSMENT FOR THE DAMAGE THAT OCCURRED OVER JEFFERSON COUNTY ILLINOIS ON JULY 21 2006.

* EVENT DATE: FRIDAY JULY 21

* EVENT TIME: APPROXIMATELY 1230 PM - 100 PM.

* EVENT TYPE: STRAIGHT LINE WIND DAMAGE - DOWNBURST


* EVENT LOCATION: WIDESPREAD DAMAGE THROUGHOUT COUNTY

* PEAK WIND: 80 TO 100 MPH

* INJURIES: NONE

* FATALITIES: NONE

* DISCUSSION/DAMAGE: SEVERAL HUNDRED HOMES WITH CONSIDERABLE ROOF DAMAGE DUE TO WIND DAMAGE AND FALLEN TREES. MANY LARGE LIMBS AND SOME TREES FALLEN ON HOUSES. SEVERAL THOUSAND TREES DOWN THROUGHOUT THE COUNTY. CONSIDERABLE CROP DAMAGE...ESPECIALLY NEAR MOUNT VERNON. TRACTOR TRAILERS OVERTURNED ON THE INTERSTATE.



Above: Photo of damaged grade school in Woodlawn, which is several miles west of Mount Vernon near I-64



Above: Tree damage was extensive in Mount Vernon



Above: Damage in southeast Mount Vernon

HISTORY: The origins of this widespread, extremely damaging wind event were in the St. Louis area, which suffered its second round of punishing storms in less than three days. These storms were responsible for the largest power outage in the history of St. Louis.

The complex of severe thunderstorms formed in a very moist and unstable air mass over the mid-Mississippi Valley. These storms moved east-southeast and expanded in size across southern Illinois, western Kentucky, and southwest Indiana during the afternoon. The storms also affected a small part of southeast Missouri, mainly from Cape Girardeau north and northwest. View archived surface and upper air maps, satellite and radar imagery, and watch boxes from the Storm Prediction Center here: http://ow.ly/Nvc4F

EFFECTS: Jefferson County, Illinois suffered extreme wind damage. Dozens of homes were severely damaged, mostly by falling trees. Three homes were destroyed. Widespread power outages affected the county for several days. Mobile homes from a sales company were blown onto nearby Interstate 57. Semis were overturned. Several people were directly injured by the storms, mostly due to falling trees. Damage will be in the millions of dollars. The damage was surveyed and photographed by NWS personnel the following morning.

Other significant wind damage reports during this round of storms were from Hamilton County, IL east-southeast across Gallatin County, IL, Posey County, IN, and Henderson, KY to Owensboro. Numerous trees and power lines were blown down in these areas. Widespread power outages were reported in Gallatin County. Winds estimated near 70 MPH in the Henderson and Owensboro areas of northwest Kentucky downed numerous trees. A gust to 64 MPH was recorded at the Owensboro airport. Numerous trees and/or power lines were down in the Ohio River counties of southwest Indiana. A school was reportedly unroofed in Posey County, IN. In Perry County, Missouri, a downburst and a weak tornado occurred near Friedenburg:

...PRELIMINARY DAMAGE SURVEY RESULTS FOR PERRY COUNTY MISSOURI...

THE FOLLOWING IS A PRELIMINARY DAMAGE ASSESSMENT FOR THE DAMAGE THAT OCCURRED OVER PERRY COUNTY MISSOURI ON JULY 21 2006.

- * EVENT DATE: FRIDAY JULY 21
- * EVENT TIME: APPROXIMATELY 1226 PM 1230 PM.
- * EVENT TYPE: STRAIGHT LINE WIND DAMAGE/FO TORNADO
- * EVENT BEGINNING LOCATION: COUNTY ROAD 302 NEAR FRIEDENBURG
- * EVENT ENDING LOCATION: INTERSECTION OF COUNTY ROADS 300 AND 314
- * PEAK WIND: 70 MPH
- * DAMAGE DIMENSIONS: APPROX. 1 1/2 MILES WIDE BY 2 MILES LONG
- * INJURIES: NONE
- * FATALITIES: NONE
- * DISCUSSION/DAMAGE: THE EVENT BEGAN AS A THUNDERSTORM WIND GUST...WHICH CAUSED STRAIGHT LINE WIND DAMAGE. MANY TREE LIMBS WERE BROKEN AND SOME TREES WERE SNAPPED OR UPROOTED. SOME OUTBUILDINGS AND HOMES RECEIVED ROOF DAMAGE...AND ONE HOME HAD A DOOR BLOWN IN. AT THE SOUTHEAST CORNER OF THE DAMAGE PATH...AN FO TORNADO BRIEFLY DEVELOPED...AND TOSSED HAY BALES INTO A BEAN FIELD...DOWNED TREES AND TOSSED TREE LIMBS IN DIFFERENT DIRECTIONS...AND LIFTED A PORCH OVERHANG ON A HOUSE ENOUGH TO DISLODGE THE SUPPORT COLUMNS. OTHER DAMAGE TO SIDING AND SHINGLES OCCURRED. A RESIDENT HEARD A BRIEF ROARING OR RUMBLING SOUND.

Damage Photos



Elsewhere across western Kentucky and southern Illinois, spotty wind damage was reported in the form of isolated trees and power lines. Gusts were mostly estimated from 40 to 50 MPH. The storms were accompanied by very frequent lightning and torrential rainfall. A report of 3 inches of rain in 90 minutes was received across the Ohio River from Owensboro, KY in Spencer County, IN. Minor street flooding was common. Significant flooding of roads and even a few flood-prone homes occurred in the Evansville, Henderson, and Owensboro areas.

A second round of thunderstorms occurred over southern portions of southeast Missouri and western Kentucky during the evening. These storms downed isolated trees and power lines, mostly along and south of a line from Poplar Bluff, MO to Paducah, KY to Hopkinsville.

• **IMAGES and REPORTS**: A detailed listing of storm reports is appended to the bottom of this page. A total of 55 reports were received.

Below is a satellite image of the storm complex over the Lower Ohio Valley at 3:45 P.M. CDT.

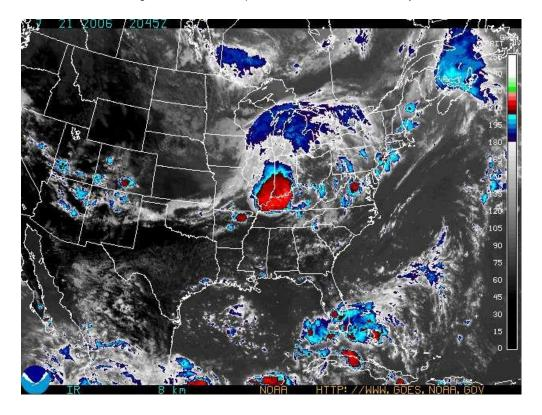


Photo of flooding in southeast part of Evansville, Indiana, courtesy of Kris Conner.



Photo of a mobile home damaged in western Marshall County, KY during the afternoon storms, courtesy of Duane Hawes (Marshall County Emergency Management)



Map of severe thunderstorm watch boxes and lightning strikes overlaid together at 2 P.M. CDT. Over 18,000 cloud-toground lightning strikes are plotted in green on this map. These strikes occurred in a one-hour time frame between 1 and 2 P.M.

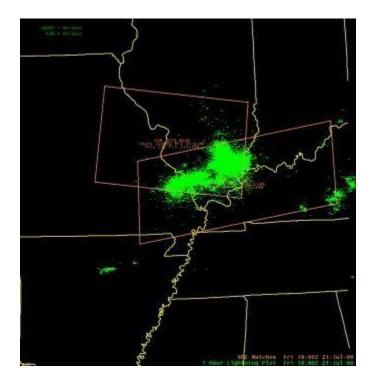


Photo of a shelf cloud in the Paducah area, courtesy of Beau Dodson. This shelf cloud, which marked the leading edge of gusty winds from an approaching line of thunderstorms, crossed most of McCracken County between 7 and 8 P.M. Wind gusts averaged near 20 MPH as the shelf cloud passed.



Tree down on power lines in Keyes City Park in Du Quoin, IL. This was a familiar sight in many counties on Friday. Photo courtesy of Jeff Profitt.



PRELIMINARY LOCAL STORM REPORT...SUMMARY

NATIONAL WEATHER SERVICE PADUCAH KY 939 PM CDT FRI JUL 21 2006

TIME	EVENTMAGREMARKS	CITY LOCATIONCOUNTY LOCATION.		
1236 PM 07/21/2006	TSTM WND DMG	4 N WALTONVILLE JEFFERSON		
	WINDOWS BLOWN OU	T OF A HOUSE. LARGE	TREE	LIMBS DOWN.
1240 PM 07/21/2006	TSTM WND DMG	10 W MOUNT VERNON JEFFERSON		38.32N 89.10W TRAINED SPOTTER
	8 INCH TREE LIMB	S DOWN		
		4 N WALTONVILLE JEFFERSON		38.27N 89.04W FIRE DEPT/RESCUE
1246 PM 07/21/2006	TSTM WND GST E65.00 MPH	DIX JEFFERSON	IL	38.44N 88.94W TRAINED SPOTTER
1247 PM 07/21/2006		INA JEFFERSON	IL	38.15N 88.90W TRAINED SPOTTER
1253 PM 07/21/2006	TSTM WND DMG	CHRISTOPHER FRANKLIN	IL	37.97N 89.05W TRAINED SPOTTER
	2 LARGE LIMBS DOWNONE LIMB FELL ON CAR			
1257 PM 07/21/2006	TSTM WND DMG	SESSER FRANKLIN	IL	38.09N 89.05W TRAINED SPOTTER
	LARGE LIMBS DOWN	TREE DOWN IN SES		
0100 PM 07/21/2006	TSTM WND DMG	MOUNT VERNON JEFFERSON	IL	38.32N 88.91W TRAINED SPOTTER
	ONE TREE DOWN			
0101 PM 07/21/2006	TSTM WND DMG	BENTON FRANKLIN		38.01N 88.92W NWS EMPLOYEE
	SIGNS BLOWN DOWNTREES DOWNSTANDING WATER ON THE ROAD			
	HAIL E0.88 INCH			38.27N 88.85W TRAINED SPOTTER
0108 PM 07/21/2006	TSTM WND DMG	DU QUOIN PERRY		38.00N 89.24W EMERGENCY MNGR
	TREES AND POWER LINES DOWN CITY WIDE			
0108 PM 07/21/2006	TSTM WND DMG	MURPHYSBORO JACKSON	IL	37.77N 89.34W EMERGENCY MNGR
	POWER LINES DOWN			
0110 PM 07/21/2006	TSTM WND DMG	MOUNT VERNON JEFFERSON		38.32N 88.91W TRAINED SPOTTER
	SEMI-TRUCK BLOWN OVER ON I-57TREES DOWNMODULAR HOMES BLOWN ACROSS INTERSTATE			
0130 PM 07/21/2006	TSTM WND DMG	DAISY CAPE GIRARDEAU	MO	37.52N 89.79W DEPT OF HIGHWAYS

3 FOOT DIAMETER TREES DOWN

0130 PM 07/21/2006	TSTM WND DMG	ELDORADO SALINE	IL	37.81N 88.44W LAW ENFORCEMENT
	TREES DOWN BETWE	EN EL DORADO AND CA	RRIER	MILLS AND
0130 PM 07/21/2006		SEDGEWICKVILLE BOLLINGER		
	TREES DOWN ACROS	SS HWY.		
0130 PM 07/21/2006	TSTM WND DMG	MCLEANSBORO HAMILTON	IL	38.09N 88.53W EMERGENCY MNGR
		SS THE COUNTYTREE		UPON AND
0145 PM 07/21/2006	TSTM WND DMG	3 N PERRYVILLE PERRY	MO	37.77N 89.87W LAW ENFORCEMENT
	SHERIFF OFFICE F	REPORTED TREES DOWN PERRYVILLE	ON HI	GHWAY 5ABOUT 3
0210 PM 07/21/2006	TSTM WND DMG	MOUNT VERNON POSEY		37.94N 87.90W LAW ENFORCEMENT
	TREES AND POWER	LINES DOWN COUNTY W	IDE	
0210 PM 07/21/2006	TSTM WND DMG	5 NW CAIRO ALEXANDER	IL	37.05N 89.24W LAW ENFORCEMENT
	TREES DOWN IN OI	LIVE BRANCH		
0210 PM 07/21/2006		HARRISBURG SALINE		37.74N 88.55W LAW ENFORCEMENT
	AND CAR	Y WIDETREES FELL		
0210 PM 07/21/2006	TSTM WND DMG	MARION WILLIAMSON	IL	37.73N 88.94W EMERGENCY MNGR
	TREES DOWN COUNTY WIDE			
0210 PM 07/21/2006	TSTM WND DMG	UNIONTOWN UNION	KY	37.77N 87.93W TRAINED SPOTTER
	LARGE TREE LIMBS DOWN ACROSS TOWN			
	TSTM WND GST E60.00 MPH	UNIONTOWN UNION	KY	37.77N 87.93W TRAINED SPOTTER
	TREE LIMBS DOWN			
0220 PM 07/21/2006	TSTM WND DMG	UNIONTOWN UNION	KY	37.77N 87.93W TRAINED SPOTTER
	ONE TREE DOWN			
0230 PM 07/21/2006		3 S HENDERSON HENDERSON		
	POWERLINES DOWN NEAR CHANDLER SCHOOL ROAD AND HWY 60			
0230 PM 07/21/2006	TSTM WND DMG	SEBREE WEBSTER	KY	37.60N 87.53W LAW ENFORCEMENT
	TREES DOWN IN NORTHERN PART OF THE COUNTY			

0239 PM 07/21/2006	TSTM WND DMG	BURNA LIVINGSTON	KY	37.26N 88.39W TRAINED SPOTTER
	TWO TREES DOWN ON HWY 60 1.5 MILES EAST OF BURNAESTIMATED 40-45 MPH WINDS			
0245 PM 07/21/2006	TSTM WND GST E0.00 MPH	ROBARDS HENDERSON	KY	37.69N 87.56W TRAINED SPOTTER
	50 TO 60 MPH WIN	NDS ESTIMATED		
0245 PM 07/21/2006	TSTM WND DMG	HENDERSON HENDERSON	KY	37.84N 87.58W TRAINED SPOTTER
	ESTIMATED 60-65 DOWN.	MPH WIND DAMAGE	NEIGHE	BORS FENCE BLOWN
0254 PM 07/21/2006	TSTM WND DMG	HENDERSON HENDERSON	KY	37.84N 87.58W TRAINED SPOTTER
	SEVERAL TREES DO	DWNSOME ACROSS TE	RAIN 1	TRACKS
	TSTM WND GST M64.00 MPH	OWENSBORO DAVIESS		37.76N 87.12W ASOS
0300 PM 07/21/2006	TSTM WND DMG	EVANSVILLE VANDERBURGH	IN	
		NES IN/AROUND CITY		
0300 PM 07/21/2006	TSTM WND GST E70.00 MPH		KY	37.76N 87.12W EMERGENCY MNGR
	HWY 60 ON DAVIES	SS/HENDERSON CO. LIN	JE1	.40 INCHES OF
0300 PM 07/21/2006		DAWSON SPRINGS HOPKINS		37.17N 87.69W EMERGENCY MNGR
	TREE DOWN ACROSS	S POWER LINES		
0305 PM 07/21/2006		BEECH GROVE MCLEAN	KY	37.62N 87.38W LAW ENFORCEMENT
	TREE ON HOMENUMEROUS TREES ACROSS ROADWAYS			
0305 PM 07/21/2006		SMITHLAND LIVINGSTON		37.14N 88.40W LAW ENFORCEMENT
	TREES DOWN ACROSS THE COUNTY			
0308 PM 07/21/2006	TSTM WND DMG	HENDERSON HENDERSON	KY	37.84N 87.58W EMERGENCY MNGR
	COUNTY WIDE TREES DOWN AND POSSIBLE STRUCTURAL DAMAGE			
0310 PM 07/21/2006		MADISONVILLE HOPKINS		
	TREES DOWN COUNTY WIDEESPECIALLY SOUTH OF MADISONVILLE AND JUST NORTHWEST OF MADISONVILLE			
0312 PM 07/21/2006		1 E OWENSBORO DAVIESS		37.76N 87.10W TRAINED SPOTTER
	SEVERAL 15-20 FOOT LIMBS DOWN			
0315 PM 07/21/2006	TSTM WND DMG	BENTON MARSHALL	KY	36.85N 88.36W LAW ENFORCEMENT

SEVERAL TREES DOWN ACROSS THE COUNTY...ROOF BLOWN OFF MOBILE HOME NEAR OAK LEVEL HIGHWAY

0335 PM 07/21/2006	TSTM WND DMG	ROCKPORT SPENCER	IN	37.88N 87.05W TRAINED SPOTTER
	SOME TREES DOWN60-70 MPH ESTIMATED WIND GUST			
0345 PM 07/21/2006	FLASH FLOOD	3 N ROCKPORT SPENCER	IN	37.93N 87.05W EMERGENCY MNGR
	FLOODING OF 231 N., JUST NORTH OF ROCKPORTBETWEEN ROCKPORT AND CHRISNEY			
0345 PM 07/21/2006	FLASH FLOOD	ROCKPORT SPENCER	IN	37.88N 87.05W TRAINED SPOTTER
	WATER DEPTH ON RO	DADS IS UP TO CAR BU	JMPER	3
0410 PM 07/21/2006	TSTM WND DMG	ELKTON TODD	KY	36.81N 87.16W EMERGENCY MNGR
	TREES DOWN IN ELI	KTONESTIMATED 40-	-45 M	PH WIND GUST
0420 PM 07/21/2006	FLASH FLOOD	EVANSVILLE VANDERBURGH		37.98N 87.54W EMERGENCY MNGR
	STANDING WATER ON RAODS AND A FEW HOMES IN A SUBDIVISION WHICH TYPICALLY FLOODS.			
0430 PM 07/21/2006	FLASH FLOOD	PHILPOT DAVIESS	KY	37.73N 86.99W FIRE DEPT/RESCUE
	WATER OVER HIGHWA	AY 142 SOUTH OF PHI	LPOT A	AND THROUGHOUT
0430 PM 07/21/2006	FLASH FLOOD	3 NNW OWENSBORO SPENCER	IN	37.80N 87.14W TRAINED SPOTTER
	3.01 INCHES IN 90 MINUTES			
0435 PM 07/21/2006		HENDERSON HENDERSON		
	WATER OVER THE ROADS COUNTY WIDE WITH A FEW CARS TRAPPED			
0454 PM 07/21/2006	FLASH FLOOD	ROCKPORT SPENCER	IN	37.88N 87.05W LAW ENFORCEMENT
	NUMEROUS ROADS UNDERWATER			
0739 PM 07/21/2006	HAIL E0.75 INCH	BARDWELL CARLISLE	KY	36.87N 89.01W LAW ENFORCEMENT
0750 PM 07/21/2006	TSTM WND DMG		KY	36.56N 89.19W LAW ENFORCEMENT
	TREES DOWN IN HICKMANESTIMATED GUST TO 60 MPH			
0800 PM 07/21/2006	TSTM WND DMG		KY	37.04N 88.67W BROADCAST MEDIA
	TREES DOWN			
0806 PM 07/21/2006	TSTM WND DMG	PADUCAH MCCRACKEN	KY	37.07N 88.64W BROADCAST MEDIA

POWER LINES DOWN IN WESTERN PADUCAH

0810 PM TSTM WND DMG 4 N MAYFIELD 36.79N 88.65W 07/21/2006 GRAVES KY LAW ENFORCEMENT

SEVERAL TREES DOWN

0850 PM TSTM WND DMG TRIGG FURNACE 36.89N 87.94W 07/21/2006 TRIGG KY LAW ENFORCEMENT

TREES DOWN