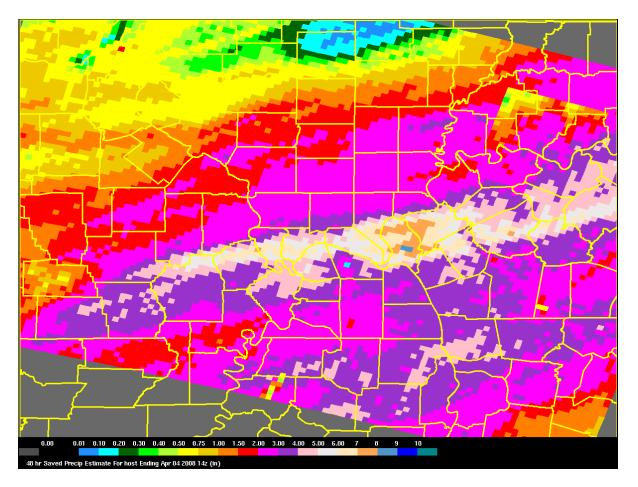
April 3rd Heavy Rain Event

Heavy rains pummeled the area once again Thursday into early Friday, adding insult to injury across already water-logged drainage basins. Generally speaking, 2 to 5 inches of rain fell in a 24-hour period ending at 7 am CDT Friday, April 4, 2008, with some locally higher observations exceeding 6 inches. The heavy rains caused numerous reports of flooding and closed some roads that were impassable just a few weeks ago during the major flooding event on March 18. While the water is receding in some areas, waters on area rivers will remain high for some time to come.

The image below represents an estimate of precipitation accumulation compiled by area Doppler radars. The precipitation accumulation is depicted over a 48-hour period ending at 9 am CDT on Friday, April 4, 2008.



Following is a tally of 24-hour rainfall totals from across the four-state region of southeast Missouri, southern Illinois, southwest Indiana, and western Kentucky as of Friday morning.

PUBLIC INFORMATION STATEMENT NATIONAL WEATHER SERVICE PADUCAH KY 1144 AM CDT FRI APR 4 2008

...UNOFFICIAL 24 HOUR RAINFALL ACCUMULATIONS... WESTERN KENTUCKY:

WESTERN KENTUCKY:
PADUCAH ASOS
EVANSVILLE ASOS
CAPE GIRARDEAU ASOS

CARBONDALE ASOS2.11	
BROOKPORT DAM (COOP)4.14	
CARBONDALE (COOP)2.70	
CAIRO (COOP)	
GRAND CHAIN DAM (COOP)6.43	
GRAYVILLE (COOP)	
GRAND TOWER (COOP)1.43	
MOUNT VERNON (COOP)0.94	
SMITHLAND DAM (COOP)3.02	
RIDGWAY 3.8 NE (COCORAHS)2.67	
ANNA 3.1 NNE (COCORAHS)2.43	
BUSH 2.0 ESE (COCORAHS)2.11	
HURST 0.2 SSE (COCORAHS)1.95	
BENTON 5.3 NNE (COCORAHS)1.67	
GRAYVILLE 1.1 N (COCORAHS)1.55	
WALTONVILLE 3.4 WSW (COCORAHS).1.03	
CISNE 4.0 E (COCORAHS)0.98	
\$\$	
ACOC. AUMONAMED CUDEACE ODCEDUAMION	CVCmpr

ASOS: AUTOMATED SURFACE OBSERVATION SYSTEM

AWSS: AUTOMATED WEATHER SENSOR SYSTEM

COOP: COOPERATIVE OBSERVER

COCORAHS: COMMUNITY COLLABORATIVE RAIN...HAIL AND SNOW NETWORK

Listed next is a compilation of reports from emergency managers, storm spotters, local law enforcement officials, and other reliable sources. While a few severe reports are included, the list is primarily comprised of flooding reports from early Thursday afternoon through Friday morning.

PRELIMINARY LOCAL STORM REPORT...SUMMARY NATIONAL WEATHER SERVICE PADUCAH KY 1212 PM CDT FRI APR 04 2008

DATE	EVENT MAG REMARKS			
0115 PM 04/03/2008	HAIL E1.00 INCH	PIEDMONT WAYNE 11 N MARBLE HILL	MO	
04/03/2008	E0.25 INCH	BOLLINGER	MO	LAW ENFORCEMENT
	PEA TO MARBLE SI	ZE HAIL. JACKSON		
0228 PM 04/03/2008	HAIL E0.75 INCH	JACKSON CAPE GIRARDEAU	MO	37.38N 89.65W EMERGENCY MNGR
	PENNY SIZE HAIL :	REPORTED BETWEEN JA	CKSON	AND
		JACKSON CAPE GIRARDEAU	MO	37.38N 89.65W TRAINED SPOTTER
0235 PM	~	R SIZE HAIL COVERED		
04/03/2008	E0.75 INCH	MOUNDS PULASKI	IL	LAW ENFORCEMENT
	_	REPORTED JUST WEST	-	
0439 PM 04/03/2008	FLASH FLOOD	ZALMA BOLLINGER	MO	137.14N 90.08W LAW ENFORCEMENT
	WATER OVER HWY P	P AND HWY H IS CLOS	ED BE'	TWEEN ZALMA AND
0444 PM 04/03/2008	FLASH FLOOD		MO	37.10N 89.56W LAW ENFORCEMENT

0445 PM 04/03/2008	HAMBURG AND BENT	ITH WATER OVER THEM ONINCLUDING I-55 JACKSON CAPE GIRARDEAU	•	37.38N 89.65W
0445 PM	JACKSONJUST OF HOWEVERROAD H. FLASH FLOOD	OADWAY ON HIGHWAY 6 N THE NORTHERN EDGE AS NOT CLOSED. DELTA	OF T	HE CITY LIMITS. 37.20N 89.74W
04/03/2008	THREE TO FOUR IN	CAPE GIRARDEAU CHES OF WATER OVER OUTHNEARLY 2 FEE	HWY P	JUST SOUTH OF
		ADVANCE STODDARD		
0452 PM 04/03/2008	WATER OVER STREE FLASH FLOOD	TS IN TOWN. METROPOLIS MASSAC	IL	37.15N 88.71W LAW ENFORCEMENT
0526 PM 04/03/2008	SEVERAL ROADS WI FLASH FLOOD	TH WATER OVER THEM MIDWAY MASSAC	THROU IL	GHOUT COUNTY. 37.23N 88.62W TRAINED SPOTTER
0622 PM 04/03/2008	NEARLY ONE HALF WELL OUT OF ITS	AY LEADING INTO COM FOOT OF FAST MOVING BANKS WITH LARGE DE DONIPHAN RIPLEY	WATE BRIS	R. LOCAL CREEK IS WITHIN THE FLOW.
0625 PM		EPORTED IN THE COMM		
04/03/2008	M0.75 INCH	DU QUOIN PERRY	IL	BROADCAST MEDIA
0647 PM		EPORTED. 6 E BENTON		
0647 PM 04/03/2008	DIME SIZE HAIL R. HAIL MO.75 INCH DIME SIZE HAIL R		IL	38.01N 88.81W TRAINED SPOTTER
0647 PM 04/03/2008	DIME SIZE HAIL RHAIL MO.75 INCH DIME SIZE HAIL REFLASH FLOOD	EPORTED. 6 E BENTON FRANKLIN EPORTED NEAR LOGAN.	IL KY NDER	38.01N 88.81W TRAINED SPOTTER 37.34N 87.51W TRAINED SPOTTER WATER. MADISON
0647 PM 04/03/2008 0729 PM 04/03/2008	DIME SIZE HAIL R. HAIL MO.75 INCH DIME SIZE HAIL R. FLASH FLOOD PARKWAY PLAZA MA SQUARE DRIVE HAS MALL.	EPORTED. 6 E BENTON FRANKLIN EPORTED NEAR LOGAN. MADISONVILLE HOPKINS LL PARKING LOT IS U	IL KY NDER NG SE	38.01N 88.81W TRAINED SPOTTER 37.34N 87.51W TRAINED SPOTTER WATER. MADISON CTIONS NEAR THE
0647 PM 04/03/2008 0729 PM 04/03/2008 0739 PM 04/03/2008	DIME SIZE HAIL R HAIL M0.75 INCH DIME SIZE HAIL R FLASH FLOOD PARKWAY PLAZA MA SQUARE DRIVE HAS MALL. FLASH FLOOD HIGH WATER REPOR FLASH FLOOD	EPORTED. 6 E BENTON FRANKLIN EPORTED NEAR LOGAN. MADISONVILLE HOPKINS LL PARKING LOT IS U STANDING WATER ALO GREENVILLE MUHLENBERG TED ALONG COUNTY HI	IL KY NDER NG SE KY GHWAY	38.01N 88.81W TRAINED SPOTTER 37.34N 87.51W TRAINED SPOTTER WATER. MADISON CTIONS NEAR THE 37.21N 87.18W LAW ENFORCEMENT 601. 37.18N 89.74W
0647 PM 04/03/2008 0729 PM 04/03/2008 0739 PM 04/03/2008	DIME SIZE HAIL R HAIL M0.75 INCH DIME SIZE HAIL R FLASH FLOOD PARKWAY PLAZA MA SQUARE DRIVE HAS MALL. FLASH FLOOD HIGH WATER REPOR FLASH FLOOD HWY P SOUTH OF D WATER AND IMPASS ALSO UNDER WATER	EPORTED. 6 E BENTON FRANKLIN EPORTED NEAR LOGAN. MADISONVILLE HOPKINS LL PARKING LOT IS U STANDING WATER ALO GREENVILLE MUHLENBERG TED ALONG COUNTY HI 1 S DELTA CAPE GIRARDEAU ELTA IS ALMOST COMP ABLE. HWY EE BETWEE AND CLOSED.	IL KY NDER NG SE KY GHWAY MO LETEL N DEL	38.01N 88.81W TRAINED SPOTTER 37.34N 87.51W TRAINED SPOTTER WATER. MADISON CTIONS NEAR THE 37.21N 87.18W LAW ENFORCEMENT 601. 37.18N 89.74W TRAINED SPOTTER Y COVERED IN TA AND CHAFFEE IS
0647 PM 04/03/2008 0729 PM 04/03/2008 0739 PM 04/03/2008	DIME SIZE HAIL R HAIL M0.75 INCH DIME SIZE HAIL R FLASH FLOOD PARKWAY PLAZA MA SQUARE DRIVE HAS MALL. FLASH FLOOD HIGH WATER REPOR FLASH FLOOD HWY P SOUTH OF D WATER AND IMPASS.	EPORTED. 6 E BENTON FRANKLIN EPORTED NEAR LOGAN. MADISONVILLE HOPKINS LL PARKING LOT IS U STANDING WATER ALO GREENVILLE MUHLENBERG TED ALONG COUNTY HI 1 S DELTA CAPE GIRARDEAU ELTA IS ALMOST COMP ABLE. HWY EE BETWEE AND CLOSED.	IL KY NDER NG SE KY GHWAY MO LETEL N DEL	38.01N 88.81W TRAINED SPOTTER 37.34N 87.51W TRAINED SPOTTER WATER. MADISON CTIONS NEAR THE 37.21N 87.18W LAW ENFORCEMENT 601. 37.18N 89.74W TRAINED SPOTTER Y COVERED IN

SEVERAL	SEC	YAADNC	ROADS	IIHTIW 8	1 THE	COU	JNTY .	ARE	UNDERWATI	ΞR.
ROUTE 1	WAS	PARTIA	ALLY I	FLOODED	BUT	THE	WATE	R HA	S SINCE	

RECEDED AT THIS TIME.

0942 PM FLASH FLOOD EARLINGTON 37.27N 87.52W 04/03/2008 HOPKINS KY TRAINED SPOTTER

ALONG HWY 112 FROM DOWNTOWN EARLINGTON TO 4200 IISLEY ROAD...WHICH IS ALSO HWY 112...DITCHES WERE FLOODED OVER. EARLINGTON LAKE WAS RISING STEADILY BUT NOT OVER THE

ROADWAY YET.

0942 PM FLASH FLOOD MARION 37.33N 88.08W CRITTENDEN KY TRAINED SPOTTER 04/03/2008

SOME FAMILIES BEING EVACUATED DUE TO HIGH WATER.

0943 PM FLASH FLOOD EVANSVILLE 37.98N 87.54W 04/03/2008 VANDERBURGH IN TRAINED SPOTTER

> FLOODED STREETS IN ANGLE MOUNDS SUBDIVISION. 1.75 INCHES OF RAIN IN PAST 3 HOURS.

0958 PM FLASH FLOOD MARION 37.33N 88.08W CRITTENDEN KY TRAINED SPOTTER 04/03/2008

THERE IS ABOUT A FOOT OF WATER ON THE ROAD ABOUT 3 MILES

OUT OF MARION ON 60 WEST.

0958 PM FLASH FLOOD SALEM 37.27N 88.24W LIVINGSTON KY TRAINED SPOTTER 04/03/2008

> REPORTS OF THREE FEET OF WATER AROUND ONE HOUSE AND ALSO WATER ENTERING TWO OTHER HOUSES.

FLASH FLOOD OWENSBORO
DAVIESS 1107 PM 37.76N 87.12W 04/03/2008 KY TRAINED SPOTTER

> INTENSE RAIN REPORTED. ROADS SEVERLY FLOODED THROUGHOUT THE COMMUNITY.

FLASH FLOOD MADISONVILLE 37.34N 87.51W HOPKINS KY TRAINED SPOTTER 1111 PM 04/03/2008

MADISONVILLE COUNTRY CLUB FLOODED.

1211 AM FLASH FLOOD BEECH GROVE 37.62N 87.38W 04/04/2008 MCLEAN KY TRAINED SPOTTER

> 5 TO 6 INCHES OF WATER OVER HIGHWAYS 136 AND 56. 6 INCHES OF WATER OVER HIGHWAY 140. RAIN ACCUMULATION FOR PAST 24 HOURS IS 3.20 INCHES.

HEAVY RAIN OWENSBORO 1220 AM 37.76N 87.12W DAVIESS 04/04/2008 M3.50 INCH KY TRAINED SPOTTER

24 HOUR RAINFALL ACCUMULATION FOR SECTIONS OF THE

COMMUNITY.

MADISONVILLE 37.34N 87.51W HOPKINS KY TRAINED SPOTTER FLOOD 1250 AM 04/04/2008

> 1.5 FEET OF WATER OVER PORTIONS OF MAIN STREET WITH ONE CAR STRANDED. 2 FEET OF WATER OVER PORTIONS OF MCLEOD LANE.

0102 AM HEAVY RAIN WEST PADUCAH 04/04/2008 M3.75 INCH MCCRACKEN 37.08N 88.74W KY NWS EMPLOYEE

> 24-HOUR RAINFALL ACCUMULATION REPORTED AT THE NATIONAL WEATHER SERVICE OFFICE.

0105 AM FLOOD ADVANCE 37.10N 89.91W STODDARD MO EMERGENCY MNGR 04/04/2008

	LANE OF HWY C IN	ODED AT INTERSECTION THE COMMUNITY CLOS	ED.	
0220 AM 04/04/2008	FLOOD	MOUNT VERNON POSEY		37.94N 87.90W LAW ENFORCEMENT
	ABOUT ONE DOZEN	ROADS CLOSED THROUG	HOUT	THE COUNTY DUE TO
0239 AM 04/04/2008			IN	37.88N 87.05W LAW ENFORCEMENT
	ROADS CLOSED COU AND STATE ROUTE	HORTLY AFTER 10 PM NTYWIDE. HIGHWAYS 7 66 CLOSED. STATE RC CONDARY COUNTY ROAD	0 BET UTE 5	WEEN NEWTONVILLE 45 CLOSED NORTH
0257 AM 04/04/2008	FLASH FLOOD	DONIPHAN RIPLEY	MO	36.62N 90.82W LAW ENFORCEMENT
	CLOSED FOR A SHO	ERAL SECONDARY ROAD RT PERIOD OF TIME D IDE AND THE FLASH F	UE TO	HIGH WATER. THIS
0354 AM 04/04/2008		MADISONVILLE HOPKINS		37.34N 87.51W EMERGENCY MNGR
	INDIVIDUALS EVAC CHATEAU MOBILE H CLOSEDLAW ENF	ATED FROM HOMES ALC UATED FROM MOBILE H OME PARK. 1 MILE SE ORCEMENT SAID IT LC BEECH GROVE MCLEAN	OMES CTION OKED	LOCATED IN THE OF HIGHWAY 41
0640 AM	EXPERIENCED FLAS WATER LEVELS HAS DEBRIS REMAINS A HEAVY RAIN		THIS CONSID	MORNINGBUT ERABLE AMOUNT OF 37.11N 87.88W
04/04/2008	M5.75 INCH	CALDWELL	KY	TRAINED SPOTTER
0654 AM 04/04/2008 0715 AM 04/04/2008	24-HOUR RAINFALL HEAVY RAIN M3.60 INCH FLASH FLOOD	ACCUMULATION. CENTRAL CITY MUHLENBERG 3 W PADUCAH MCCRACKEN		37.30N 87.13W TRAINED SPOTTER 37.07N 88.69W TRAINED SPOTTER
0725 AM 04/04/2008		OVER OLD CAIRO RD MORTONS GAP HOPKINS		XON RD. 37.24N 87.47W TRAINED SPOTTER
	WATER. HWY 813 A	YRILE PKWY ONRAMP A T MORTONS GAP 1 INC		
0840 AM 04/04/2008	TOWN. FLASH FLOOD	GALATIA SALINE	IL	37.84N 88.61W TRAINED SPOTTER
	TOTAL RAINFALL S	INCE EARLY THURSDAY	MORN	ING IS 3.30

TOTAL RAINFALL WAS 3.10 INCHES NEAR MOUNT VERNON...MORE EXACT LOCATION IS 3 MILES WEST OF ST. PHILLIPS AND 4

0840 AM FLASH FLOOD MOUNT VERNON 37.94N 87.90W 04/04/2008 POSEY IN TRAINED SPOTTER

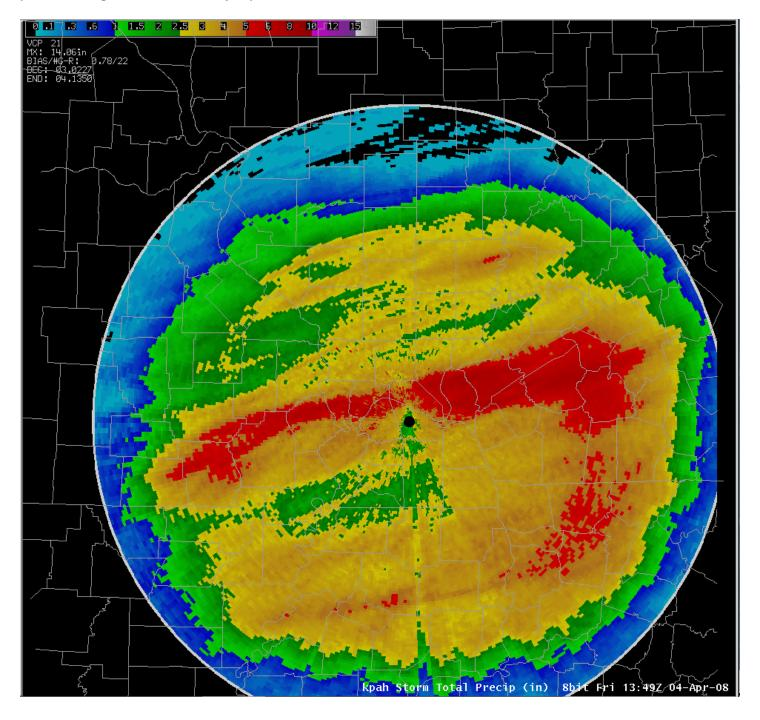
MILES SOUTH OF BLAIRSVILLE IN POSEY COUNTY. FLASH FLOODING NOTED IN LOW LYING AREAS BUT HAS RECEDED AT THIS TIME IN MOST AREAS.

0937 AM 04/04/2008 FLOOD

HOPKINSVILLE CHRISTIAN 36.85N 87.49W
KY TRAINED SPOTTER

THE NORTH FORK OF THE LITTLE RIVER OFF OF US 68 HAS RISEN ENOUGH SO WATER HAS COVERED THE LITTLE RIVER CHURCH ROAD AND IT IS CLOSED AT THIS TIME. 2.50 INCHES OF RAIN FELL JUST NORTH OF I-24 IN CHRISTIAN COUNTY.


Finally, here is a view of the storm total precipitation estimates by the Paducah Doppler radar for the 36-hour period ending at 9 am CDT Friday, April 4, 2008.



Pictures below from Big Bay IL







Hail falling in Jackson MO by Denny Stortz

