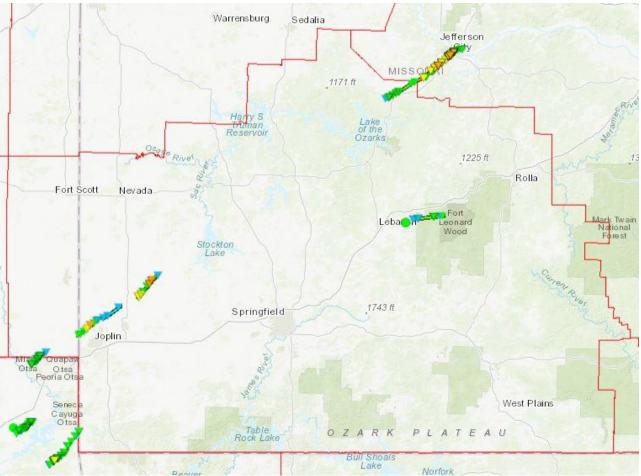


# Preliminary Tornado Damage Survey



22 May 2019











# Preliminary Tornado Damage Survey



22 May 2019

## Status as of: 5/24/2019 7:00 PM

- 6 tornadoes confirmed so far. Surveys are on-going
- Information contained here is preliminary.
- Thanks to all emergency responders for their help in completing our surveys.
- Link to kmz file: <a href="https://www.weather.gov/source/sgf/DamageKML/2019/May/May22/TORSum.kmz">https://www.weather.gov/source/sgf/DamageKML/2019/May/May22/TORSum.kmz</a>
- Link to this file: <a href="https://www.weather.gov/media/sgf/pdf/NWS\_SGF\_Tornadoes\_05222019.pdf">https://www.weather.gov/media/sgf/pdf/NWS\_SGF\_Tornadoes\_05222019.pdf</a>
- Our contact information:
- Springfield-Branson Regional Airport 5805 West Highway EE Springfield, MO 65802-8430 Business: 417-863-8028 Recording: 417-869-4491
- Email: contact.sgf@noaa.gov



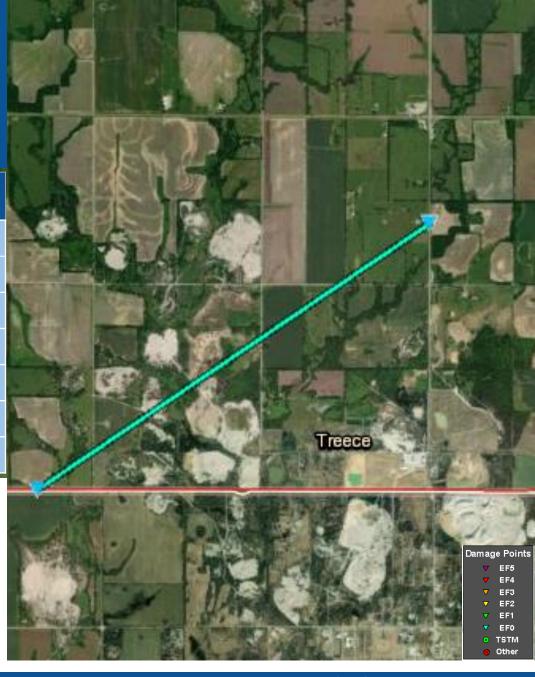




#### Treece – Cherokee Co. KS

Date	05/22/2019
Time (Local)	7:34 PM CDT
EF Rating	EF-0
Est. Peak Winds	75 MPH
Path Length	3 miles
Max Width	0.25 miles
Injuries/Deaths	0/0

**Summary** -- Several trees snapped and uprooted. Path began in Oklahoma and was picked up where it crossed the state line from Oklahoma into Kansas...Tornado lifted a few minutes later near Highway 69.









#### **Golden City – Jasper/Barton Co MO**

05/22/2019

00/22/2010
8:51 PM CDT
EF-3
142 MPH

Path Length 12 miles

Max Width 0.5 miles

Injuries/Deaths 1/3

**Summary** -- Mobile homes damaged and destroyed....numerous home with roof damage and several with damage to outside walls. In addition...several power poles were snapped and numerous trees had trunks snapped. Tornado was on the ground for 22 minutes.





Date





#### **Carl Junction – Jasper Co MO**

 Date
 5/22/2019

 Time (Local)
 8:05 PM CDT

 EF Rating
 EF-3

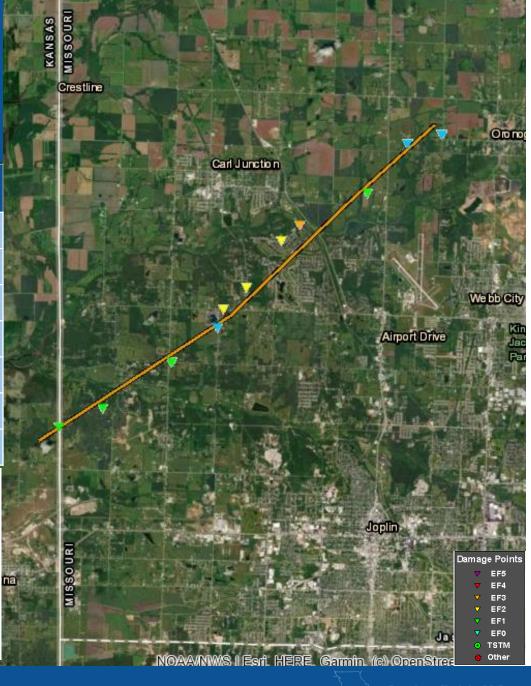
Est. Peak Winds 140 MPH

Path Length 9 miles

Max Width 0.25 miles

Injuries/Deaths 0/0

**Summary** -- Numerous homes with roof damage and several with damage to the exterior walls...several power poles snapped or leaning...numerous trees snapped. Tornado was on the ground for about 14 minutes.





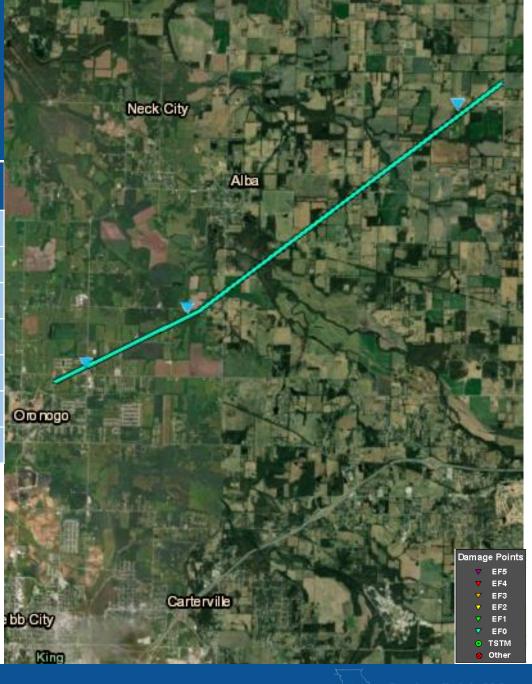




#### Oronogo - Jasper Co MO

Date	5/22/2019
Time (Local)	8:27 PM CDT
EF Rating	EF-0
Est. Peak Winds	81 MPH
Path Length	8 miles
Max Width	200 yds
Injuries/Deaths	0/0

**Summary** -- Numerous trees damaged or destroyed from large branches to softwood trunks snapped. Tornado was on the ground for about 8 minutes.



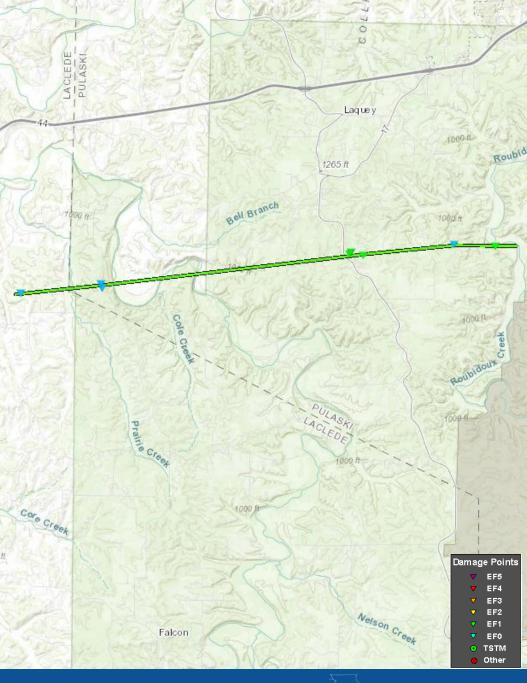




### S Laquey - Laclede/Pulaski County

Date	05/23/2019
Time (Local)	01:49 AM CDT
EF Rating	EF-1
Est. Peak Winds	93 MPH
Path Length	11.09 miles
Max Width	440 yds
Injuries/Deaths	0/0

**Summary** – Numerous tree damage and mobile homes overturned.









### **Eldon Tornado – Miller County**

Date	05/22/2019
Time (Local)	10:56 PM
EF Rating	EF-1
Est. Peak Winds	104 MPH
Path Length	13 miles (Then extends into Cole County
Max Width	880 yds
Injuries/Deaths	1/0

Tornado began southwest of Eldon and went through Eldon and to the northeast, eventually crossing into Cole county. Trees uprooted, some homes had partial roofs off







TSTM