



Strategic Implementation Plan (SIP) for a Community-based Unified Forecast System

# NGGPS Global Model Suites Planned for NCEP/EMC Operations

## Presented by

Vijay Tallapragada, NCEP/EMC

Presented at SIP Coordination Meeting August 2, 2018; College Park, MD



NGGPS Global Model Suites Project Milestone Accomplishments



• SIP/EIP project accomplishments towards development of Unified Forecast System to date:

### • FV3-Global Deterministic Forecast System (FV3-GFS)

- o FV3GFS Beta implementation is converted into full transition to operations
- o FV3GFS V1.0 (GFS V15) is on target for implementation in Q2FY19 (January, 2019),
- FV3GFS V1.0 Public Release made in March 2018
- Advanced version of FV3GFS V2.0 (GFSV16) is targeted for Q2FY20

### FV3-Global Data Assimilation System (FV3-GDAS)

- FV3-GFS is assimilating new satellite datasets (GOES-16, NOAA-20)
- Preparing FV3-GDAS to accommodate increased vertical resolution and higher model top for Q2FY20 (FV3GFS V2.0) implementation



NGGPS Global Model Suites **Project Milestone Accomplishments** 



- **SIP/EIP** project accomplishments to date:
  - FV3-Global Sub-Seasonal Ensemble Forecast System (FV3-GEFS/GEFS V12))
    - Finalizing FV3-GEFS Reanalysis and Reforecast Configurations
    - FV3GEFS Reforecasts and operational implementation in Q2FY20 will include extension to weeks 3&4 using 2-Tier SST approach and stochastic physics
    - Global Wave Ensembles will be absorbed by GEFS in operations.
    - NGAC chemistry component will be integrated into GEFS Control Member

### FV3-Seasonal Forecast System (FV3-SFS)

- Benchmarked UGCS GSM+MOM5+CICE5 for sub-seasonal forecast evaluation
- Benchmarked UGCS GSM+MOM5+CICE5 for sub-seasonal forecast evaluation
- Developing FV3+MOM6+CICE5 coupled system using NEMS/NUOPC mediator.
- Developed unified data assimilation for marine components including ocean, ice and waves using Marine JEDI
- FV3-SFS Project is merged with S2S Coupled Model Development Project with initial target implementation for FV3-GEFS V2.0 (GEFS V13) 3





FV3GFS V1.0 is being configured to replace spectral model (NEMS GSM) in operations in Q2FY19

**Configuration:** 

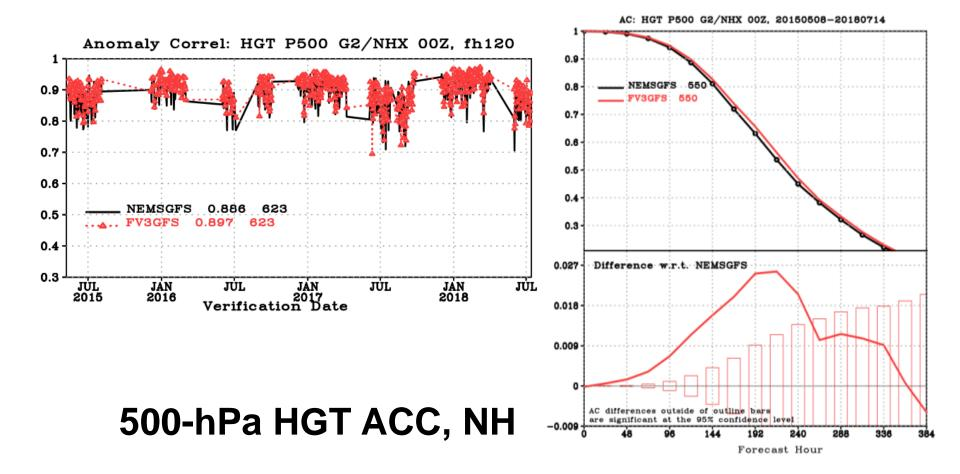
- •FV3GFS C768 (~13km deterministic);
- •FV3GDAS C384 (~25km, 80 member ensemble);
- •64 layer, top at 0.2 hPa;
- •GFDL Microphysics + Rest of GFS Physics
- •Uniform resolution for all 16 days

#### Schedule:

- •3/7/18: code freeze of FV3GFS-V1 (GFS V15.0)
- •3/30/18: Public release of FV3GFS-V1 code
- •4/1 1/25/19: real-time EMC parallels
- •5/25 9/10/18: retrospectives and case studies (May 2015 – September 2018; three summers and three winters)
- •9/24/2018: Field evaluation due
- •9/27/2018: OD Brief, code hand-off to NCO
- •12/20/2018-1/20/2019: NCO 30-day IT Test
- •1/24/2019: Implementation

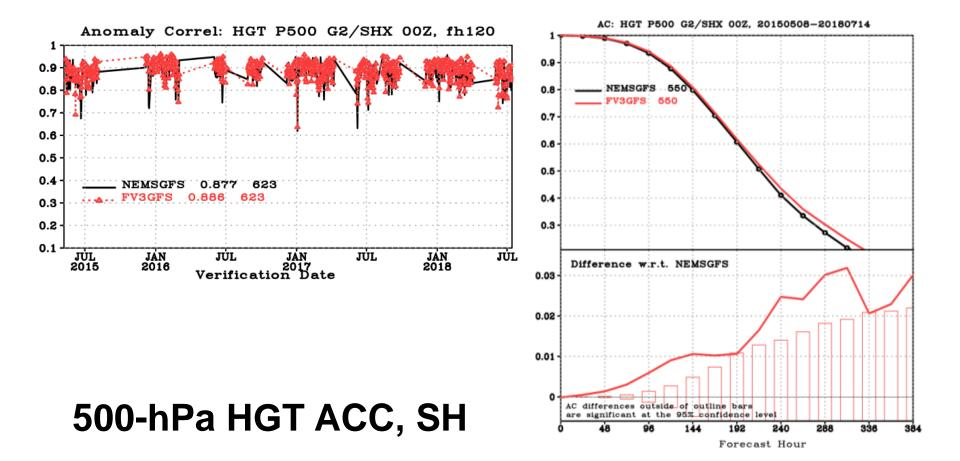






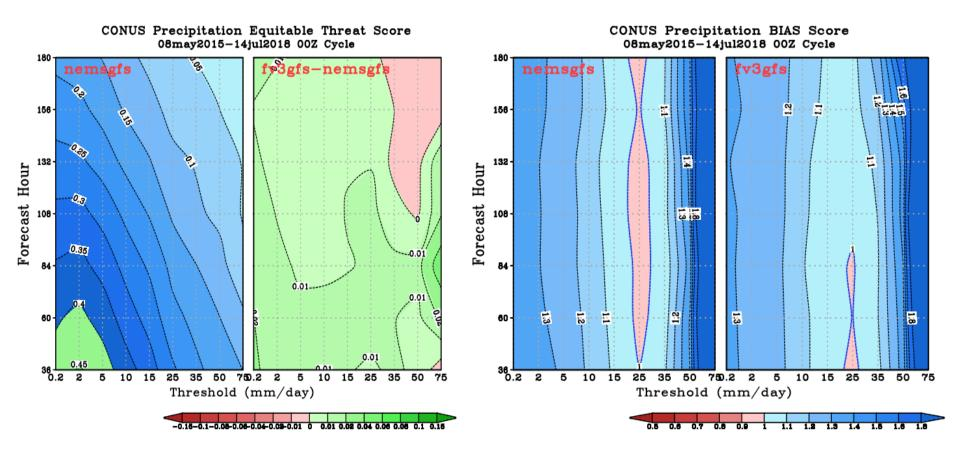










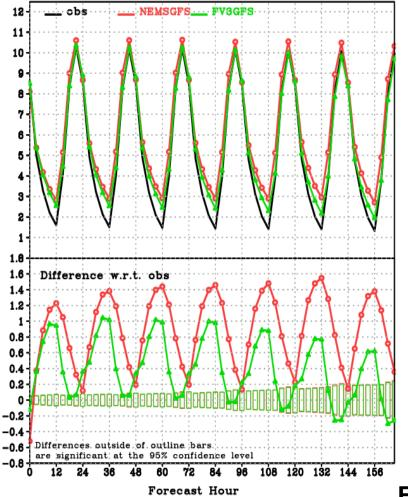


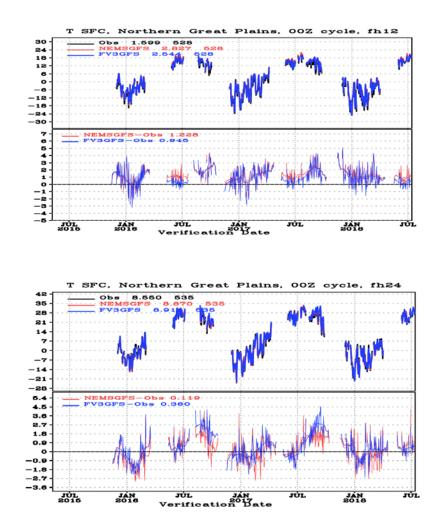
**CONUS PRECIP ETS and BIAS Scores** 





T SFC, Northern Great Plains, OOZ Cycle, 20150508-20180714 Mean





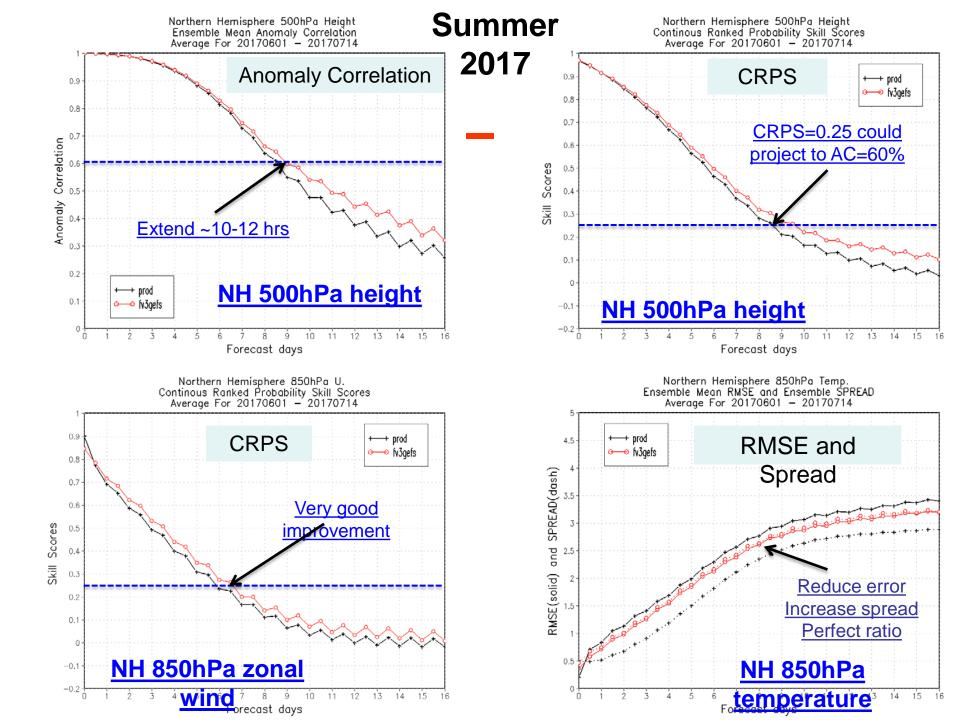
FIT2OBS, 2-m Temp, Northern Great Plains

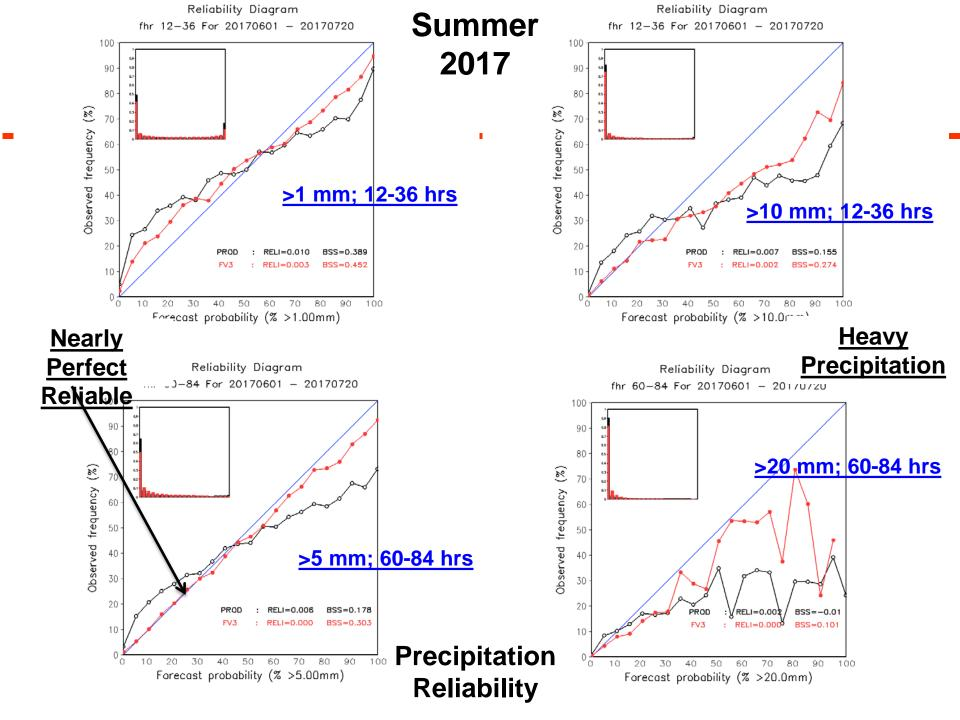


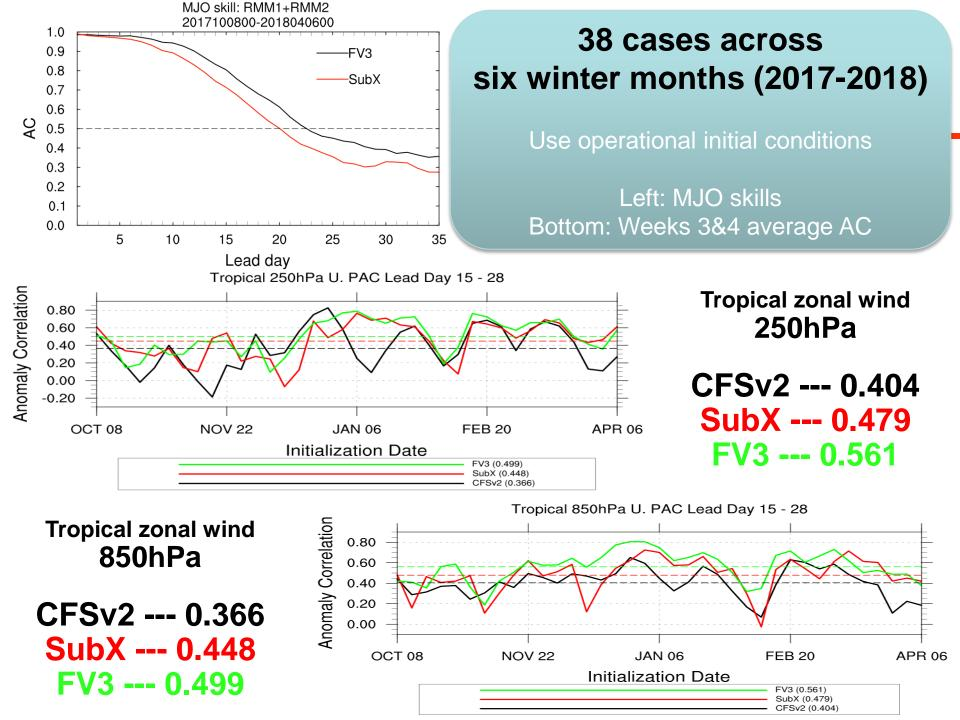




- FV3-GEFS v12 is scheduled for implementation in Q2FY20
- Resolution C384 (~25km)
- Lead time 35 days
- Ensemble members 20 perturbed + 1 control
- Period: June 1 2017 July 20 2017 (50 cases)
- Model and initial perturbations
  - Latest FV3GFS version with full cycle DA
  - GFS physics with GFDL MP
  - NSST assimilate diurnal variation
  - EnKF f06 for ensemble initial perturbation
- Sciences
  - Three stochastic schemes (SKEB, SPPT and SHUM)
  - 2-tier SST
  - New SA convective parameterization scheme











- SIP project issues:
  - FV3-Global Deterministic Forecast System (FV3-GFS)\*
    - Changing annual upgrade cycles to biennial period\*
    - COMPUTATIONAL RESOURCES FOR Q2FY20 IMPLEMENTATION\*
    - Advanced physics development and testing at risk\*
    - Delayed development and readiness for CCPP\*, CROW, and MET+

### • FV3-Global Data Assimilation System (FV3-GDAS)\*

- Increased vertical resolution and higher model top requires finalizing advance model configuration
- Delayed development and readiness for JEDI\*
- COMPUTATIONAL RESOURCES FOR Q2FY20 IMPLEMENTATION\*

### \*FV3GFS V2.0 Implementation Schedule is delayed to FY21



NGGPS Global Model Suites Project Issues



• SIP project issues:

### • FV3-Global Ensemble Forecast System (FV3-GEFS)\*

- Physics mods for sub-seasonal forecast extensions
- Extremely slow progress on FV3 based coupled system development\*

### FV3-Seasonal Forecast System (FV3-SFS)

- Extremely slow progress on FV3 based coupled system development
- Need accelerated development of Marine JEDI
- o Aerosol model development and data assimilation at risk
- o Lack of adequate resources

\*Coupled system for Sub-Seasonal Predictions delayed, will target to GEFS V13<sup>4</sup>



### • General Team Coordination:

- Multiple meetings each week within EMC and with core partners
- Weekly FV3GFS and FV3DA technical meetings
- Bi-weekly Advanced Physics and Dynamics meetings
- Regular interactions with GFDL, NASA/GMAO, ESRL GSD/PSD, DTC GMTB and CGD
- Regular review of global modeling projects and coordination among various projects
- Content and Project management through Vlab Redmine and Wiki/Forums

### • Dependencies

- Deliverables from almost all SIP WG and EIP Projects
- JEDI, CCPP, CROW, MET+, Infrastructure, Software Architecture, code management and governance
- Documentation and training



# Connection to CAM from Global Model Suite



- Unification of NAM/RAP/SREF with GFS/GEFS
  - Current operational NAM and RAP (parent domains) have similar resolution as that of GFS, and GEFS is approaching the resolution of SREF
  - Coordination with CAM WG in determining the needs for CAM-scale initializations using GFS and GEFS
  - GFS continues providing initial and boundary conditions for various downstream applications including Hurricane Models
  - Global model with high-resolution nest(s) over CONUS and other areas of interest is a
    possibility within the UFS framework
  - Development of moving nests within the global model is planned for Hurricane Analysis and Forecast System (HAFS) under Hurricane Supplemental, active coordination with Dynamics and Nesting WG.

### • Other priorities for global-meso unification

- Common repositories for development of FV3 Stand-alone Regional Model within the FV3GFS framework
- Physics unification is planned using high-resolution RAP/HRRR physics as an option for Advanced Physics configuration considered for FV3GFS V2.0
- JEDI to provide DA capabilities for all applications including CAM and CAM ensembles
- MET+ to cater to verification needs for all applications
- T&E of Global Model Suites need to take into account CAM dependencies

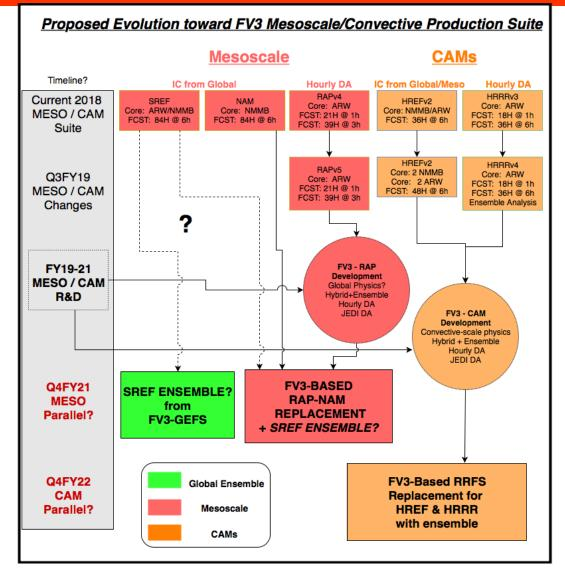


# Unification of Mesoscale/ CAM Production Suite



How does this plan fit into planned Global Model Suite upgrades?

Need a common strategy for coordinated development of FV3CAM and Global Model Suites.







# Update on Coupled model development for S2S Scales

### Arun Chawla Chief, Coupling and Dynamics Group NWS/NCEP/EMC

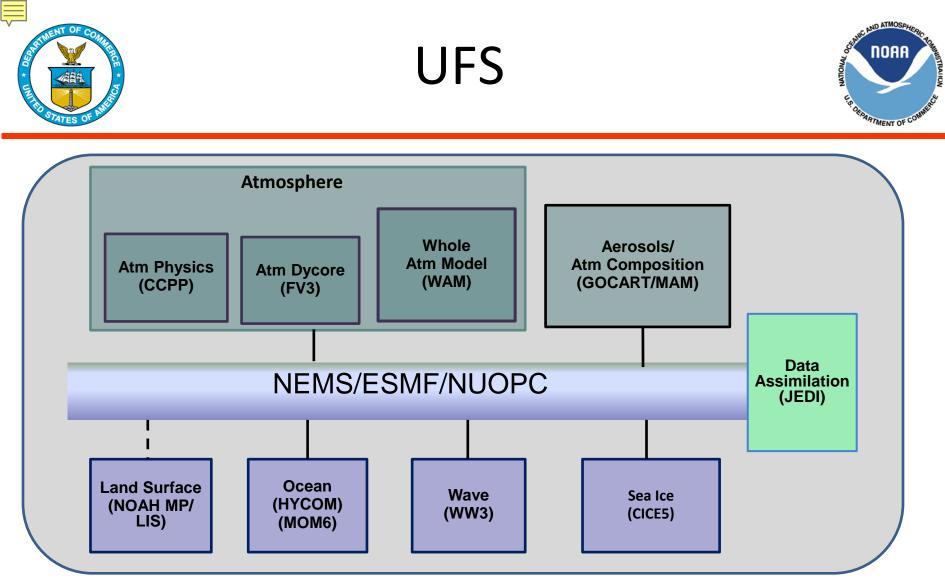
SIP Aug 1 – 3 2018



# Contributors



- NCEP
  - Jun Wang, Bin Li, Jessica Meixner, Jiande Wang, Samuel Trahan, Xingren Wu, Denise Worthen, Hyun Chul Lee, Partha Bhatacharjee, Shrinivas Moorthi, Suranjana Saha, Patrick Tripp, Andre Vander Westhuysen, Ali Abdolali, Avichal Mehra, Robert Grumbine, Yuejian Zhu, Xiaqiong Zhou, Mark Iredell, Li Pan, Jeff McQueen, Yan Xue, Arun Kumar, David Dewitt, Arun Chawla, Vijay Tallapragada
- NOS
  - Saeed Moghimi, Ed Myers
- ESRL
  - Shan Sun, Rainer Bleck, Benjamin W. Green, Ning Wang, Georg Grell
- NESII
  - Tony Craig, Fei Liu, Cecelia DeLuca, Robert Oehmke, Gerhard Theurich
- GFDL
  - Rusty Benson, Brandon Reichl, Stephen M. Griffies, Robert Hallberg, Alistair Adcroft
- UCAR/NCAR
  - Mariana Vertenstein, Rocky Dunlap, Dave Bailey



- UFS consists of fully coupled components representing different parts of the Earth system (solid lines represent functioning connections that have been made to the NEMS mediator)
- All components are based on <u>community codes</u> with authoritative repositories
- NEMS infrastructure allows flexibility to connect instantiations of the repositories together to create 20 a coupled model.



# NEMS Infrastructure




- NEMS infrastructure consists of
  - NUOPC caps for each component (connects the components to the overall infrastructure)
  - ESMF libraries
  - NEMS mediator for exchanging fluxes
  - Overall driver
- The following components have tested NUOPC caps [Note: Development of these caps will be an ongoing process as we identify new fields to exchange across components]
  - FV3GFS
  - **WW3**
  - MOM6
  - CICE5
  - GOCART
  - HYCOM
  - ADCIRC
- The functionality of the NEMS mediator has been tested with multiple coupled apps
- Parallel effort is on going to develop the CMEPS community mediator
- A nightly regression test package runs to ensure that new developments do not break existing capability





- The coupled applications repositories use an "umbrella repository" which point to authoritative repos for the components
- Application repos allow for concurrent developments
- Examples
  - FV3\_MOM6\_CICE5
  - FV3\_WW3
  - FV3\_CHEM
- Code managers for components, specific apps and overall NEMS infrastructure
- Regression tests are conducted nightly (any application compset can be added to regression test suite)





#### Each of these is a working coupled system being actively tested

Application	Code Manager	Description	Target operational System
NEMSFV3GFS	Jun Wang	Weather app that connects physics driver with FV3 dycore	GFS GEFS SFS
FV3-WW3	Jessica Meixner	Wave atmospheric stresses	GFS GEFS
FV3-MOM6-CICE5	Bin Li	Prototype coupled system for S2S scales	GEFS SFS
FV3-MOM6-CICE5- WW3	Jessica Meixner	S2S system + wave - ocean langmuir mixing	GEFS SFS
FV3-CHEM	Li Pan	Atmosphere - aerosol interactions	GEFS SFS
ADCIRC - WW3	Andre VanderWesthuysen	Wave - surge interactions	COASTAL ACT (for now)
HYCOM-CICE5	Denise Worthen	ocean - ice interactions at weather scales	RTOFS



# S2S Development Schedule




	FY18				FY19				FY20			FY21				
Q1	Q2	Q3	Q4	Q1	Q2	Q3	Q4	Q1	Q2	Q3	Q4	Q1	Q2	Q3	Q4	
Develo MOM6	opment of 6 - CICE5	f Couple 5 - WW3	d FV3 - model													
			v12 con	upled sys figuration DA is rea	[Foreca											
		(Aero: FV3G	ling GOC sol) [ Sut GFS - GO eing read	oject to CART												
			Ad	d NOAH-	MP											
					Enhance Atmospheric and Marine Perturbation techniques to improve skill											
					Explore alternative physics options and test balance across air - sea interface											
Develo	opment of	DA cap	ability for ↓	r MOM6,	CICE5, \	NW3, LA	ND, AEF	ROSOL								
			Tod	ay	Reanalysis & Reforecast & Evaluation & Validation											
														T2	20	

Test Plan for S2S Development

- A good Test plan needs the following
  - to be thorough enough to include multiple important cases (so as to remove the element of chance in getting the right answer)
  - $\circ$   $\,$  Be short enough that we can test multiple things
- The following is a tentative test plan EMC has developed for S2S deterministic component development
  - Initialize model forecast runs from the 1st and 15th of each month
  - $\circ$   $\,$  Repeat for all months from 2012 to 2018  $\,$
  - This covers important El-Nino / La-Nina years as well as years of very low Arctic ice
  - In the absence of a DA system the components will be initialized by operational initial conditions [GDAS for atmosphere, NCODA for ocean and ice, restart files for WW3]
  - Skill metrics will be computed with CPC's S2S validation system + additional metrics

NOAA





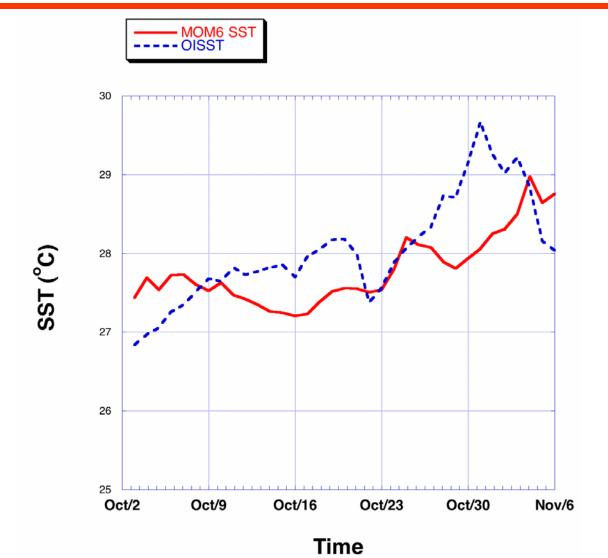
- 1) Air-sea fluxes are computed in FV3 if sea ice fraction is 0.
- 2) Air-sea fluxes are computed in the mediator if sea ice fraction >0.
- 3) Regridding from FV3 to MOM6 is done without using FV3's land-sea mask.
- 4) SST from MOM6 is used in FV3.
- 5) Sea ice fields from CICE5 are used in FV3.
- Length of run: 35 days (from 00:00 UTC 03 Oct 2016 to 00:00 UTC 07 Nov 2016).
- 7) Grids : FV3 C96 ; MOM6 ¼ deg ; CICE5 ¼ deg



### Comparisons with OI SST

Equatorial Indian Ocean (50°E,0°N)



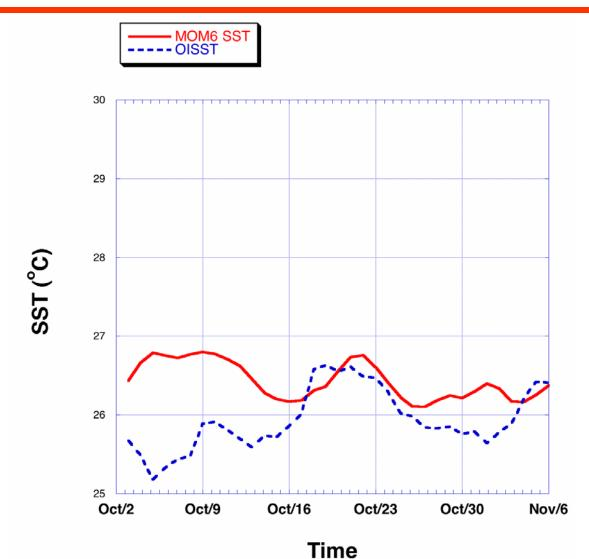




### Comparisons with OI SST

#### Equatorial Atlantic Ocean (20°W,0°N)





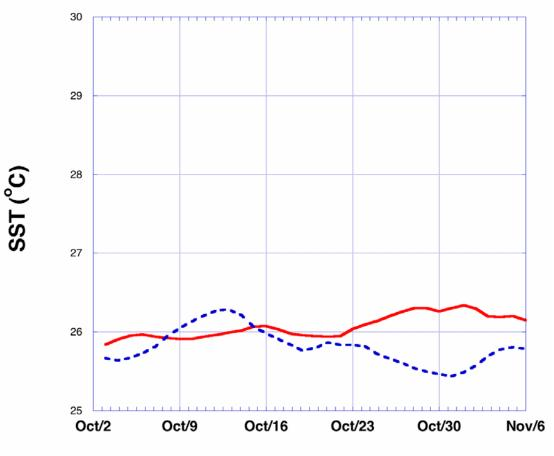


### Comparisons with OI SST

#### NINO3.4 (170°W-120°W,5°S-5°N)





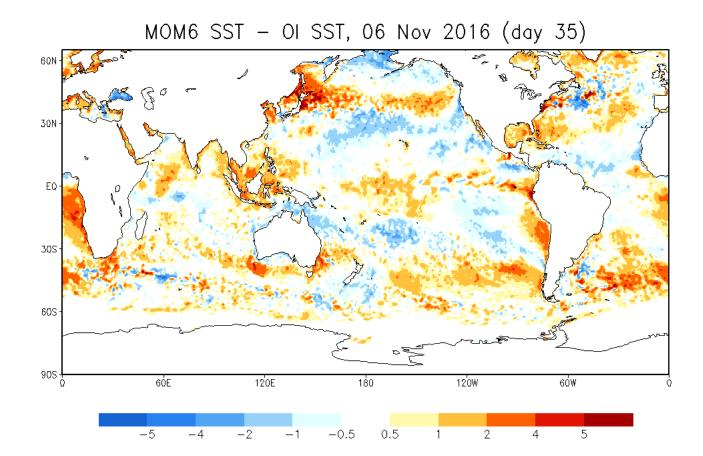


Time









GrADS: COLA/IGES



# FV3-MOM6-CICE5-WW3



### <u>Grids</u>

- FV3
  - C96 (~100km)
- MOM6 & CICE5
  - ¾ degree tripolar
- WW3
  - ½ degree regular lat/lon

### Initial Conditions

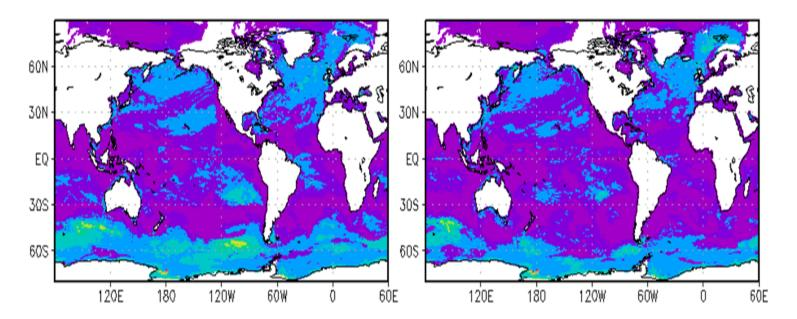
- FV3, MOM6 & CICE5
  - Same as FV3-MOM6-CICE5 tag 1.0.3
- WW3
  - From rest





### Coupled

### Uncoupled



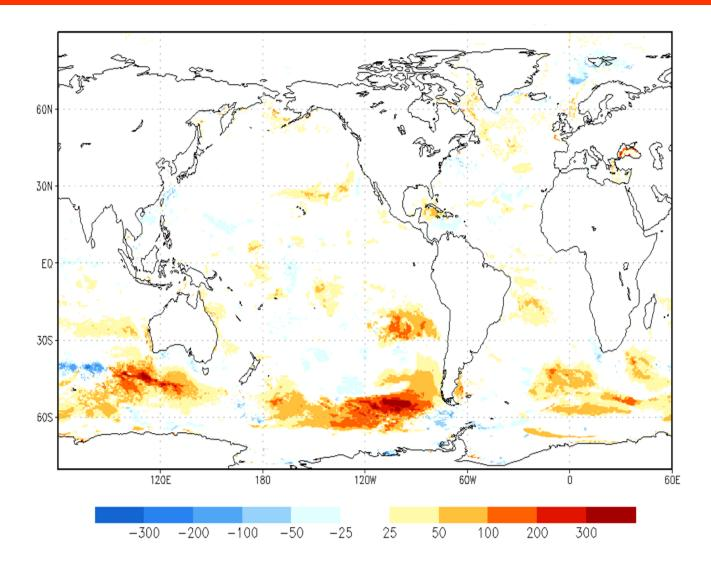
### Mixed Layer Depth [m]





### Mixed Layer Depth Difference [m]



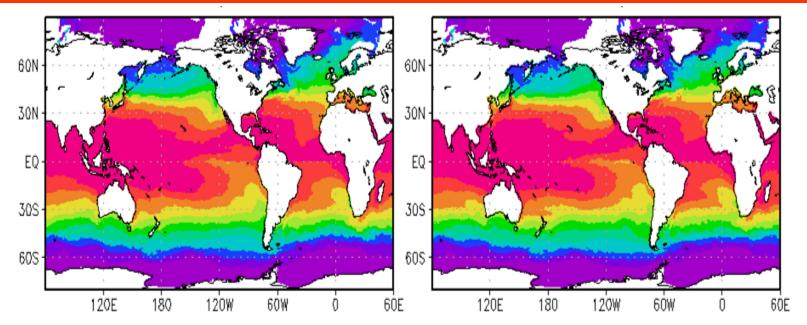




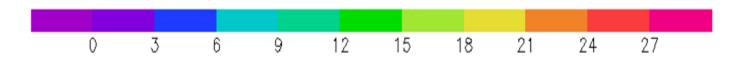


### Coupled





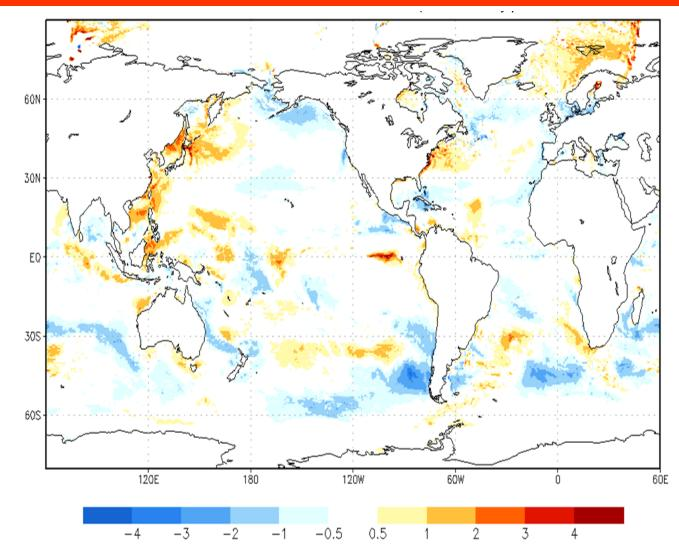
### Sea Surface Temperature [deg C]





### SST Difference [deg C]



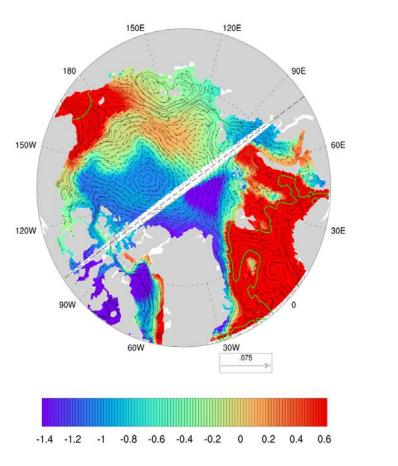


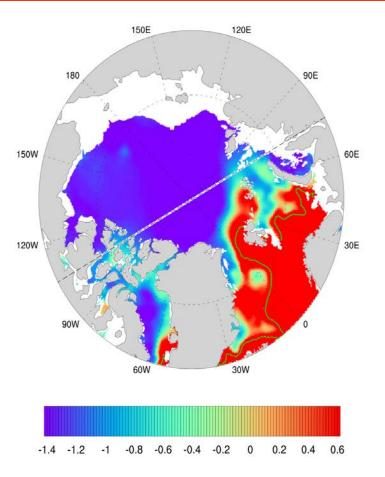




#### MOM6 Initial conditions derived from CFSRv2





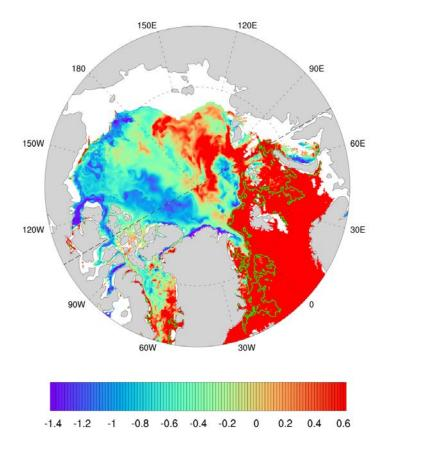


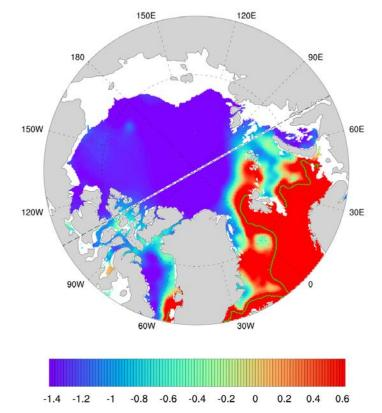
At 100m, MOM6 initialized from CFSRv2 exhibits both artifacts from the tripolar grid (seam) and an unrealistically strong inflow at Bering Strait. The Eurasian shelves and Bering Strait are too deep. There is a weak Atlantic inflow signal with primarily recirculation at Fram Strait, as indicated by the 1.8 °C contour line shown in green.





#### GRTOFS





At 100m, GRTOFS shows a stronger temperature signal for the Atlantic inflow along the Barents Sea and Eurasian shelves. No tripole seam anomalies are present.





# Work towards fractional mask at GSD

# Shan Sun, Ben Green, Rainer Bleck, Ning Wang 29 July 2018



# Steps needed to use fractional land mask



**Finished uncoupled FV3** (code is committed to repository branch "NEMSfv3gfs\_GSD\_fractional\_landmask")

- 1. Modify uncoupled FV3 code to allow for composites of surface variables over water (ocean and lake are treated the same way now, "wet"), land, and ice
- 2. Separate ice (not static) from land/water mask (static): make use of existing "fice" variable to determine if there is any sea/lake ice
- 3. Three tests with different coastlines in uncoupled FV3 mode
  - 1) backward-compatible test: **passed** regression test when non-fractional land mask is used;
  - changed a single land point on FV3 grid into a mixture of ocean/land/ice type (slide 3);
  - 3) used fractional land mask based on MOM6 bathymetry (slide 4).
- 4. Ocean and lake fraction are added to orography dataset (slide 5).

### Next coupled FV3:

5. Run the same FV3 code with fractional land mask in coupled mode: work closely with EMC team and NESII group

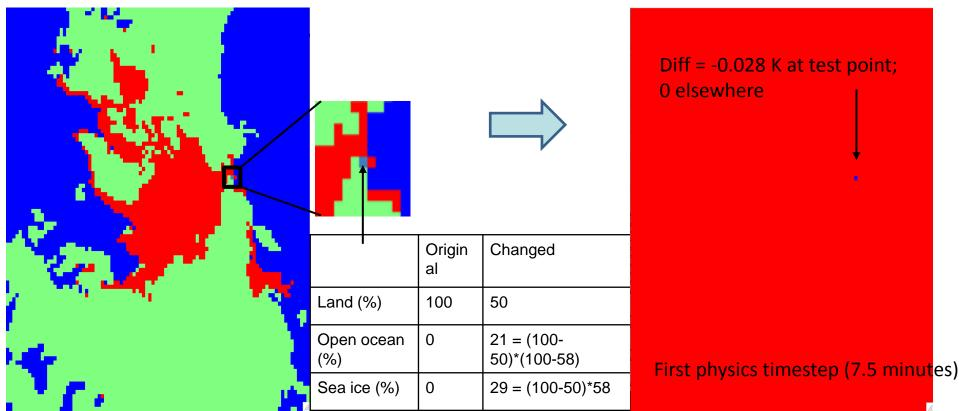


# Test 2 - Changing 1 point: result from older version of code:



- General idea: Pick a single point along Arctic coastline at ice edge, change from nonfractional mask to fractional mask (land + open water + sea ice); rest of globe remains nonfractional
- At the end of first physics call (say, 7.5 minutes), there should only be differences at the test point, as shown on the right below.

slmsk on FV3 tile 3, modified for one fractional test point



TSFC (test – control) at this point on FV3 tile 3



### Test 3 – using fractional land mask from MOM6

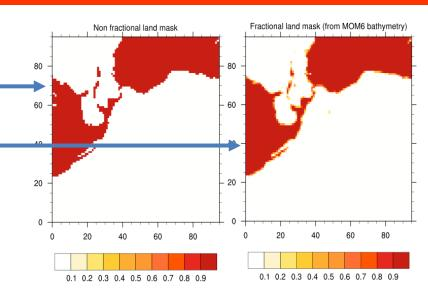


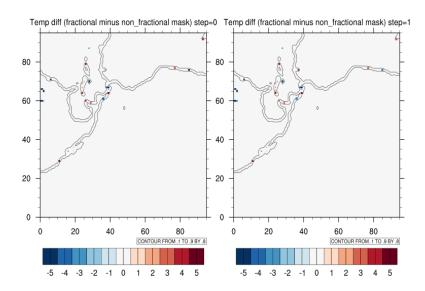
### Two experiments:

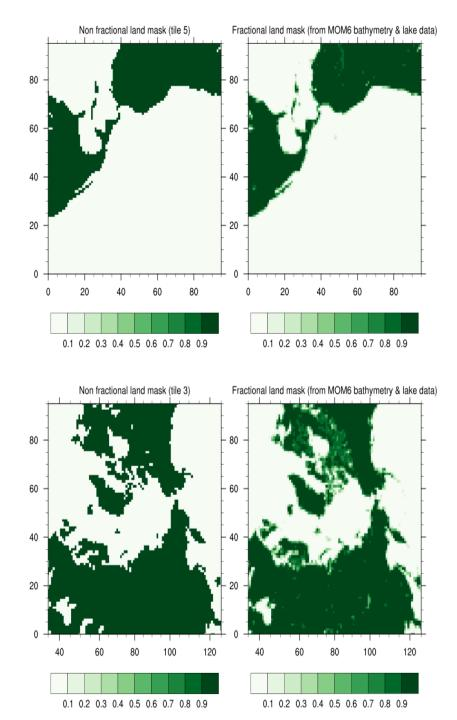
- chgres reads NEMSIO data and creates FV3 ICs using current nonfractional land mask;
- 2. Same as in (1), except using fractional land mask from MOM6.

#### **Results:**

- 1. Two land masks are very similar except along coastline (contour lines of 0.1 and 0.9);
- 2. Surface temperature differs only along coastline, both initially and at step 1.







### 

Lake fraction is included on the FV3 grid (right column). Upper: tile 5; lower: tile 3.

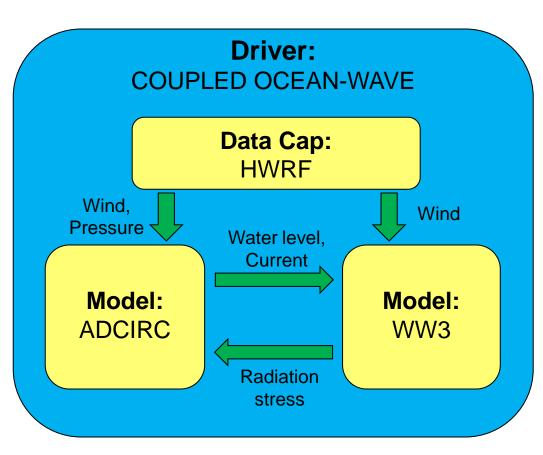
Note the lake dataset has no info on Caspian Sea!



# Wave - Surge Coupling (COASTAL ACT)

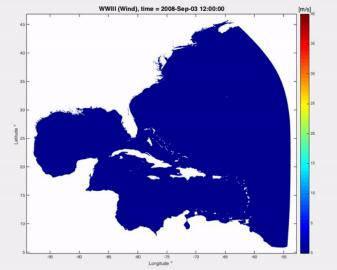


- NOS / EMC Collaboration
- Wave model updated to
  - implicit propagation
  - domain decomposition
- Wave cap updated to handle unstructured grids
- NUOPC cap for ADCIRC (NOS)
- Verified import and export fields between wave and surge models

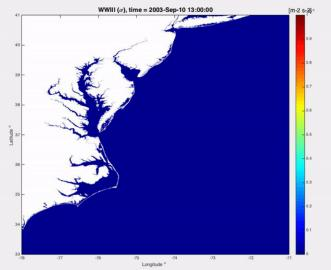




### wind speed

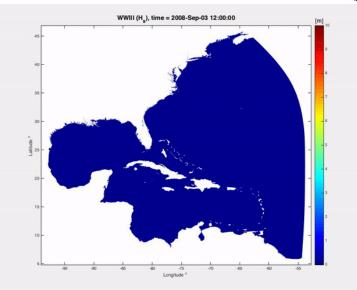


#### radiation stresses

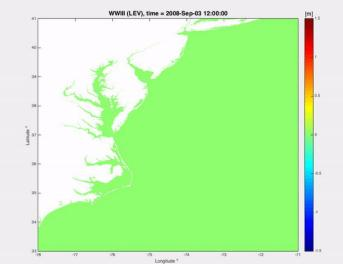


# CLAUCE AND ATMOSPHERIC P

### sig. wave height



total water level





# Moving Forward (Order will depend on availability)



- Finalize the coupled wave atmosphere configuration for GEFS v 12 (it will be one way for this implementation)
- Connect the fractional land sea mask development at ESRL with our coupled system and conduct conservation tests
- Begin benchmark tests for the coupled (FV3-MOM6-CICE5-WW3 model)
- Replace NEMS with CMEPS (when available)
- Update the S2S coupled system with GOCART (when ready)
- Develop the coupled wave atmosphere system for next GFS and GEFS implementations
- Finalize the land model for the coupled S2S system (potentially NOAH-MP)
- Replace the ice model with the ice consortium community model
- Begin tests of coupled S2S model in GEFS configurations for GEFS v13