Transforming NOAA Water Prediction For A Water Prepared Nation



NWS Partners Meeting July 18, 2016 National Water Center Tuscaloosa, AL

Tom Graziano, Ph.D. Director, Office of Water Prediction National Weather Service, NOAA

Outline

- Impetus for Change
- NWC Status and Plans

C

Partnerships

•Summary


Services Overview



TOO LITTLE

TOO MUCH

Impetus for Change Growing Water Challenges



Multiple Threats

- Population growth and economic development are stressing water supplies and increasing vulnerability
- A changing climate is impacting water availability and quality, increasing uncertainty
- An aging water infrastructure is forcing critical, expensive decisions
- Socio-economic risks of floods and droughts are escalating

National Academy of Sciences Report:

Weather Services for the Nation: Becoming Second to None

Findings

Recommendations

fort is p-seated
elerate
as part
rologic
op" duct decision
state-of-
the use on and ble

Integrated Water Resources Science and Services (IWRSS): Partners and Missions

Collaborative Science-Based Solutions to Address Service Needs



Water Information: Collects and disseminates reliable, impartial, and timely information needed to understand the Nation's water resources to minimize loss of life and property from natural disasters



US Army Corps of Engineers Water Management: Strengthens our Nation's security, energizes the economy, and reduces risks from disasters



Water Prediction: Provide weather, water, and climate data, forecasts and warnings for the protection of life and property and enhancement of the national economy.



Response and Mitigation: Supports our citizens and first responders to ensure that as a nation we work together to build, sustain, and improve our capability to prepare for, protect against respond to, recover from and mitigate all hazards

IWRSS Partnership will expand over time













WATER EXTREMES



WATER SECURITY

WATER QUALITY

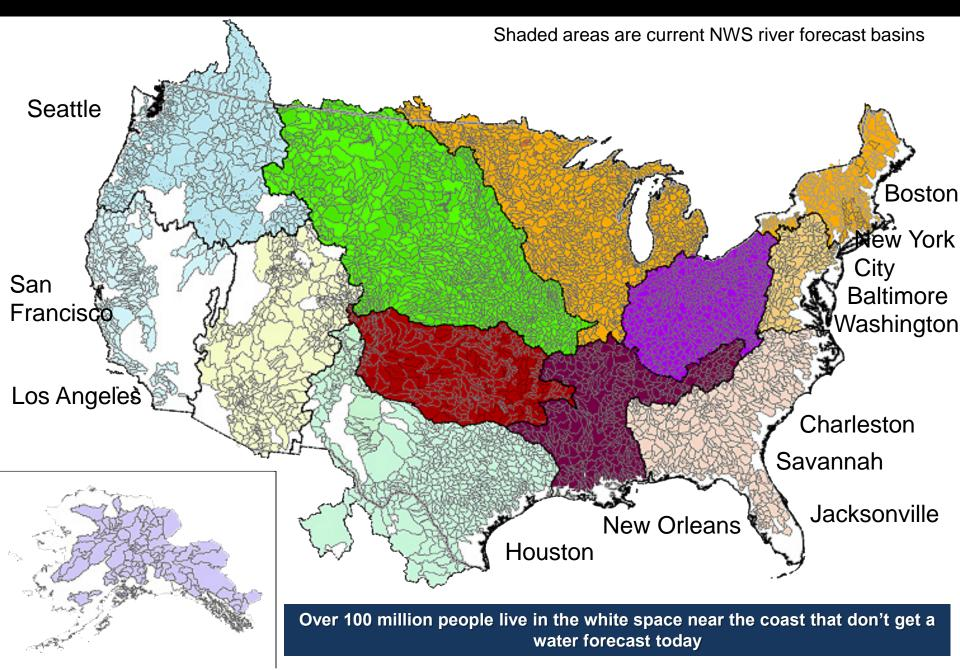


Interrelated Grand Challenges

Grand Challenge examples: Mississippi River Above Memphis, TN



NWS River Forecast Centers



Initial Stakeholder Priorities



Actionable Water Intelligence

High Resolution, Integrated Water Analyses, Predictions and Data

Transform information into intelligence by linking hydrologic, infrastructural, economic, demographic, environmental, and political data ⁹

Regional Water Conversations What did we hear?

- River Forecast Centers (RFCs) valued highly
- Account for anthropogenic processes across all prediction platforms
- Verify and validate
- Provide uncertainty information for forecast guidance on all time scales
- Extend the forecast range of the National Water Model (NWM)
- Provide more high performance computing capacity for the NWM
- Continue the implementation of the Hydrologic Ensemble Forecast Service (HEFS)
- Sustain engagement (End-to-end leveraging social science best practices)
- Improve quantitative precipitation forecasts on all time scales
- More stream gages
- For water resources, impact based decision support includes both event-• driven, high-impact events and routine, high-value decision making

Integrated Water Prediction

Setting the Stage for Transformation

Centralized Water Forecasting Demonstration (2015)	Enhanced Water Prediction Capability (2016)	Integrated Water Prediction (2017 Proposed)
<text><text></text></text>	<text><text></text></text>	<list-item><list-item> Stand up the National Water Center Operations Center Gouple terrestrial freshwater and coastal stuary models for total water predictions in the coastal zone New service delivery model for coastal and inland communities </list-item></list-item>

National Water Center

Initial Operating Capacity: May 26, 2015



A catalyst to transform NOAA's water prediction program



Mission: Nationally Integrated Water Prediction

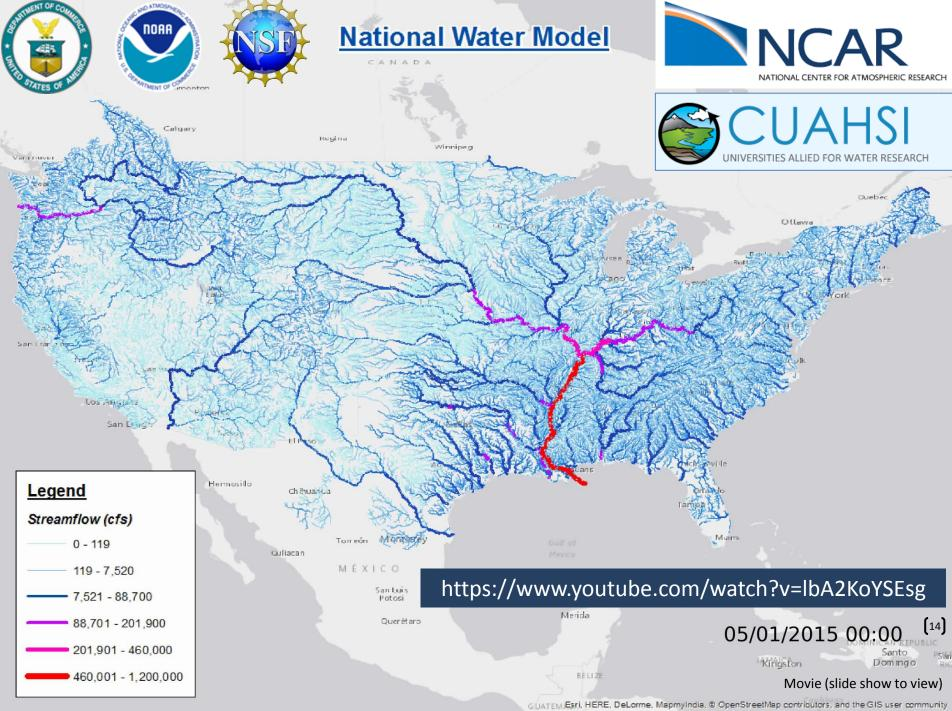
- Earth system modeling and geo-intelligence
- Operations Center for water resources common operating picture
- Decision support services for spectrum of water stakeholders
- Proving ground to accelerate research to operations
- Interagency and Academia Collaboration
- Center of excellence for water resources science and prediction



- Partnership between NWS and the academic community (Interagency Agreement between NSF and NOAA) with two fundamental goals:
 - Provide a Framework for Collaboration
 - Target Emerging Technologies
- Year one included a Summer Institute for 44 graduate students from 19 Universities at the National Water Center, June 1 to July 17, 2015
 - Demonstrated ability to simultaneously model the entire continental United States river network at high spatial resolution, in near real-time for 2.7 million stream reaches
 - A more elaborate version of this prototype is currently scheduled to become operational as the National Water Model







National Water Model Version 1.0

- WCOSS Implementation and guidance product availability in FY16 Q4
 - Office of Water Prediction/National Center for Atmospheric Research/National Centers for Environmental Modeling partnership
 - 30-day stability test/evaluation ends August 5th, implementation August 16th
- Foundation for sustained growth in nationally consistent operational hydrologic forecasting capability

• Goals for NWM V1.0

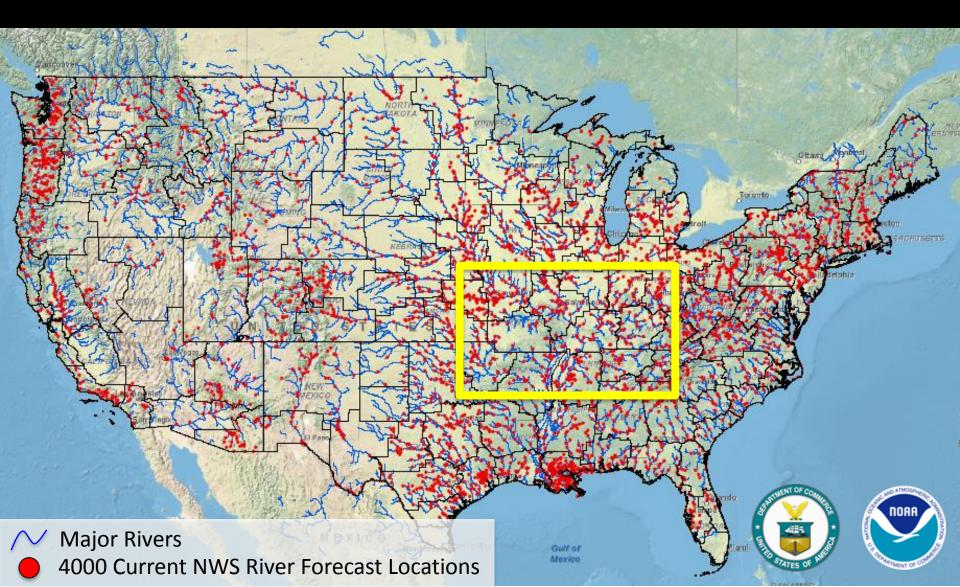
- Provide forecast streamflow guidance for underserved locations
- Produce spatially continuous national estimates of hydrologic states (soil moisture, snow pack, etc.)
- Implement a modeling architecture that permits rapid infusion of new data and science, and allows for geointelligence linkages

Transforming NOAA Water Prediction

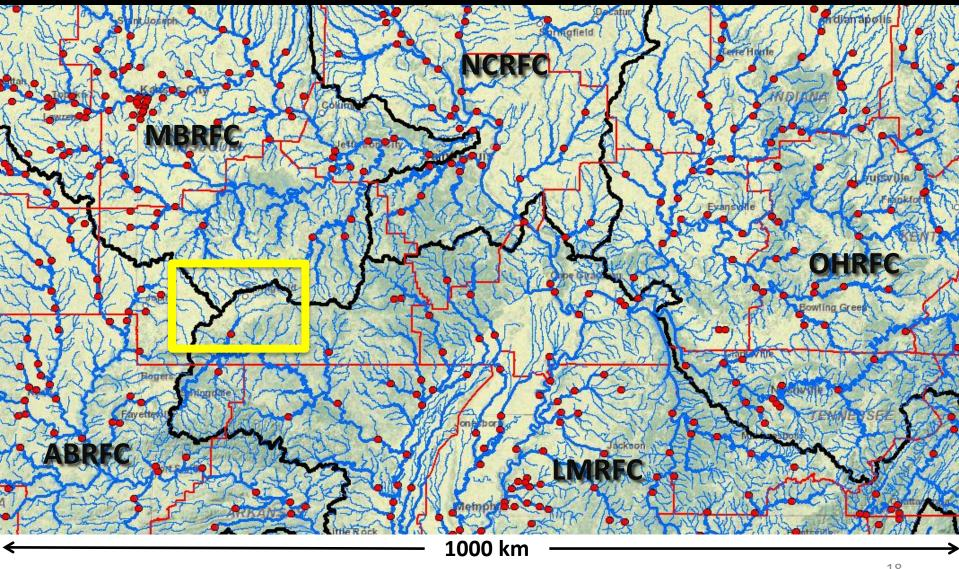
TODAY	THE FUTURE
Approximately 4000 forecast locations at points	Approximately 2,700,000 forecast stream reaches
Forecast river flow/stage, from summit to coastal zone	Forecast all hydrologic parameters which define the water budget, from summit-to-sea
Driven by large catchment "lumped" modeling	Driven by high resolution Earth System modeling
Forecaster " <i>in the loop</i> " – serial, basin to basin, modeling of flow through the river network	Forecaster "over the loop" – simultaneous modeling of the nation's entire river network (will no longer need to be "in the loop")
Average basin size greater than 420 square miles	Average basin size ~1 square mile
13 River Forecast Centers developing separate versions of the same regional model	NOAA, academia, and federal partners developing/evolving same national, community- based model
Impact-based forecasts at selected points	Predictions linked with detailed local infrastructure data to communicate street level impacts

For the hydrology community, the implementation of the NWM and the leap ahead capability it provides parallels the implementation of mesoscale atmospheric models in the 1970s (i.e., model resolution substantially greater than available observational network)

Major Rivers and NWS Hydrologic Forecast Locations (Today)



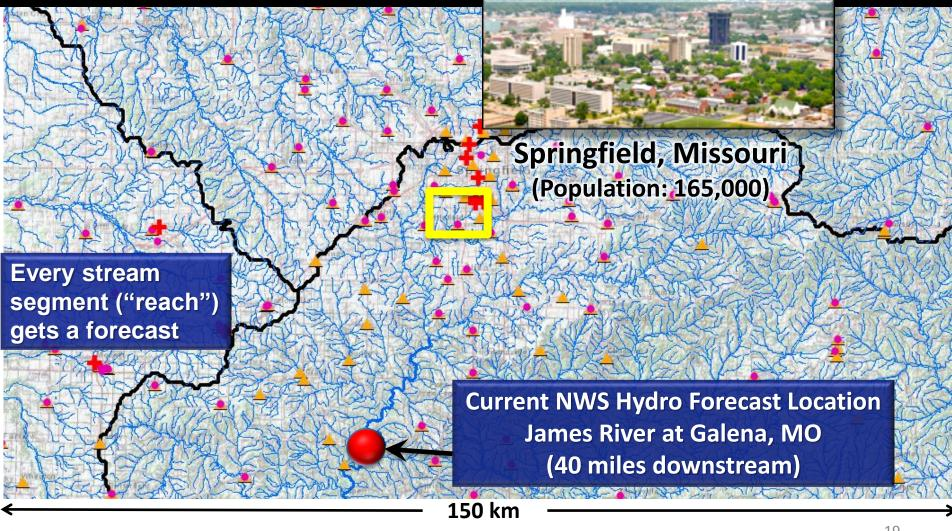
River Forecast Centers, Major Rivers, and NWS Hydrologic Forecast Locations (Today) Middle Mississippi River



Current NWS River Forecast Locations

Full Resolution National Hydrography Dataset NHD+ Forecasts for every stream reach (2.7 million across U.S.)

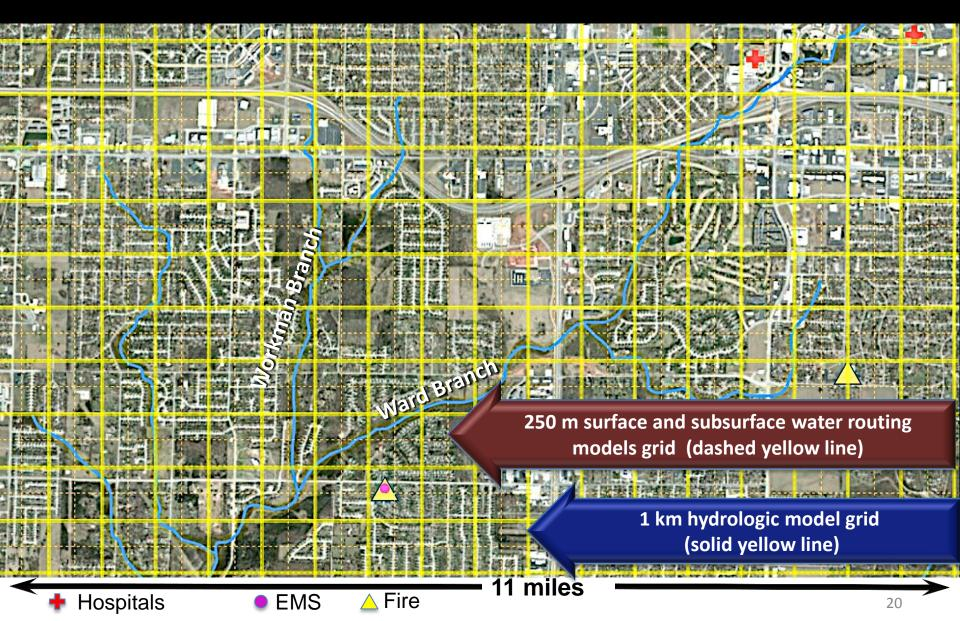
Water Prediction + National Infrastructure = Water Intelligence



🕈 Hospitals 🔍 EMS 🔺 Fire

Infrastructure Data from National Geospatial Intelligence Agency

Water Prediction + National Infrastructure Hospitals, EMS & Fire Stations



NWM V1.0 Model Guidance Output

Hydrologic Output

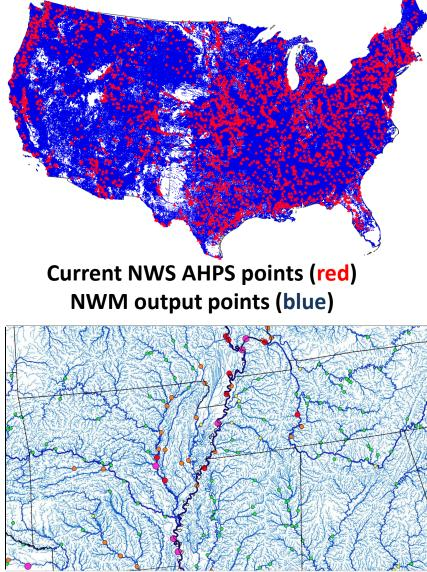
- River channel discharge and velocity at 2.7 million river reaches
- Ponded water depth and depth to saturation (250 m CONUS+ grid)

Land Surface Output

Soil moisture on 1km CONUS+ grid

Data Services

- Public-facing NWC website (animation, zoom, point and click hydrographs)
- Data feed to River Forecast Centers
- NOMADS data service (NOAA National Operational Model Archive & Distribution System)



Current NWS River Forecast Points (circles) Overlaid with NWM Stream Reaches

Welcome to the

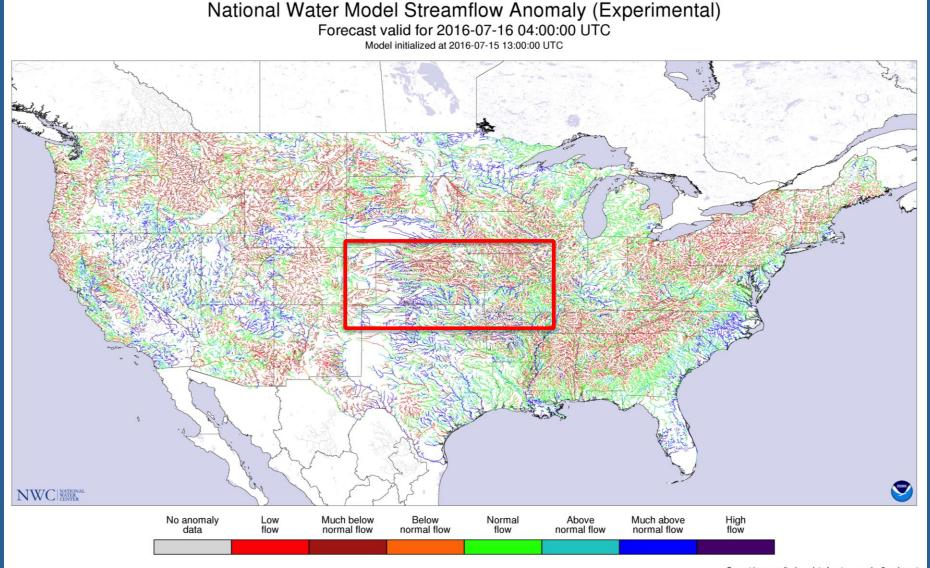
Office of Water Prediction



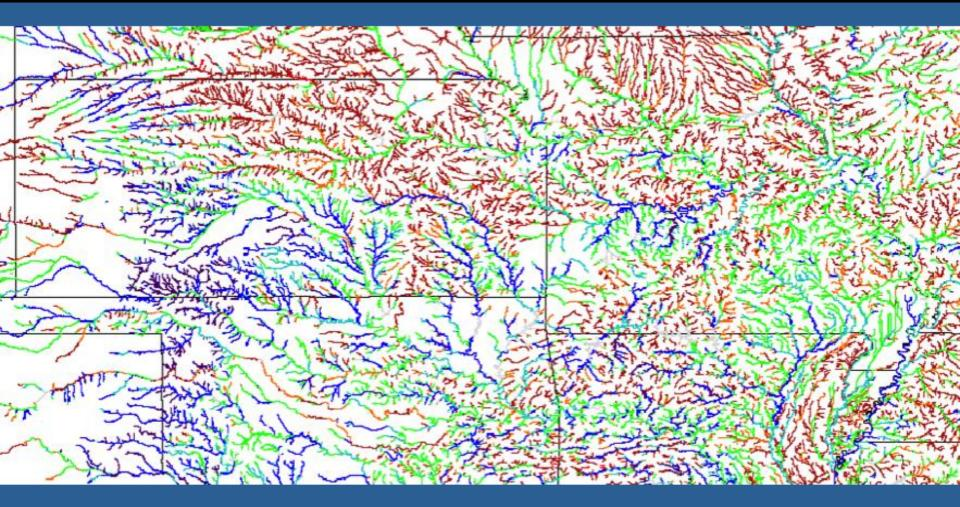
Scientific excellence and innovation driving water prediction to support decisions for a water-resilient nation.

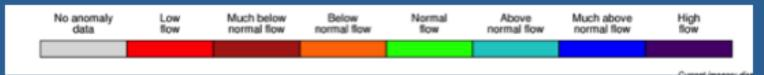
Experimental output from the National Water Model (NWM) is now available.

Read more on the NWIN View experimental imagery

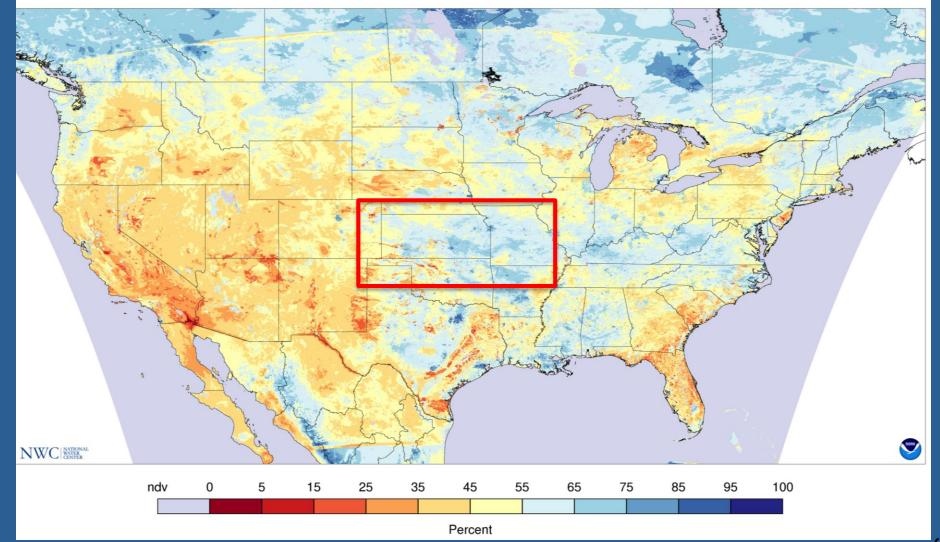


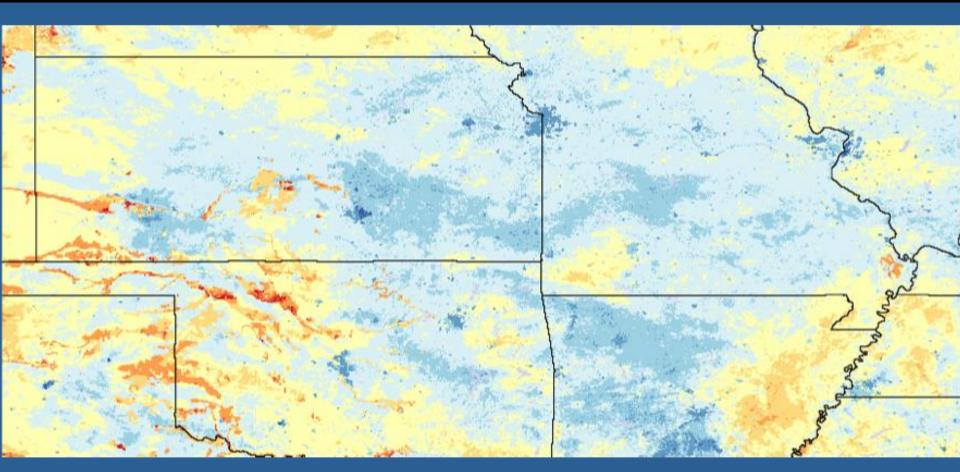
Current imagery displays data for stream order 3 and greater. mparison of NWM modeled streamflow to NHDplus EROM monthly

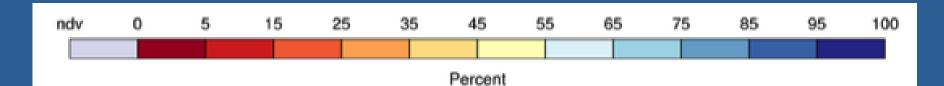




National Water Model Soil Moisture (Experimental) Forecast valid for 2016-07-16 04:00:00 UTC Model initialized at 2016-07-15 13:00:00 UTC

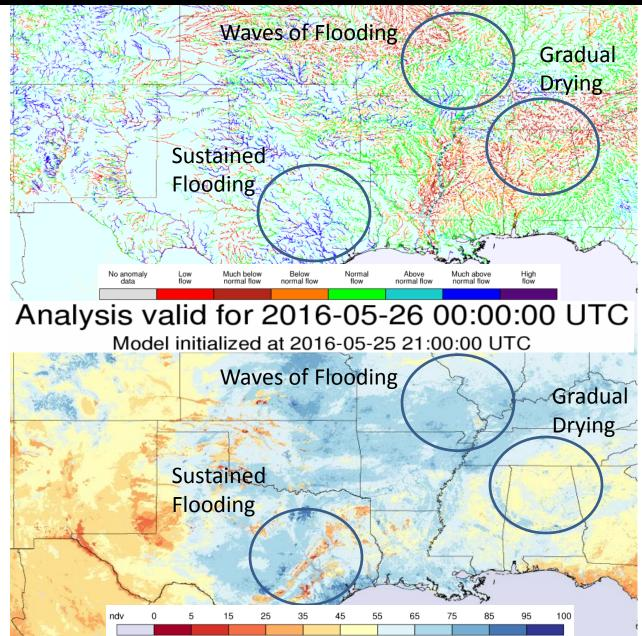




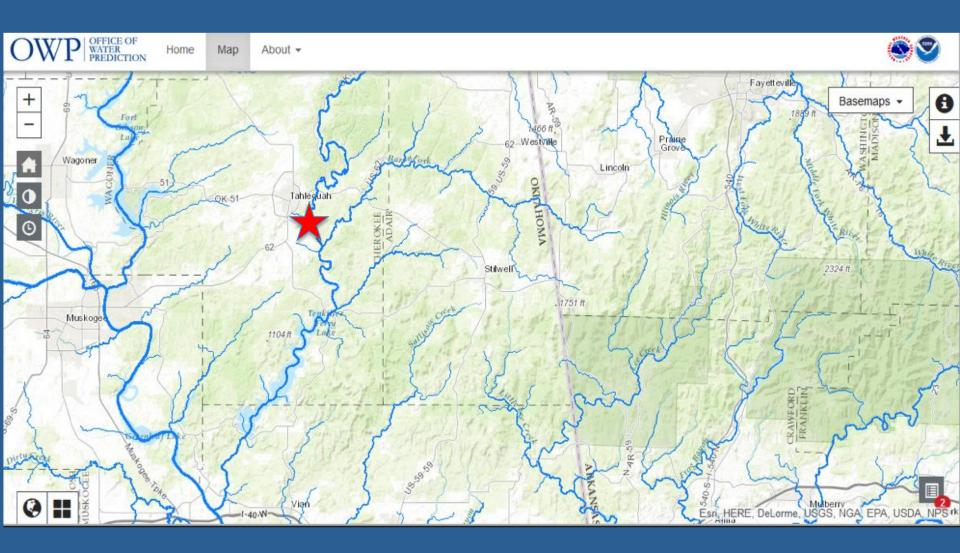


NWM V1.0 Experimental Output Visualization

- Web-hosted realtime images of streamflow, streamflow anomaly and soil moisture
- Will be replaced by dynamic webbased geoserver, allowing for dynamic fullresolution zooming



Value in joint examination of soil moisture saturation (bottom) and streamflow anomaly (top)

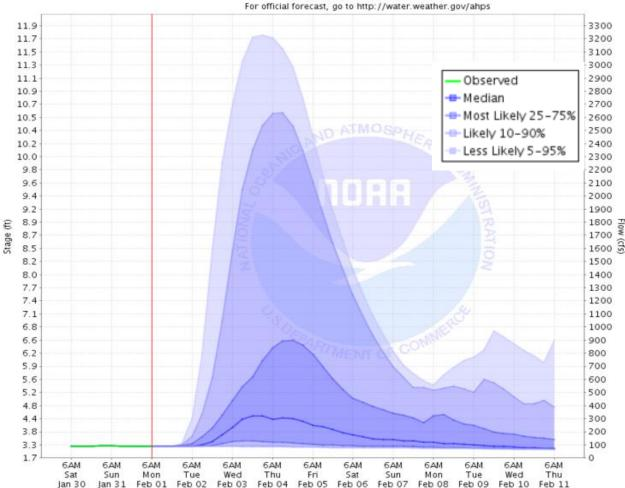




Enhancing Current Forecasting System Hydrologic Ensemble Forecast System (HEFS)

Probabilistic information to support risk-based decisions

- Incorporates both atmospheric and hydrologic uncertainties
- 130 locations have experimental product for short-range river forecasts
- Testing and evaluation ongoing; collecting feedback via web
- New river service locations will continue to expand



Short-term Probabilistic Guidance (Experimental) SEDK1 - LITTLE ARKANSAS RIVER AT SEDGWICK 2S Data as of 06:00 AM CST Feb 01

Summary

NOAA's Water Services are Evolving

- We are building a foundation for change but have a long way to go
- Stakeholder input will inform future development activities, and the delivery and evolution of new services
- Deliver comprehensive, integrated actionable water intelligence
- Implementing State-of-the-Art Technical Approach
 - Water prediction through state-of-the-science earth system modeling
 - Impact-based decision support services underpinned by geo-intelligence

Scale Change: Orders of Magnitude More Data

- Reach-based "Street Level" prediction
- High Performance Computing

New Organization, Cornerstone Facility and Philosophy

- Office of Water Prediction/National Water Center
- Collaborative, cross-NOAA, interagency, academic partnerships